This meeting will be teleconferenced in compliance with the Brown Act pursuant to Government Code Section 54953 as amended by Assembly Bill 361, during the COVID-19 Pandemic.

SacRT Board Meetings are being streamed live at http://iportal.sacrt.com/iapps/srtdbm/

Please check the Sacramento Metropolitan Cable Commission
Broadcast Calendar - https://sacmetrocable.saccounty.net for replay dates and times.

Submit written public comments relating to the attached Agenda no later than 2:00 p.m. on the day of the Board meeting to Boardcomments@sacrt.com

Please place the Item Number in the Subject Line of your correspondence. Comments are limited to 250 words or less.

Members of the public may also address the Board via Zoom to submit public comment. To join, please call 253-215-8782 and enter Webinar ID: 823 9403 2244 or join the meeting online by logging into https://us02web.zoom.us/j/82394032244

Please note you will not be able to join the live stream until the posted meeting start time. If you wish to make a comment on an item, press the "raise a hand" button. If you are joining the meeting by phone, press *9 to indicate a desire to make a comment. By participating in this meeting, you acknowledge that you are being recorded.



Sacramento Regional Transit District Agenda

BOARD MEETING 5:30 P.M., MONDAY, FEBRUARY 14, 2022 VIRTUAL MEETING

<u>ROLL CALL</u> — Directors Budge, Harris, Howell, Hume, Jennings, Kennedy, Nottoli, Schenirer, Serna, Valenzuela and Chair Miller

Alternates: Directors Kozlowski, Nguyen, Sander, Schaefer

1. PLEDGE OF ALLEGIANCE

2. CONSENT CALENDAR

- 2.1 Motion: Approval of the Action Summary of January 10, 2022
- 2.2 Resolution 22-02-0002: Authorize the Board of Directors to Teleconference from February 14, 2022 through March 15, 2022, in Compliance with the Brown Act Pursuant to Government Code Section 54953 as Amended by Assembly Bill 361, During the COVID-19 Pandemic (O. Sanchez-Ochoa/T. Smith)
- 2.3 Resolution22-02-0003: Delegating Authority to the General Manager/CEO to Authorize up to 10 Free Ride Days on Bus and Light Rail to Encourage Ridership (D. Selenis)
- 2.4 Resolution 22-02-0005: Approving the Contract for On-Call Testing, Repair and Preventative Maintenance of Wayside Generators with Collicutt Energy Services Inc. (E. Stanley)
- 2.5 Resolution 22-02-0008: Fifth Amendment to FY 2022 Capital Budget (B. Bernegger)
- 2.6 Resolution 22-02-0007: Ratifying the Approval of the Third Amendment to the Personal Services Contract with Denise Standridge (B. Bernegger)

3. INTRODUCTION OF SPECIAL GUESTS

4. <u>UNFINISHED BUSINESS</u>

4.1 Resolution 22-02-0009: Authorizing the General Manager/CEO to Pursue a Legislative Amendment to the SacRT Enabling Legislation Relative to the Board's Composition and Voting Structure (O. Sanchez-Ochoa / S. Valenton)

- 4.2 Resolution 22-02-0006: Delegating Authority to The General Manager/CEO to Negotiate and Execute a Lease with The City of Sacramento for Use by City of the Franklin Light Rail Station as a Safe Parking Site (C. Flores)
- 5. PUBLIC HEARING
- 6. PUBLIC ADDRESSES BOARD ON MATTERS NOT ON THE AGENDA*
- 7. NEW BUSINESS
 - 7.1 Resolution 22-02-0004: Repeal and Amend Resolution No. 09-02-0026, Recognizing Rosa Parks (D. Selenis)
 - 7.2 Information: Short Range Transit Plan SacRT on the Move (L. Ham)
- 8. **GENERAL MANAGER'S REPORT**
 - 8.1 General Manager's Report
 - a. Major Project Updates
 - b. San Joaquin JPA Meeting Summary January 28, 2022 (Hume)
 - c. SacRT Meeting Calendar
- 9. REPORTS, IDEAS AND QUESTIONS FROM DIRECTORS, AND COMMUNICATIONS
- 10. <u>CONTINUATION OF PUBLIC ADDRESSES BOARD ON MATTERS NOT ON THE AGENDA (If Necessary)</u>
- 11. ANNOUNCEMENT OF CLOSED SESSION ITEMS
- 12. RECESS TO CLOSED SESSION
- 13. CLOSED SESSION
- 14. RECONVENE IN OPEN SESSION
- 15. CLOSED SESSION REPORT
- 16. ADJOURN

*NOTICE TO THE PUBLIC

It is the policy of the Board of Directors of the Sacramento Regional Transit District to encourage participation in the meetings of the Board of Directors.

This agenda may be amended up to 72 hours prior to the meeting being held. An Agenda, in final form, is located by the front door of Regional Transit's building at 1400 29th Street, Sacramento, California, and is posted on the *Sac*RT website.

The Regional Transit Board of Directors Meeting is being videotaped. A replay of this meeting can be seen on Metrocable Channel 14 and will be webcast at www.sacmetrocable.tv on February 17 @ 9:00 a.m. and February 18 @ 2:00 p.m.

Any person(s) requiring accessible formats of the agenda should contact the Clerk of the Board at 279/234-8382 or TDD 916/557-4686 at least 72 business hours in advance of the Board Meeting.

Copies of staff reports or other written documentation relating to each item of business referred to on the agenda are on SacRT's website, on file with the Clerk to the Board of Directors of the Sacramento Regional Transit District. Any person who has any questions concerning any agenda item may call the Clerk to the Board of Sacramento Regional Transit District.



DATE: February 14, 2022

TO: Sacramento Regional Transit Board of Directors

FROM: Tabetha Smith, Clerk to the Board

SUBJ: APPROVAL OF THE ACTION SUMMARY OF JANUARY 10, 2022

RECOMMENDATION

Motion to Approve.

SACRAMENTO REGIONAL TRANSIT DISTRICT BOARD OF DIRECTORS BOARD MEETING January 10, 2022

ROLL CALL: Roll Call was taken at 5:33 p.m. via Zoom. PRESENT: Directors Budge, Harris, Howell, Hume, Jennings, Kennedy, Schenirer, Serna, Valenzuela, and Chair Miller. Director Nottoli joined the meeting at 5:37 p.m.

1. PLEDGE OF ALLEGIANCE

2. CONSENT CALENDAR

- 2.1 Motion: Approval of the Action Summary of December 13, 2021
- 2.2 Resolution 22-01-0001: Award Contract for Construction Management Services for Rail Modernization 15-Minute Service to Folsom to 4LEAF, Inc. (L. Ham)

Director Harris commented that he worked with 4LEAF on the McKinley water vault project, and he was very pleased with their performance.

Director Howell asked what the estimated construction cost on the project is.

Director Budge wanted to know the start date for construction.

Laura Ham responded that the second sidetrack is estimated at \$35.2 million, the low floor station conversion is estimated at \$73.9 million, and the projected start date is March.

Public Comment was taken by phone from Jeff Tardaguila.

Jeff Tardaguila wanted to know what the third element of the project is.

Ms. Ham answered that the third element is the purchase of replacement LRVs and it is estimated to cost \$19 million.

Director Harris moved; Director Budge seconded approval of the Consent Calendar as written. Motion was carried by roll call vote. Ayes: Directors Budge, Harris, Howell, Hume, Jennings, Kennedy, Nottoli, Schenirer, Serna, Valenzuela, and Chair Miller. Noes: None; Abstain: None; Absent: None.

- 3. INTRODUCTION OF SPECIAL GUESTS
- 4. UNFINISHED BUSINESS
- 5. PUBLIC HEARING

6. PUBLIC ADDRESSES BOARD ON MATTERS NOT ON THE AGENDA

The Clerk read into the record two written public comments and one response from staff.

Betty Matsui, President Soroptimist International of Elk Grove and Linda Lucena, Stop Trafficking Coordinator Sierra Nevada Region made reference that January is National Human Trafficking Awareness month, congratulated SacRT and the Training Department for continuing best practices and thanked Devra Selenis and her staff for coordinating the placement of posters and interior car cards on all buses and for January Next Stop NEWS. They thanked Director Hume for the assistance of EGPD Sgt. Jason Jimenez and the Elk Grove AutoMall for placing the sign on the HWY99 AutoMall electronic billboard for the month of January and thanked SacRT for providing the region with an award-winning transit system.

Staff Lisa Hinz responded that SacRT has a long history working with local and regional law enforcement to assist in identifying, reporting, and combating human trafficking. SacRT understands that the safety and security of ridership is a major concern and SacRT is proud to continue to educate employees to report human trafficking cases. SacRT remains vigilant in the pursuit of justice for victims of human trafficking through education and enforcement.

Barbara Stanton expressed concern of canceled trips on specific bus routes due to staffing issues and reminded staff and the Board that not everyone has a computer or smartphone to get announcements. She requested that SacRT continue to announce when problems arise.

Public Comment was taken by phone from Jeff Tardaguila, Michael Harris, and Barbara Stanton.

Jeff Tardaguila mentioned that the electronic bulletin boards seem to be extremely inactive in most locations. He then encouraged that for the two weekends in February, with regards to the bus bridge on the Blue Line, having sandwich boards to make pick up and drop off locations clear. Mr. Tardaguila expressed concern with regards to the reports of buses that have many students on them and recommended having a transit administrator or advisor observe the situation.

Michael Harris referenced the 22nd anniversary of Rosa Parks Day on February 4th. He thanked SacRT for the bus display and for acknowledging the Patron Saint of the Women's Political Council of Montgomery.

Barbara Stanton thanked Devra Selenis for responding to her written comment and requested a meeting to answer additional questions she has. Ms. Stanton announced that the Top Banana Award is coming up again, that the particulars are on the RiderShip for the Masses website, and she encouraged nominations to be submitted by the middle of February.

7. NEW BUSINESS

7.1 Motion: Extending the Term of the Current Chair (Steve Miller) and Vice Chair (Patrick Kennedy) for One More Year as Chair and Vice Chair for the Sacramento Regional Transit Board of Directors for 2022 (T. Smith/S. Valenton)

ACTION: APPROVED - Director Schenirer moved; Director Harris seconded approval to Extend the Term of the Current Chair (Steve Miller) and Vice Chair (Patrick Kennedy) for One More Year as Chair and Vice Chair for the Sacramento Regional Transit Board of Directors for 2022. Motion was carried by roll call vote. Ayes: Directors Budge, Harris, Howell, Hume, Jennings, Kennedy, Nottoli, Schenirer, Serna, Valenzuela, and Chair Miller. Noes: None; Abstain: None; Absent: None.

- 7.2 SacRT Board and Commission Appointments (T. Smith/S. Valenton)
 - A. Motion: Appointing One Board Member and One Alternate Board Member to the Capitol Corridor Joint Powers Authority; and

Action 7.2 A: The Board decided to go with Staff recommendation to have Director Harris become a member and Director Howell be appointed as an alternate of the CCJPA.

Director Kennedy moved; Director Howell seconded approval of Item 7.2 A. Motion was carried by roll call vote. Ayes: Directors Budge, Harris, Howell, Hume, Jennings, Kennedy, Nottoli, Schenirer, Serna, Valenzuela, and Chair Miller. Noes: None; Abstain: None; Absent: None.

- B. Chair Appointment: Appointing One Board or Management Staff Member to Retirement Board; and
 - 1. ATU, IBEW, OE3, MCEG and AFSCME

Action 7.2 B: Chair Miller reappointed Director Kennedy to another term on the Retirement Boards (new term expiring on 12/2025) and appointed Shelly Valenton as Alternate Member to the SacRT Retirement Board for ATU, IBEW, OE3, MCEG and AFSCME.

C. Chair Appointment: Form an Ad Hoc Committee to Discuss Voting Structure and Board Composition

Director Howell and Director Budge volunteered to serve on the committee.

Chair Miller asked what the makeup of the committee in 2005 was.

Olga Sanchez-Ochoa stated that the makeup of the committee in 2005 consisted of one County member, one City of Sacramento member and then one member from each of the

other jurisdictions.

Director Valenzuela volunteered to serve on the committee.

Director Serna nominated Director Nottoli to serve on the committee.

Director Nottoli agreed to serve on the committee.

Action 7.2 C: Chair Miller appointed himself, Directors Budge, Howell, Hume, Nottoli and Valenzuela to the Ad Hoc Board Composition and Voting Structure Subcommittee.

8. GENERAL MANAGER'S REPORT

- 8.1 General Manager's Report
 - a. Major Project Updates
 - b. SacRT Safe Parking Update
 - c. SacRT GO Update
 - d. Semi-Annual Report: EEO Officer
 - e. Semi-Annual Report: General Counsel
 - f. Semi-Annual Report: Internal Auditor
 - g. SacRT Meeting Calendar

Mr. Li welcomed everyone to the first Board meeting of 2022 and wished everyone a Happy New Year. He began his remarks stating he would provide a few updates and then there would be a Roseville Road and Franklin Station Safe Parking Update followed by a comprehensive update on SacRT GO Paratransit Services.

Mr. Li mentioned the region is experiencing a surge in COVID 19 cases and the Sacramento County Public Health Department is encouraging all meetings to be conducted remotely. The national workforce shortage is having a tremendous impact on the transit industry with many transit agencies having to reduce service levels by 10 to 30%. SacRT recognizes the impact that cancellations have on customers and is actively working to maintain all services, every day, with available resources. SacRT continues to aggressively recruit for additional staff. SacRT hosted two successful hiring events in December and received over 280 applications. To date, there are about 70 applicants who are either in the process of being hired or are going through the screening and interview process.

Mr. Li then shared information on two upcoming events. SacRT's historical 1958 Blue Bus will be participating in the Martin Luther King celebration vehicle caravan on Monday, January 17th hosted by the NAACP. The route is the same as last year and a safe way to continue to honor the legacy of the great Doctor King. Later this month, SacRT, in partnership with Asian Resources Inc. and the Vietnamese American Community of Sacramento will host the 2022 Sacramento Tet Festival in the parking lot of the Florin Light Rail Station. About 10,000 people are expected to attend this free community festival promoting the Vietnamese culture. SacRT is proud to provide free rides that will drop off attendees at the event doorstep.

Mr. Li then provided an update on improvements to the Watt/I-80 Light Rail and bus transfer station. The installation of the new west side elevator is scheduled for this week followed by the station inspection. The new east side elevator was installed a couple months ago. SacRT's Information Technology Department will be installing the camera in the west elevator and the Facilities Department will be making additional improvements. Special shuttle buses will be available during construction. Contractors will need to close the station elevator and the stairs to complete these changes. SacRT anticipates an early completion date of February 28th. An update will be provided at the next Board meeting on February 14th.

Mr. Li then referenced the detailed reports included in the Board packet from three compliance-oriented areas :General Counsel, Internal Auditor and the Equal Employment Officer. He acknowledged the outstanding work of Olga Sanchez-Ochoa and her strong legal team, Coye Carter and Greg Walters and announced they are in attendance if there were any specific questions for them. Mr. Li recognized their diligence and efficiency in showing SacRT's compliance with laws and regulations and stated they have been a critical and integral part of this highly performing organization as the best transit system in North America in 2021.

Chris Flores updated the Board on the Roseville Road Light Rail Station. The Roseville Road property is owned by Caltrans and SacRT operates the site via an encroachment permit. The Board has delegated authority to SacRT General Manager to negotiate a three-party lease agreement that will allow for safe parking operations. Just before the new year, Caltrans sent back a second draft of the lease agreement between the City, SacRT and Caltrans. Currently the City and SacRT are reviewing the document and submitting comments with the hopes of scheduling a meeting to finalize it later this month. Caltrans requires the City to perform an environmental site assessment before a shelter can begin operations which could take a few months to complete. When the lease agreement is finalized, Caltrans will seek Federal Highway Administration approval and SacRT will seek Federal Transit Administration approval. Mr. Flores added that at the end of December, SacRT met with Mayor Steinberg and Council Members Loloee and Schenirer to update the City on the timeline for implementation of the Roseville Road safe parking program understanding that complexities may delay the launch of Roseville Road. The Mayor requested two things: that the SacRT Board provide approvals to move forward with the second pilot at the Franklin Light Rail Station and the Board explore additional spaces for the program at Roseville Road. The Board had previously expressed the desire to launch one program at a time but with delays impacting Roseville Site, staff would appreciate the Board feedback on the Mayor's request before the update is concluded.

Lisa Hinz then provided information regarding the encampments and the surrounding area at the Roseville Road Safe Parking site. In late December, Caltrans was able to assess the site and the damage to the bridge from the fire. The fire did not cause significant damage, but it underscores a potential risk to SacRT operations. A similar encampment currently resides under the Grand Avenue Light Rail Bridge with SacRT's track on top. If a similar accident occurred, SacRT light rail operations would have to be halted. SacRT intends to work with Caltrans and the City to find a solution that will not jeopardize SacRT railroad tracks.

Director Schenirer stated that the two encampments Ms. Hinz referred to have no supervision, no fencing, and no connection to services. Bringing people into a much safer zone with

supervision and services should make the area safer and cleaner. Director Schenirer would like to move this item and recommended moving ahead at a deliberate speed with Franklin to get some data to report back to the Board given that the time frame for Roseville Road could take up to a year to get all the approvals needed. The Board can then use what they learn from Franklin at Roseville Road.

Director Kennedy supports Director Schenirer and then added that Franklin is in his district and initially he was not supportive of the idea but two years later, the problem continues to exacerbate. Director Kennedy stated that the relationship between the City and County and the coordination on homeless issues has never been better and continues to strengthen.

Director Harris mentioned he has long been a supporter of organized safe encampments and that he was successful in securing a lot of sanitation trailers for these sites and would like to move forward with the project as soon as possible. Director Harris agrees with Director Schenirer that the difficulties with Roseville Road are going to take some time and is supportive of the idea of operating at Franklin sooner.

Director Howell appreciates the comments from Directors Harris and Schenirer. She recalled a conversation from two years ago when there seemed to be a big division between some of the members of the Sacramento City Council and questioned if they are on the same page now.

Director Schenirer believes they are on the same page.

Director Howell offered her support.

Director Schenirer requested as many parking spaces as possible.

Chair Miller thanked Mr. Walters, Ms. Sanchez-Ochoa and Mr. Carter for their excellent annual reports.

Laura Ham provided an update on SacRT GO Paratransit Services and mentioned the presentation will focus on the fiscal health of the program and moving forward, SacRT GO performance will be reported on with other key performance indicators in the SacRT budget process. Ms. Ham gave a brief review of the background relevant to the transition to an inhouse operation. SacRT made the transition to an inhouse operation in June of 2020. Some of the benefits were better pay and benefits for SacRT GO employees. An additional benefit was a Consolidated Transportation Service Agency (CTSA) designation for SacRT that has provided not only increased revenue but the ability to continue to coordinate ADA service and non-ADA expanded demand response service. SacRT also offered the eventual transition of a region-wide service for Elk Grove services and coordination with SacRT's other service lines.

Brent Bernegger continued the SacRT Go update with regards to financial performance. Total revenues came up to \$18.8 million. Direct costs were \$12.3 million and indirect costs were \$3.8 million arriving at initial surplus of \$2.5 million. After adding the eligibility cost of \$800,000 the net SacRT financial operating surplus came in around \$1.8 million. For comparison purposes financial information was gathered for Fiscal Year 2020.

This service in Fiscal Year 2020 was provided by contractor Paratransit Inc. Their information is combined so it required going to multiple sources which were listed in the presentation. The total operating revenues were \$18.1 million which consisted of fares, Measure A revenues, LTF operating revenues from the extended contract and PI's request for about \$3 million of Cares funds that SacRT agreed to release to PI in exchange for not having to pay the remaining four months of contractual payments during fiscal year 2020. The total operating costs were about \$19 million. The results showed a deficit of about \$1 million which does not include SacRT's cost of about \$800,000 for eligibility and administrative support. If those costs were included, it would make that cost about \$19.9 million. Mr. Bernegger then showed a cost per trip comparison for the month of June for both 2020 and 2021. Mr. Bernegger picked a comparable month and SacRT's cost per trip in 2021 was \$97.46 and PI's cost per trip in 2020 was \$122.52.

SacRT has added employee improvements implementing in 2020 step increases ranging from \$.50 to \$5.49 per hour depending on seniority. During October of 2021 SacRT removed the two lowest step wages which resulted in an increase in wages of about 13.5%. In addition, out-of-pocket medical costs were lowered, and 401k contributions were made effective immediately as opposed to waiting. Operators were also eligible for a \$2,000 hiring incentive, reimbursement of DMV fees and opportunities for promotions.

Director Kennedy commented that \$98 per trip is high.

Mr. Bernegger stated direct costs per trip should be as low as possible and indirect costs then need to be considered. The best thing that SacRT can do is raise the number of people that are taking paratransit rides and collect more fare revenue. Right now, there are rising costs that include gas, CNG prices and the labor shortage is causing labor costs to go up.

Director Kennedy recommended forming a subcommittee to come up with ways to provide services in a safe and reliable manner that is not \$98 per trip.

Mr. Bernegger added that SacRT has been working on finding ways to bring other service providers that can do some of the services which should help with some of the costs.

Director Kennedy thanked Mr. Bernegger and mentioned that is the direction he was going in.

Chair Miller questioned if SacRT does ride sharing or carpooling.

Mr. Bernegger added that ride sharing could be another way to help costs.

Director Howell asked if part of the ride sharing is COVID related.

Mr. Bernegger shared that when COVID hit, ridership dropped, and costs started going up. In 2020 trips were about 10,400 and now trips are about 17,000.

Director Howell recognized that the number of trips almost doubled. She then noted that it should be kept in mind that most of the folks that are using the paratransit service are handicapped and considered to be high risk. She stated it is a good thing if SacRT can provide the service for significantly less than Paratransit Inc. was costing. Director Howell then

requested comparative data from other agencies in California that are operating similar services to see how SacRT's cost per ride compares.

Mr. Bernegger responded that he could pull that data and complimented Director Howell for the great question.

Director Howell agreed with Director Kennedy that \$98 per ride seems high but if by comparison, it is on the low end of the average compared to other agencies, she would be a little bit more accepting of it.

Director Hume stated that providing mobility to those who rely on it as their only lifeline is the most noble endeavor that can be undertaken and that this demographic of rider expects single purpose, door-to-door service which is exceedingly expensive with far from any chance at cost recovery.

Ms. Ham referenced slide seven which shows a significant increase in the operating cost with the COVID pandemic. Paratransit Inc. experienced these impacts as did SacRT. Cost increases were most dramatic in April and SacRT continues to experience those impacts. Ms. Ham explained there are basic operating costs that remain constant and do not change based on the level of service. The cost will remain high while continuing to experience impacts, but it is anticipated to come down.

Ms. Ham explained that since the transition, SacRT has remained committed to customer communication through virtual open houses and many other methods. SacRT has also made other improvements to service delivery such as eliminating the mandatory 90-minute wait between trips, implementing a mobile app for ride sharing, and one-seat rides for residents of Elk Grove. Ms. Ham acknowledged that SacRT has had some challenges in recent months however, as reported in May, SacRT completed a customer satisfaction survey with high satisfaction ratings in all categories with 9 out of 10 categories receiving a 94 or better satisfaction rating. One area received an 85 satisfaction rating which was vehicles arriving on time. This is the area that has been most impacted by recent pandemic related staffing shortages. COVID-19 cases reaching record highs and the national workforce shortage is having a tremendous impact on SacRT GO operations and staffing overall. SacRT is delivering scheduled trips but acknowledges that passengers are waiting longer and recognizes the impact this has on customers. In addition to aggressively recruiting for additional staff, SacRT has also recently issued a notice of intent to award to a vendor for supplemental services. ATU is also collaborating with SacRT on creative solutions such as expanding use of operators across service lines which is another benefit of having the service in-house. Ridership trends over the past two and a half years show SacRT provided close to 35,000 trips a month pre-pandemic with SacRT's contracted provider and then there was a sharp drop in March of 2020 before the transition to in-house operation. SacRT is seeing a gradual return of ridership. At the end of 2021 SacRT was at 63% of post pre-pandemic ridership. Ms. Ham then noted there has been a sharp drop in ridership over the last few days.

Director Kennedy agreed with Director Hume that paratransit service in invaluable and something a public entity should be providing but questioned if he thought \$98 per ride seemed reasonable.

Director Hume responded that it is far from reasonable and that it used to hover in the \$50 to \$60 range per ride and the dramatic increase is partly due to COVID inefficiencies.

Director Kennedy gave direction to staff to find ways to provide this necessary service while bringing the cost down.

Chair Miller thanked Ms. Ham and Mr. Bernegger for the report.

- 9. REPORTS, IDEAS AND QUESTIONS FROM DIRECTORS, AND COMMUNICATIONS
- 10. <u>CONTINUATION OF PUBLIC ADDRESSES BOARD ON MATTERS NOT ON THE AGENDA (If Necessary)</u>
- 11. ANNOUNCEMENT OF CLOSED SESSION ITEMS
- 12. RECESS TO CLOSED SESSION
- 13. CLOSED SESSION
- 14. RECONVENE IN OPEN SESSION
- 15. CLOSED SESSION REPORT
- 16. ADJOURN

As there was no further business to be conducted, the meeting was adjourned at 6:44 p.m.

	STEVE MILLER, Chair
ATTEST:	
HENRY LI, Secretary	
By: Tabetha Smith, Assistant Secretary	



DATE: February 14, 2022

TO: Sacramento Regional Transit Board of Directors

FROM: Olga Sanchez-Ochoa, General Counsel/ Tabetha Smith, Clerk to

the Board

SUBJ: AUTHORIZE THE BOARD OF DIRECTORS TO TELE-

CONFERENCE FROM FEBRUARY 14, 2022 THROUGH MARCH 15, 2022, IN COMPLIANCE WITH THE BROWN ACT PURSUANT TO GOVERNMENT CODE SECTION 54953 AS AMENDED BY ASSEMBLY BILL 361, DURING THE COVID-19 PANDEMIC

RECOMMENDATION

Adopt the Attached Resolution.

RESULT OF RECOMMENDED ACTION

Adoption of the Resolution will authorize implementation of AB 361 for Board meetings conducted between February 14, 2022 and March 15, 2022. Meetings conducted during this 30-day period will be conducted via teleconference due to the Covid-19 pandemic.

FISCAL IMPACT

There is no fiscal impact.

DISCUSSION

Governor Newsom signed an executive order on September 17, 2021 waiving the application of Assembly Bill 361 ("AB 361") until October 1, 2021, when the provisions of a prior executive order that established certain requirements for public agencies to meet remotely during the COVID-19 emergency would expire. AB 361 amended the Ralph M. Brown Act to authorize modified procedures for remote (teleconference) meetings held during a state of emergency and when state or local officials impose or recommend measures to promote social distancing. See Cal. Gov. Code § 54953(e). These new rules supersede and replace similar rules in the Governor's Executive Order No. N-29-20, which the SacRT Board has been adhering to since its adoption at the onset of the COVID-19 pandemic. To avail itself of these modified procedures, the Brown Act requires the Board find, by a majority vote, that it has reconsidered the circumstances of the state of emergency, and (i) the state of emergency continues to directly impact the ability of the members to meet safely in person and/or (ii) state or local officials continue to impose or recommend measures to promote social distancing. The findings must be made no later

than 30 days after using the modified procedures, and every 30 days thereafter. Unlike many of SacRT's member agencies, SacRT's auditorium is significantly small, making it difficult to safely space out members of the Board, staff and the public to meet in person. Because the peril of transmission has not significantly declined, the safest course of action is to continue meeting virtually for the next 30 days. Therefore, staff recommends that the Board adopt the attached Resolution authorizing the Board to meet virtually as allowed under AB 361, beginning and including February 14, 2022 through March 15, 2022.

An additional requirement of AB 361 is that members of the public be allowed to participate in real time during the virtually held Board meeting. Thus, members of the public can virtually participate in the Board meetings in real time.

RESOLUTION NO. 22-02-0002

Adopted by the Board of Directors of the Sacramento Regional Transit District on this date:

February 14, 2022

AUTHORIZE THE BOARD OF DIRECTORS TO TELE-CONFERENCE FROM FEBRUARY 14, 2022 THROUGH MARCH 15, 2022, IN COMPLIANCE WITH THE BROWN ACT PURSUANT TO GOVERNMENT CODE SECTION 54953 AS AMENDED BY ASSEMBLY BILL 361, DURING THE COVID-19 PANDEMIC

THAT, on March 4, 2020, Governor Gavin Newsom issued a Proclamation of State of Emergency in response to the novel coronavirus (a disease now known as COVID-19); and

THAT, on November 10, 2021, Governor Gavin Newsom signed Executive Order N-21-21 extending the declaration of a State of Emergency in response to the novel coronavirus to March 31, 2022; and

NOW, THEREFORE, BE IT HEREBY RESOLVED BY THE BOARD OF DIRECTORS OF THE SACRAMENTO REGIONAL TRANSIT DISTRICT AS FOLLOWS:

WHEREAS, the Sacramento County Health Officer declared a local health emergency related to the COVID-19 on March 6, 2020. The County Administrator, acting in his capacity as the Director of Emergency Services, proclaimed the existence of a local emergency related to COVID-19 on March 6, 2020; and

WHEREAS, on March 17, 2020, Governor Newsom issued Executive Order N-29-20, which suspended and modified the teleconferencing requirements under the Brown Act (California Government Code section 54950 et seq.) so that local legislative bodies can hold public meetings via teleconference (with audio or video communications, without a physical meeting location), as long as the meeting agenda identifies the teleconferencing procedures to be used; and

WHEREAS, on June 4, 2021, the Governor clarified that the "reopening" of California on June 15, 2021, did not include any change to the proclaimed state of emergency or the powers exercised thereunder; and

WHEREAS, on June 11, 2021, the Governor issued Executive Order N-08-21, which extended the provision of N-29-20 concerning the conduct of public meetings through September 30, 2021, and the Governor subsequently signed legislation revising Brown Act requirements for teleconferenced public meetings (Assembly Bill 361, referred to hereinafter as "AB 361"); and

WHEREAS, as of the date of this Resolution, neither the Governor nor the Legislature have exercised their respective powers pursuant to California Government Code section 8629 to lift the state of emergency either by proclamation or by concurrent Resolution in the state Legislature; and

WHEREAS, as of the date of this Resolution, neither the County Health Officer nor the County Administrator have exercised their powers to lift the local health emergency and local state of emergency declared and proclaimed on March 6, 2020; and

WHEREAS, the County Health Officer has confirmed that continued local rates of transmission of the virus and variants causing COVID-19 are such that meeting in person would present imminent risks to the health or safety of attendees of public meetings; and

NOW, THEREFORE, BE IT RESOLVED AND FOUND as follows: 1. The Board of Directors hereby finds that the facts set forth in the above recitals are true and correct, and establish the factual basis for the adoption of this Resolution; 2. There is an ongoing proclaimed state of emergency relating to the novel coronavirus causing the disease known as COVID-19 and as a result of that emergency, meeting in person would present imminent risks to the health or safety of attendees of in-person meetings of this legislative body within the meaning of California Government Code section 54953(e)(1). 3. Under the present circumstances, including the risks mentioned in the preceding paragraph, the Board of Directors determines that authorizing teleconferenced public meetings consistent with Assembly Bill 361 is necessary and appropriate beginning and including February 14, 2022, and continuing through March 15, 2022. 4. Staff are directed to take all actions necessary to implement this Resolution in accordance with the foregoing provisions and the requirements of Government Code section 54953, as amended by Assembly Bill 361, including but not limited to returning for ratification of this Resolution every 30 days after teleconferencing for the first time pursuant to Assembly Bill 361 for so long as either of the following circumstances exists: (a) the state of emergency continues to directly impact the ability of this legislative body to meet in person; and/or (b) state or local officials, including but not limited to the County Health Officer, continue to impose or recommend measures to promote social distancing.

	STEVE MILLER, Chair
ATTEST:	
HENRY LI, Secretary	
Ву:	
Tahetha Smith Assistant Secret	arv



DATE: February 14, 2022

TO: Sacramento Regional Transit Board of Directors

FROM: Devra Selenis, VP, Communications and Partnerships

SUBJ: DELEGATING AUTHORITY TO THE GENERAL MANAGER/CEO

TO AUTHORIZE UP TO 10 FREE RIDE DAYS ON BUS AND

LIGHT RAIL TO ENCOURAGE RIDERSHIP

RECOMMENDATION

Adopt the Attached Resolution.

RESULT OF RECOMMENDED ACTION

Approving this action will grant the General Manager/CEO authority to approve up to 10 system-wide "Free Ride" days during Calendar Year 2022, which will build awareness and encourage ridership of SacRT's fixed-route, paratransit and microtransit mobility services in the Sacramento region.

FISCAL IMPACT

Staff analysis of the fiscal impact for 10 Free Ride days is estimated to cost approximately \$161,834. The breakdown is shown below:

Days of the Week	Daily Fare Revenue Impact	Maximum Number of Days	Total	
SacRT Fixed-Route Bus/ Light				
Rail/SmaRT Ride	#40.000	2	# 400,000	
Weekday (Mon-Fri)	\$18,000	6	\$108,000	
Saturday	\$10,000	2	\$ 20,000	
Sunday	\$10,000	2	\$ 20,000	
SacRT GO Paratransit Service				
Weekday (Mon-Fri)	\$ 1,778	6	\$ 10,668	
Saturday	\$ 790	2	\$ 1,580	
Sunday	\$ 793	2	\$ 1,586	
TOTAL:		10	\$161,834	

Calendar year 2022 covers two fiscal years. The estimated reduction in fare revenue for the current fiscal year will be absorbed in FY 2022 Operating Budget as fare revenue is trending above budget for the first six months of the fiscal year. A provision will be included in the FY 2023 Operating Budget for the remaining free ride days that fall into that period. The actual impact on each fiscal year will depend upon how the free ride days are distributed.

DISCUSSION

In an effort to generate public awareness and ridership for SacRT, staff is once again requesting that the Board authorize the General Manager/CEO to declare up to 10 Free Ride days in Calendar Year 2022 that will include a mix of weekdays and weekend days. The Free Ride days will be selected in advance and tied with a major occurrence, such as a holiday, rider appreciation, action that benefits the Sacramento region (e.g., Clean Air Day or Election Day), allowing time for promotional opportunity and leveraging partnerships to generate the most impact. The Free Ride days will be valid system-wide on all SacRT fixed-route buses (including Elk Grove Transit and Folsom Stage Line services), complementary paratransit service, SmaRT Ride microtransit and light rail.

RESOLUTION NO. 22-02-0003

Adopted by the Board of Directors of the Sacramento Regional Transit District on this date:

February 14, 2022

DELEGATING AUTHORITY TO THE GENERAL MANAGER/CEO TO AUTHORIZE UP TO 10 FREE RIDE DAYS ON BUS AND LIGHT RAIL TO ENCOURAGE RIDERSHIP

NOW, THEREFORE, BE IT HEREBY RESOLVED BY THE BOARD OF DIRECTORS OF THE SACRAMENTO REGIONAL TRANSIT DISTRICT AS FOLLOWS:

THAT, to encourage ridership, the General Manager/CEO is hereby authorized to approve up to 10 free ride days in Calendar Year 2022 on SacRT's entire bus system, SacRT GO paratransit service, SmaRT Ride service and light rail service.

- -	STEVE MILLER, Chair
ATTEST:	
HENRY LI, Secretary	
By:Tabetha Smith, Assistant Secret	ary



DATE: February 14, 2022

TO: Sacramento Regional Transit Board of Directors

FROM: Edna Stanley, VP Light Rail Operations

SUBJ: APPROVING THE CONTRACT FOR ON-CALL TESTING.

REPAIR, AND PREVENTATIVE MAINTENANCE OF WAYSIDE GENERATORS WITH COLLICUTT ENERGY SERVICES INC.

RECOMMENDATION

Adopt the Attached Resolution.

RESULT OF RECOMMENDED ACTION

Approving award of a Contract for On-Call Testing, Repair, and Preventative Maintenance of Wayside Generators to Collicutt Energy Services Inc. will allow for services to be provided to maintain the reliable operability of the light rail system.

FISCAL IMPACT

The price bid for a 5-year contract is \$175,648.30 based upon regular testing and preventative maintenance services and estimated quantities of repair services. This contract is funded with the Light Rail Operating (Maintenance) budget. The current year estimate is included in the FY 2022 Operating Budget.

DISCUSSION

The light rail system has five frequency conversion substations. Each one of those substations is equipped with a backup generator to supply the needed power for train control equipment in the event of a loss of electric power from the Sacramento Municipal Utility District (SMUD). In addition, there is a generator in the Light Rail yard and one spare generator, for a total of seven.

This contract will allow for the testing, preventative maintenance, and on-call service of these backup generators to maintain a vital part of the train control system.

A Request for Quote was initially released on PlanetBids for these services on November 9, 2021, but no bids were received. On December 16, 2021, a new Request for Quote (based on the cost estimate of less than \$150,000) was released on PlanetBids for these services. On January 18, 2022, SacRT received two bids.

PowerGen Inc. \$72,573.12
 Collicutt Energy Services Inc. \$175,648.30

While PowerGen, Inc. was the apparent low bidder based on the total bid amount, in reviewing the Bid Pricing Form Staff identified an apparent unilateral mistake by PowerGen on the face of the bid – the amount bid by PowerGen for the preventative maintenance appeared, based on the comparable hourly repair rates, to be for one generator rather than seven. Staff contacted PowerGen to confirm the mistake. PowerGen confirmed that it had made an error and opted to rescind its Bid rather than honor the mistaken price, leaving Collicut Energy Services Inc. as the only responsive and responsible bidder.

RESOLUTION NO. 22-02-0005

Adopted by the Board of Directors of the Sacramento Regional Transit District on this date:

February 14, 2022

APPROVING THE CONTRACT FOR ON-CALL TESTING, REPAIR, AND PREVENTATIVE MAINTENANCE OF WAYSIDE GENERATORS WITH COLLICUTT ENERGY SERVICES INC.

NOW, THEREFORE, BE IT HEREBY RESOLVED BY THE BOARD OF DIRECTORS OF THE SACRAMENTO REGIONAL TRANSIT DISTRICT AS FOLLOWS:

THAT, the Contract for On-Call Testing, Repair, and Preventative Maintenance of Wayside Generators, by and between the Sacramento Regional Transit District, therein "SacRT" and Collicut Energy Services Inc., therein "Contractor" whereby Contractor agrees to perform the services specified in the Contract for an amount not to exceed \$175,648.30, is hereby approved.

THAT, the Board Chair and General Manager/CEO are hereby authorized and directed to execute the foregoing Contract.

	STEVE MILLER, Chair
ATTEST:	
HENRY LI, Secretary	
By:	
Tabetha Smith, Assistant Secreta	arv



DATE: February 14, 2022

TO: Sacramento Regional Transit Board of Directors

FROM: Brent Bernegger, VP, Finance/CFO

SUBJ: FIFTH AMENDMENT TO FY 2022 CAPITAL BUDGET

RECOMMENDATION

Adopt the Attached Resolution.

RESULT OF RECOMMENDED ACTION

Approval of the Fifth Amendment increasing the FY 22 Capital Budget by \$577,702 for various capital projects as outlined below and allow staff to request federal, state, and local funding to complete the projects.

FISCAL IMPACT

The original FY 22 Capital Budget was \$1,235,908,723. The First Amendment in the amount of \$43,520 was approved by the Board on July 26, 2021, which brought the FY 22 Capital Budget to \$1,235,952,243. The Second Amendment in the amount of \$557,270 was approved by the Board on August 23, 2021, which brought the FY 22 Capital Budget to \$1,236,509,513. The Third Amendment in the amount of \$2,493,000 was approved by the Board on October 25, 2021, which brought the FY 22 Capital Budget to \$1,239,002,513. This Fourth Amendment in the amount of \$24,721,357 was approved by the Board on December 13, 2021, which brough the FY 22 Capital Budget to \$1,263,723,870. This Fifth Amendment will increase the Capital Budget by an additional \$577,702 bringing the total of the amended FY 22 Capital Budget to \$1,264,301,572.

DISCUSSION |

Sacramento Regional Transit District's (SacRT) annual budgeting process includes Board adoption of a budget that reflects SacRT's expected funding at the time of preparation. Periodically, changes to funding sources, funding amounts, or SacRT's priorities require revisions to the budget. Staff has identified necessary revisions as described below.

Street Detectable Warning Tile (DWT) Replacement (F038) - \$280,000: The
DWT on inbound and outbound of K Street are old and in disrepair and need to be
replaced. Several areas are missing partial DWT and lifting causing a safety issue.
There are approximately 2 blocks that need to be repaired on K Street (10th St. to
11th St. to 12th St.) Some of the DWT's are concrete wet set, versus the overlay

which gets glued (urethane structural setting adhesive) and anchored (via mechanical fastener) on top of the concrete.

- Two Mobile Camera Trailers \$187,702: 2 mobile camera trailers are being requested for the Security Operations Center to view. These trailers will be moved around to various challenging areas throughout the system (such as crime series when we have catalytic converter thefts). We are only requesting 2 as SacRT has never used this type of technology. These 2 will allow us staff to fully test before it commits to purchase more. The cameras are also an alternative to fencing for the employee trailer at Havel Light Rail station.
- Citrus Heights Bus Stop Improvement (B171) \$310,000: This additional funding will be used to assist Citrus Heights with its complete streets project along San Juan Ave. The funding will be used to improve bus stops along a one block stretch. This includes building and/or reconstructing existing bus stop pads, reconstructing sidewalk, adding shelters, signage. This is to fulfill a commitment SacRT made to the City of Citrus Heights. The Projects Authorized Budget is being increased by \$110,000 by this amendment from \$200,000 to \$310,000.

RESOLUTION NO. 22-02-0008

Adopted by the Board of Directors of the Sacramento Regional Transit District on this date:

February 14, 2022

FIFTH AMENDMENT TO FY 2022 CAPITAL BUDGET

NOW, THEREFORE, BE IT HEREBY RESOLVED BY THE BOARD OF DIRECTORS OF THE SACRAMENTO REGIONAL TRANSIT DISTRICT AS FOLLOWS:

THAT, the Board hereby approves the Fifth Amendment to the Fiscal Year 2022 Capital Budget as set out in Exhibit A.

	STEVE MILLER, Chair
	OTEVE WILLERY, OHAII
ATTEST:	
HENRY LI, Secretary	
By:	
Tabetha Smith, Assistant Secre	tary

Exhibit A: Summary of Amendment #5 changes to FY22 Capital Budget

					FY22 C	apital Budget (hange		
ID	Project Name	FY22 Budget	FY22 Budget - with Amend 1	FY22 Capital Budget Change	Federal	State	Local	TBD	Fund Source
F038	Street Detectable Warning Tile (DWT) Replacement	\$0	\$280,000	\$280,000				\$280,000	
T071	Two Mobile Camera Trailers	\$0	\$187,702	\$187,702				\$187,702	
B171	Citrus Heights Bus Stop Improvements	\$200,000	\$310,000	\$110,000				\$110,000	
				\$0				\$0	
				\$0				\$0	
		\$ 200,000	\$777,702	\$577,702	\$ -	\$ -	\$ -	\$ 577,702	\$1,264,301,572



DATE: February 14, 2022

TO: Sacramento Regional Transit Board of Directors

FROM: Brent Bernegger, VP, Finance/CFO

SUBJ: RATIFYING THE APPROVAL OF THE THIRD AMENDMENT TO

THE PERSONAL SERVICES CONTRACT WITH DENISE

STANDRIDGE

RECOMMENDATION

Adopt the Attached Resolution.

RESULT OF RECOMMENDED ACTION

The Resolution will ratify the GM/CEO's approval of a Third Amendment to the Personal Services Contract with Denise Standridge, extending the contract term through February 5, 2023.

FISCAL IMPACT

There is a cost not to exceed, in the aggregate, the sum of \$100,000.00 for this contract, which has been accounted for in the Fiscal Year 2021-2022 Operating Budget. To date, approximately \$41,552.00 has been expended.

DISCUSSION

On February 5, 2020, SacRT entered into a Personal Services Contract with Denise Standridge for a not to exceed amount of \$50,000. The scope of the contract is to provide assistance to the Risk Management Department in managing and representing SacRT in personal injury tort claims filed against SacRT. Ms. Standridge provides training and consultation to the Risk Department in any and all personal injury tort lawsuits against SacRT.

On February 3, 2021, the First Amendment extended the contract term to February 5, 2022.

On September 3, 2021, the Second Amendment to Ms. Standridge's contract was approved to increase funding from \$50,000 to \$100,000.

The contract was set to expire on February 5, 2022, which was prior to the February 14, 2022 Board date. To avoid a gap in service, the contract term was amended and approved by the General Manager/CEO. However, because the contract is being extended for a full 12 months, SacRT's Personnel Policy Manual requires the Board to

approve such an extension. Therefore, Staff is bringing the contract amendment to the Board and asking that the Board ratify the GM/CEO's approval of the contract amendment. Staff recommends that the Board formally ratify the approval of the Third Amendment to the Contract with Denise Standridge which extends the contract term to February 5, 2023. Extending this term will allow SacRT's to continue to have outside legal support and training for any personnel injury tort claims without a break in the contract term.

RESOLUTION NO. 22-02-0007

Adopted by the Board of Directors of the Sacramento Regional Transit District on this date:

February 14, 2022

RATIFYING THE APPROVAL OF THE THIRD AMENDMENT TO THE PERSONAL SERVICES CONTRACT WITH DENISE STANDRIDGE

NOW, THEREFORE, BE IT HEREBY RESOLVED BY THE BOARD OF DIRECTORS OF THE SACRAMENTO REGIONAL TRANSIT DISTRICT AS FOLLOWS:

THAT, the Board hereby ratifies the General Manager/CEO's approval and execution of the Third Amendment to the Personal Services Contract between Sacramento Regional Transit District, therein referred to as "SacRT," and Denise Standridge, therein referred to as "Temporary Employee," whereby the term is extended one year to February 5, 2023.

	STEVE MILLER, Chair	
ATTEST:		
HENRY LI, Secretary		
•		
Ву:		
Tabetha Smith, Assistant S	ecretary	



DATE: February 14, 2022

TO: Sacramento Regional Transit Board of Directors

FROM: Shelly Valenton, VP, Integrated Services and Strategic Initiatives / Chief of

Staff and Olga Sanchez-Ochoa, General Counsel

SUBJ: AUTHORIZING THE GENERAL MANAGER/CEO TO PURSUE A

LEGISLATIVE AMENDMENT TO THE SACRT ENABLING LEGISLATION

RELATIVE TO THE BOARD'S COMPOSITION AND VOTING

STRUCTURE

RECOMMENDATION

Adopt the Attached Resolution.

RESULT OF RECOMMENDED ACTION

Based upon the final motion to be approved by the Board at the meeting, staff will work on a legislative initiative to effectuate the board structure changes.

FISCAL IMPACT

There is no fiscal impact.

DISCUSSION

On September 23, 2021, Governor Gavin Newsom signed AB 1196 (Cooley), which changed the voting structure of Sacramento Regional Transit District's (SacRT) governing Board of Directors. AB 1196 took effect January 1, 2022 and changed SacRT's voting structure from a weighted voting to a one member, one vote structure.

The County of Sacramento (County) has raised concerns about its decrease in voting power as a result of the implementation of AB 1196. Under the previous weighted voting system, the County had a total of 32 votes and the City of Sacramento had 28 votes. Under the new structure, the County has three votes, one vote per member, and the City of Sacramento has four votes, one vote for each City representative appointed to the Board.

Additionally, during annexation discussions with the City of Elk Grove, the City of Elk Grove requested that SacRT increase its seat allocation from one seat to two. Elk Grove's population is almost double that of Folsom, Citrus Heights and Rancho Cordova's and Elk Grove believes it should have two seats on the Board. SacRT's Enabling Act did not provide a methodology to make that increase happen and SacRT committed to examine

the issue and present to the SacRT Board, for their consideration, taking legislation to the Legislature to provide Elk Grove with more representation on the Board if that was found to be feasible.

The composition of SacRT's board is set out in state law. SacRT's Enabling Act under the Public Utilities Code (PUC) was established 50 years ago and dictates the Board's composition, the way board seats are allocated and if and how representation can be increased or decreased. The Enabling Act further sets forth how the composition can be changed. With weighted voting, Cal. PUC Sec. 102105.1 authorized an increase in the number of seats apportioned to member entities if their total entitlement to votes climbed to 16 votes. However, with the adoption of AB 1196, Cal. PUC Sec. 102105.1 was repealed. Consequently, as of January 1, 2022, there are only two ways to modify the seat allocation: (1) the City of Sacramento and Sacramento County may voluntarily reduce the number of members they appoint to the Board, but their empty seats cannot be reallocated; or (2) the member entities can come together and reallocate seats based on the gross cost of service within their respective boundaries.

At the December 13, 2021, Board meeting, Staff presented available options for the Board to change its composition to impact voting power. The Board decided to form a Board Composition and Voting Structure Ad Hoc Committee (Committee) with one member from each jurisdiction. The Committee's task is to discuss potential changes to the Board's composition and reach a consensus on a proposed modification to the structure of the Board to address the representation concerns raised and present a proposal to the full Board for a vote.

At the January 10, 2022, Board meeting, Chair Miller appointed himself, Directors Budge, Howell, Hume, Nottoli and Valenzuela to the Committee.

On January 24, 2022, the Committee had its first meeting. To guide and inform the Committee's discussion, Staff provided a presentation on the board's composition and authority; the legislative timeline for a potential Board structure change; the board structure of three comparable transit agencies; and information on the transit revenue by jurisdiction. After a thorough discussion, the Committee directed Staff to provide additional information and offer options for potential Board structure change.

The Committee convened for a second meeting on January 31, 2022. At this meeting, Staff provided the Committee with the additional information requested, including the governance structure of the Sacramento County Public Library; competitive grant funding for the past five years; and historical information regarding non-elected members serving on the SacRT Board. Staff also provided the Board with three potential options for Board structure change, which included the following:

- 1. Add one seat to the County of Sacramento and add one seat to the City of Elk Grove (total of 13 seats); or
- 2. Reduce the City of Sacramento by one seat and add one seat to the City of Elk Grove (total of 11 seats); or

3. Wait until Yolo/West Sacramento potential annexation and then add one seat to the City of Elk Grove

The Committee reviewed the Board structure change options and the following proposed motion to amend SacRT's Enabling Legislation was made:

The County of Sacramento will have an additional seat (four total) and the City of Elk Grove will have an additional seat (two total) on the SacRT Board of Directors. The City of Sacramento can appoint an alternate, but they must be an elected official. The Board must revisit seat allocation no less than every 10 years, but it must happen if/when Yolo/West Sacramento annex to SacRT or whenever a member jurisdiction has had a significant population increase or decrease or change to their landscape. The maximum size of the SacRT Board will be 13 members.

Director Howell motion; Director Hume seconded. Motion was carried by roll call vote. Ayes: Directors Budge, Howell, Hume, Nottoli and Chair Miller. Noes: None; Abstain: Director Valenzuela; Absent: None.

While the motion that passed only proposed having an alternate for the City of Sacramento, Staff recommends that the Board add to the final motion the option to also have an alternate for the County of Sacramento to reflect the Committee's intent. Since the Board of Supervisors will have four of its five members sit on the SacRT Board under this proposed new structure, the County will appoint, as a common alternate, the only member of the County Board of Supervisors who is not a SacRT Board member.

Other items that were discussed at the Committee meetings include factoring available transit service by jurisdiction in determining board composition and having non-elected officials serve on the Board or as alternates.

Based upon the final motion to be approved by the full Board, staff will work on a legislative initiative to effectuate the board structure changes. Assemblymember Ken Cooley already agreed to author and carry a bill in the Legislature to *clean up* SacRT's Enabling Act language. If the full Board approves a motion to change the board structure, the approved changes will be incorporated in the *clean up* bill.

RESOLUTION NO. 22-02-0009

Adopted by the Board of Directors of the Sacramento Regional Transit District on this date:

February 14, 2022

AUTHORIZING THE GENERAL MANAGER/CEO TO PURSUE A LEGISLATIVE AMENDMENT TO THE SACRT ENABLING LEGISLATION RELATIVE TO THE BOARD'S COMPOSITION AND VOTING STRUCTURE

WHEREAS, on September 23, 2021, Governor Gavin Newsom signed AB 1196 which changed the voting structure of Sacramento Regional Transit District's governing Board of Directors from a weighted voting to a one member, one vote structure effective January 1, 2022;

WHEREAS, the County of Sacramento (County) has raised concerns about its decrease in voting power as a result of the implementation of AB 1196;

WHEREAS, during annexation discussions with the City of Elk Grove, the City of Elk Grove requested that SacRT increase its seat allocation from one seat to two;

WHEREAS, the Board of Directors established a Board Composition and Voting Structure Ad Hoc Committee (Committee) with one member from each jurisdiction to reach a consensus on a proposed modification to the structure of the Board and present a proposal to the full Board for a vote.

WHEREAS, Board Chair Steve Miller appointed himself, Directors Budge, Howell, Hume, Nottoli and Valenzuela to the Ad Hoc Committee;

WHEREAS, the Committee met on January 24, 2022 and January 31, 2022 to review information presented by Staff and discuss potential options for changing the board structure;

WHEREAS, the Committee passed a motion to be presented to the full Board detailing proposed changes to SacRT's Enabling Legislation relative to the board composition;

WHEREAS, at the February 14, 2022 Board of Directors meeting, the Board will review the Committee's proposal and potentially adopt a motion that will modify the Board's composition;

NOW, THEREFORE, BE IT HEREBY RESOLVED BY THE BOARD OF DIRECTORS OF THE SACRAMENTO REGIONAL TRANSIT DISTRICT AS FOLLOWS:

THAT, the Board hereby directs and authorizes the General Manager/CEO to pursue a legislative change to SacRT's Enabling Act beginning at Cal. PUC Sec. 102000 et seq., that modifies the Board composition as approved by Motion by the Board and articulated to the General Manager/CEO at the Board's February 14, 2022 Board meeting.

THAT, the Board Secretary is hereby directed to include the full motion in the official meeting minutes for the February 14, 2022 Board Meeting and attach the official meeting minutes to this Resolution as Exhibit A.

	CTEVE MILLED Obein
	STEVE MILLER, Chair
ATTEST:	
HENRY LI, Secretary	
TILIVITY LI, Secretary	
D	
	tany
By: Tabetha Smith, Assistant Secre	<u>tary</u>



STAFF REPORT

DATE: February 14, 2022

TO: Sacramento Regional Transit Board of Directors

FROM: Chris Flores, Deputy Chief of Staff/Special Assistant to the GM

SUBJ: DELEGATING AUTHORITY TO THE GENERAL MANAGER/CEO

TO NEGOTIATE AND EXECUTE A LEASE WITH THE CITY OF SACRAMENTO FOR USE BY CITY OF THE FRANKLIN LIGHT

RAIL STATION AS A SAFE PARKING SITE

RECOMMENDATION

Adopt the Attached Resolution.

RESULT OF RECOMMENDED ACTION

Delegate authority to the General Manager/CEO to negotiate a one year Lease Agreement with the City of Sacramento (City), with options to extend to allow for use of a portion of the Franklin Light Rail parking lot allowing the City to temporarily operate a vehicle shelter program for the unhoused, contingent upon approval from the Federal Transit Administration (FTA).

FISCAL IMPACT

The agreement will be structured so that Sacramento Regional Transit District (SacRT) will incur no costs related to the City's use of the station, and the City will be legally obligated to fully indemnify SacRT to the maximum extent legally permitted.

DISCUSSION

At the January 10, 2022 SacRT Board Meeting, Director Schenirer directed staff to work with the City on a temporary safe parking program at the Franklin Light Rail Station. The Franklin station has 668 parking spaces and up to 150 spaces would be made available for a temporary safe parking operations.

SacRT staff has reached out to City staff and has advised the City that SacRT expects that prior to commencing operations, the City will agree to a Good Neighbor Policy with the surrounding community and must establish a Public Safety Priority Zone that prohibits camping and storing personal property within a designated boundary. The City and SacRT will agree to a site plan and Program Guidelines for the operation of the site. A community outreach meeting will also be conducted.

SacRT acquired the property using federal funds, which means the Federal Transit Administration (FTA) will need to provide concurrence. FTA will require an operational plan, a site map, and an agreement between the City of Sacramento and SacRT before they will approve the planned installation of a Safe Parking encampment at the Franklin station. The minimum conditions will require this agreement to be temporary; that SacRT maintain continuing control over the encumbered area; allow for an early termination; that SacRT is fully indemnified by the City; and that the City will provide security to ensure the safety of the public. SacRT has raised concerns about the sufficiency of the level of environmental review that the City performed, but has advised the City that it will accept the level of review so long as the City fully indemnifies SacRT in the event of a CEQA or NEPA challenge is mounted against the Franklin Station Safe Parking plan.

Staff will regularly update the Board on the progress of negotiations and the operation of safe parking program on the site.

RESOLUTION NO. 22-02-0006

Adopted by the Board of Directors of the Sacramento Regional Transit District on this date:

February 14, 2022

DELEGATING AUTHORITY TO THE GENERAL MANAGER/CEO TO NEGOTIATE AND EXECUTE A LEASE WITH THE CITY OF SACRAMENTO FOR USE BY CITY OF FACILITES USE AGREEMENT WITH THE CITY OF SACRAMENTO FOR USE OF THE FRANKLIN LIGHT RAIL STATION SAFE PARKING

NOW, THEREFORE, BE IT HEREBY RESOLVED BY THE BOARD OF DIRECTORS OF THE SACRAMENTO REGIONAL TRANSIT DISTRICT AS FOLLOWS:

THAT, the Board hereby directs and authorizes the General Manager/CEO to negotiate and execute a lease agreement between the City of Sacramento (City) and Sacramento Regional Transit District (SacRT), that would include the protections included in the Facilities Use Agreement and the Program Guidelines that the City and SacRT previously negotiated for the Roseville Road Light Rail Station, contingent upon the Federal Transit Administration (FTA) concurring in the action; and

THAT, the Board hereby directs and authorizes the General Manager/CEO to negotiate the Public Safety Zone around the Franklin Light Rail Station that best protects SacRT's infrastructure, employees and patrons, and that is consistent with the City's legal restrictions; and

THAT, upon successful completion of contract negotiations between the City and SacRT, the General Manager/CEO is hereby authorized and directed to execute said agreement.

	STEVE MILLER, Chair
ATTEST:	
HENRY LI, Secretary	
By:Tabetha Smith, Assistant Secret	ary



STAFF REPORT

DATE: February 14, 2022

TO: Sacramento Regional Transit Board of Directors

FROM: Devra Selenis, VP, Communications and Partnerships

SUBJ: REPEAL AND AMEND RESOLUTION NO. 09-02-0026,

RECOGNIZING ROSA PARKS

RECOMMENDATION

Adopt the Attached Resolution.

RESULT OF RECOMMENDED ACTION

Approving the recommended action will allow SacRT staff to repeal and amend the Rosa Parks Day Resolution.

FISCAL IMPACT

There is no fiscal impact.

DISCUSSION

On February 23, 2009, the Board adopted Resolution 09-02-0026 recognizing and honoring Rosa Parks the first Monday following her birthday, February 4 each year. The amended Resolution will instead recognize and honor Rosa Parks on her actual birthday, February 4.

Rosa Parks Day is intended to honor Rosa Parks' courageous assertion of equal rights for African Americans, when she was arrested for refusing to give up her seat in a "whites only" section of a Montgomery, Alabama bus in violation of City ordinance and Alabama state law, on December 1, 1955. Her refusal to comply with Montgomery's segregation law was a dramatic act in opposition to institutional and systemic racism, and catalyzed a boycott led by Dr. Martin Luther King, Jr., of the Montgomery bus system by tens of thousands of riders for over a year. The boycott led to the filing of a federal civil rights legal action based on Reconstruction-era statutes and the 14th Amendment to the Constitution. On November 13, 1956, the United States Supreme Court ruled that Montgomery's segregation law was unconstitutional, and on December 20, 1956, City officials were ordered to desegregate Montgomery's buses. Rosa Parks is widely considered the "Mother of the Freedom Movement" and the "First Lady of Civil Rights," because her refusal to surrender her seat inspired the boycott and the Civil Rights movement that ultimately resulted in the removal of numerous legal barriers against African Americans in this country.

RESOLUTION NO. 22-02-0004

Adopted by the Board of Directors of the Sacramento Regional Transit District on this date:

February 14, 2022

RECOGNIZING ROSA PARKS DAY

WHEREAS, Rosa Parks was born on February 4, 1913, in Tuskegee, Alabama, the first child of James and Leona (Edwards) McCauley; and

WHEREAS, Rosa Parks was arrested on December 1, 1955, in Montgomery, Alabama, for courageously refusing to give up her seat on a bus to a white man, and her stand for equal rights became legendary; and

WHEREAS, Rosa Parks' arrest for refusing to comply with Montgomery's segregation law was the impetus for a boycott of Montgomery buses, led by Dr. Martin Luther King Jr., by approximately 42,000 African Americans for 381 days; and

WHEREAS, On November 13, 1956, the United States Supreme Court ruled that Montgomery's segregation law was unconstitutional and on December 20, 1956, Montgomery officials were ordered to desegregate buses; and

WHEREAS, Rosa Parks is honored as the "Mother of the Modem Day Civil Rights Movement," because her refusal to surrender her seat in compliance with Montgomery's segregation law inspired the civil rights movement, which has resulted in the breakdown of numerous legal barriers and the lessening of profound discrimination against African Americans in this country; and

WHEREAS, The courage and conviction of Rosa Parks laid the foundation for equal rights for all Americans and for the Civil Rights Act of 1964; and

WHEREAS, Rosa Parks was the first woman to join the Montgomery chapter of the National Association for the Advancement of Colored People (NAACP), and was an active volunteer for the Montgomery Voters League; and

WHEREAS, Rosa Parks cofounded the Rosa and Raymond Parks Institute for Self Development in 1987 with Elaine Easton Steele to motivate and direct youth to achieve their highest potential through the "Pathways to Freedom" program; and

WHEREAS, during her life Rosa Parks received many awards including the Presidential Medal of Freedom, the nation's highest civilian honor, the Congressional Gold Medal of Honor, the highest honor Congress can bestow upon a civilian, and the first International Freedom Conductor Award from the National Underground Railroad Freedom Center, among many other awards and honors; and

WHEREAS, Rosa Parks dedicated her life to the cause of human rights and truly embodied the love of humanity and freedom, and

WHEREAS, the Sacramento Regional Transit District cultivates a workplace culture that promotes equality, respect and justice for all employees, and cherishes the insights it brings to our agency and the diverse communities we serve.

WHEREAS, in 2009 this Board adopted Resolution No. 09-02-0026 recognizing the first Monday after February 4 as Rosa Parks Day and the Board desires to re-commit SacRT to now recognize and celebrate February 4 each year as Rosa Parks Day.

NOW, THEREFORE, BE IT HEREBY RESOLVED BY THE BOARD OF DIRECTORS OF THE SACRAMENTO REGIONAL TRANSIT DISTRICT AS FOLLOWS:

THAT, the Sacramento Regional Transit District Board of Directors does hereby recognize February 4, of each subsequent year, as Rosa Parks Day and urges the Sacramento region to pay homage to this courageous African American woman.

	STEVE MILLER, Chair
ATTEST:	
HENRY LI, Secretary	
By: Tabetha Smith, Assistant Secret	arv



STAFF REPORT

DATE: February 14, 2022

TO: Sacramento Regional Transit Board of Directors

FROM: Laura Ham, VP, Planning and Engineering

SUBJ: SHORT RANGE TRANSIT PLAN – SACRT ON THE MOVE

RECOMMENDATION

No Recommendation - For Information Only.

FISCAL IMPACT

The minor service changes will provide small amounts of cost savings as a result of operating fewer buses.

DISCUSSION

Short-Range Transit Plan -

Federal transportation statutes require that the Sacramento Area Council of Governments (SACOG), in partnership with state and local agencies, develop and periodically update a regional transportation plan and a transportation improvement program. To effectively execute these planning and programming responsibilities, SACOG requires that each transit operator in its region who receives federal funding prepare, adopt, and submit to SACOG a Short-Range Transit Plan (SRTP). The purpose of an SRTP is to plan out transit services and operations for a five-to-ten-year period.

The Sacramento Regional Transit District's (SacRT) Short-Range Transit Plan was last updated in December 2012 to include fiscal years 2012-2022 and was amended in 2014 with a revised operating plan. This SRTP update, "SacRT on the Move" will cover a five-year planning period and continues with the same goals as the SacRT Forward project, which was implemented in 2019, and addresses the impacts of the COVID-19 pandemic that began in early 2020, including post-pandemic recovery.

"SacRT on the Move" includes an overview of the current transit system and a plan to move the agency forward through the next five fiscal years. To effectively plan for future services and operations, there are many considerations, including the ongoing pandemic impacts, future growth, as well as the current nationwide labor shortages that have begun to influence the services we provide to the community. The plan is cost constrained and therefore considers stable, as well as, potential, funding sources for the five-year period

covered by the plan. A stable funding scenario would provide for modest service growth, whereas an influx of new funding would provide for additional new services and further growth of service frequency, span and coverage as envisioned in the framework established in the SacRT Forward project, as well as other supporting planning documents, such as the High Frequency Bus Study.

In an effort to further support the City and the Mayor's Climate Commission and regional goals in reducing green house gases (GHG) and overall vehicle miles traveled (VMT), SacRT staff recognizes the importance of continuing the efforts of SacRT Forward and using this plan to highlight the need for expanded service with additional headways and spans of service.

After much coordination with our partners including all local jurisdictions and SACOG, the draft SRTP document (Attachment A) has been developed and includes a shared vision for what transit service should look like for the region. SacRT staff spent months meeting with the Cities of Elk Grove, Rancho Cordova, Citrus Heights, and Folsom to ensure the plan would consider all transit needs for the entire service area. Staff presented the project early on to the City of Citrus Heights City Council, and to several community groups, including monthly informational updates to SacRT's Mobility Advisory Council. SacRT staff understands that participation in regular public meetings was the best way to gain project awareness and keep members of the public updated throughout the planning process. Additionally, staff has conducted several of its own virtual events to share information about the plan and provide the public opportunities to be involved in the early stages of the plan's development.

A list of service improvements for the SRTP has been established into a Five-Year Service Plan and consists of future improvements for bus and light rail service. The service plan is not binding; it serves as a guide for the agency to implement service changes within the plan period. Many things were considered during the process of building the service plan, including the results from the SacRT Forward project, and how the pandemic has impacted travel patterns and ridership. Regional growth and development were also considered, as new developments may create new demand for transit in areas that are underserved. Customer complaints and feedback are always considered when evaluating new services and service changes, and building ridership is also an important factor to think of, especially in these post-pandemic times.

SacRT staff is now prepared to present the draft SRTP document to the community during a 30-day public review and comment period. During the review and comment period, staff will hold additional public outreach events to provide more opportunities for patrons to learn and understand what is planned for the next five years. Staff is encouraging members of the public to be involved and provide comments on the draft plan and will be analyzing all feedback to finalize the plan before adoption in the spring.

Service Changes, April 3, 2022 -

In response to cancellations amid staffing shortages directly related to the COVID-19 pandemic, staff has developed a minor service change for immediate implementation under the authority of the Board-adopted SacRT "Contagious Virus Emergency Service Reduction and Shutdown Procedure." Staff determined that implementing the proposed service reductions is necessary to provide a consistent schedule for SacRT patrons and to improve the reliability of the overall system. The service changes are proposed for select trips on fixed-route and some commuter services, which is a service change of approximately three percent. The proposed changes are outlined below in detail.

Na.	5
Route	Description
103 Riverside Express	Suspend route due to low ridership, limited geographic coverage and reasonable alternative route (i.e., only Pocket/Greenhaven area)
107 South Land Park Express	Suspend route due to low ridership, limited geographic coverage and reasonable alternative route (i.e., only South Land Park area)
134 McKinley Commuter	Suspend all but two trips, due to low ridership and a reasonable alternative route (i.e., Route 30). Keep trips starting at 7:03 am and 2:30 pm due to student ridership from Sutter MS and River Park.
193 Auburn Commuter	Suspend all service due to low ridership and alternative option of using park-and-ride at Watt/I-80 or Route 93.
23 El Camino	Suspend the trips beginning at 3:18, 3:48, and 4:18 pm from Sunrise Mall and extend the trips beginning at 4:11, 4:41, and 5:11 pm at El Camino & Watt to begin at Sunrise Mall. Suspend the trips beginning at 3:38, 4:08, 4:39, 5:08, and 5:39 pm from Arden/Del Paso Light Rail Station.
81 Florin	Suspend most morning and early afternoon short trips running only on Florin Road (between Riverside and Florin Towne Centre) including all 18 short trips beginning at Riverside from 5:34 am to 1:58 pm and including 14 short trips beginning at Florin Towne Centre from 6:16 am to 1:18 pm. Keep the trip beginning at Florin Towne Centre at 7:17 am due to student ridership.
82 Northrop/Morse	Suspend the trip beginning at 7:32 am from University/65th Street station.
86 Grand	Suspend the trips beginning at Marconi/Arcade station at 6:47 and 7:17 am.
142 Airport	Lengthen headways from 30 to 60 minutes on all days.

Vehicle Trips

These changes would reduce 109 vehicle trips from the schedule. This compares to a recent average of 125 daily cancellations, which itself has required extensive day off work and over time for Operators to not be more severe.

	Vehicle Trips				
	M-F	Sat	Sun	Year	
Existing	2,005	1,220	969	629,881	
Proposed Cuts	108	38	38	31,650	
Percent Cut	5.4%	3.1%	3.9%	5.0%	

Revenue Hours

The changes would officially suspend 3.4% of fixed route bus service. However, since SacRT has been cancelling more service than this, it would not reduce service below what is operating today.

	Revenue Hours					
	M-F	Sat	Sun	Year		
Existing	1,863	1,140	880	584,327		
Proposed Cuts	71	19	19	20,157		
Percent Cut	3.8%	1.7%	2.2%	3.4%		

Ridership

Ridership would be estimated to be down 0.7%. However, these changes could potentially improve ridership over what it would be from daily unplanned service cancellations.

	Ridership				
	M-F	Sat	Sun	Year	
Existing	21,868	10,197	6,482	6,467,154	
Proposed Cuts	155	28	26	42,352	
Percent Cut	0.7%	0.3%	0.4%	0.7%	

Ridership figures are based on data from September 2021 to December 2021 and factor in that customers may opt to use another route, another trip on the same route, in the case of headway reductions.

SacRT staff will continuously monitor ridership and resource changes due to the pandemic related issues. SacRT commuter routes have not at this point recovered in ridership; ridership is still down approximately 80% on all commuter routes. Staff will return to the Board at a later date with a complete analysis of our commuter routes and possibly recommendations for permanent changes to commute routes as ridership unfolds during the spring. The reductions may be in place for up to 12 months under the emergency plan.



Sacramento Regional Transit District Short Range Transit Plan Fiscal Year 2022 – Fiscal Year 2027

Table of Contents

1.0 INTRODUCTION AND VISION

2.0 OVERVIEW OF THE DISTRICT AND THE TRANSIT SYSTEM

- 2.1 Agency Description
- 2.2 History
- 2.3 Governance
- 2.4 Organizational Structure
- 2.5 Transit Services
 - 2.5.1 Bus Transit Service
 - 2.5.2 Light Rail Transit Service
 - 2.5.3 Contracted Shuttle Service
 - 2.5.4 Microtransit Service (On-Demand)
 - 2.5.5 Complementary Paratransit Service
 - 2.5.6 Capitol Corridor Intercity Rail Service
- 2.6 Transit Security Program
- 2.7 Fare Structure
 - 2.7.1 Payment Methods and Electronic Media
 - 2.7.2 Special Passes
 - 2.7.3 Transfer Agreements
- 2.8 Current Revenue Fleet
- 2.9 Transit Centers
- 2.10 Facilities

3.0 SERVICE PLANNING AND EVALUATION

- 3.1 Goals, Objectives, and Key Performance Indicators (KPIs)
- 3.2 TransitAction Plan
- 3.3 Strategic Plan
 - 3.3.1 Performance Metrics and Scorecard
- 3.4 SacRT Forward
 - 3.4.1 SacRT Forward Principles
- 3.5 High-Capacity Bus/Bus Rapid Transit Study
- 3.6 Service Planning
 - 3.6.1 Service Standards
 - 3.6.2 Service Reliability and On-Time Performance
 - 3.6.3 Service Change and Fare Structure Change Process
 - 3.6.4 Public Engagement
 - 3.6.5 Data Analysis

4.0 OPERATING PLAN

- 4.1 Trends and Future Services
- 4.2 Current Bus Service
 - 4.2.1 Service Characteristics

- 4.2.2 Downtown Garage
- 4.2.3 Community Bus Service (CBS)
- 4.2.4 Microtransit On-Demand Bus Service
- 4.3 Current Light Rail Service
 - 4.3.1 Light Rail Service Characteristics
 - 4.3.2 Network Integration Plan
- 4.4 Complementary Paratransit Service SacRT GO
- 4.5 Trends and Projections
 - 4.5.1 Pre-COVID Trends
 - 4.5.2 Post-COVID Trends
 - 4.5.3 Productivity and Performance
 - 4.5.4 Projections and Ridership Building
- 4.6 Post-Pandemic Service Recovery
 - 4.6.1 Bus Service Recovery
 - 4.6.2 Light Rail Service Recovery
 - 4.6.3 Microtransit Recovery/Growth
- 4.7 Future Service
 - 4.7.1 City of Elk Grove Annexation and Bus Service
 - 4.7.2 High Capacity/Bus Rapid Transit (BRT) Service
 - 4.7.3 Serving New Developments with Transit
 - 4.7.4 The Railyards Stadium
- 4.8 Financial Plan
 - 4.8.1 Revenue Sources
 - 4.8.2 Potential New Funding Sources

5.0 CAPITAL IMPROVEMENT PLANNING

- 5.1 Development of Capital Improvement Plan and Five-Year Priority List
- 5.2 System Expansion Projects
 - 5.2.1 Service and Facilities enhancements along Existing Corridors
 - 5.2.2 Green Line to the Airport
 - 5.2.3 Fleet and Equipment Programs
 - 5.2.4 Light Rail Modernization
 - 5.2.5 Zero Emission Bus Rollout Plan

6.0 STRATEGIC PLANNING AND MARKETING

- 6.1 Long Range and Strategic Planning
 - 6.1.1 Development Review Process
 - 6.1.2 Transit Oriented Development
 - 6.1.3 Racial Equity Commitment
- 6.2 Service Promotion
 - 6.2.1 Fare Promotions and Incentives
 - 6.2.2 Customer Service, System Enhancement, and Security
 - 6.2.3 Accessible Services Outreach

6.2.4 Community Outreach

7.0 CONCLUSION

TABLES

- **Table 2.1** Sacramento's Transit History and Important Dates
- **Table 2.2** District Facts and Operating Characteristics
- **Table 2.3** Fare Payment Methods
- Table 2.4 Use of Discount Fares
- **Table 2.5** Special Passes and Non-Paying Passengers
- **Table 4.1** Number of Bus Routes by Day
- Table 4.2 Bus Headways
- Table 4.3 SmaRT Ride Zones
- **Table 4.4** Proposed Changes Commuter Routes
- Table 4.5 Ridership, Revenue, Revenue Hour and Cost Projections through FY2027
- Table 4.6 Summary of Current (2022) Funding Sources
- Table 4.7 Projected Operating Revenues and Expenditures through FY2027
- Table 5.1 Future Bus Purchases (ZEB)

FIGURES

- Figure 2.1 Sacramento Regional Transit District Organizational Structure
- Figure 2.2 System Map
- Figure 2.3 Central City Map
- Figure 3.1 SacRT's Mission, Vision, and Values
- Figure 3.2 Service Change Process
- Figure 3.3 Data Collection
- Figure 4.1 Light Rail System Descriptions
- Figure 5.1 Green Line to the Airport

APPENDICES

Appendix A – Strategic Plan Performance Metrics Scorecard

Appendix B – SacRT Forward Changes

Appendix C – 2021-22 UTN Findings & 2022-23 UTN Findings

Appendix D – SmaRT Ride Maps

Appendix E – 2021 Network Integration Plan Executive Summary

Appendix F – FY2021 Abridged Budget

Appendix G – Financial Forecast Model Assumptions

Appendix H – Five-Year Service Plan

Appendix I - 2022-2026 Draft CIP Five-Year Project List

1.0 INTRODUCTION AND VISION

The Sacramento Regional Transit District (SacRT) Short Range Transit Plan (SRTP) represents SacRT's plan for transit service over the next five years. This SRTP is a financially constrained plan. The Federal Transit Administration requires that any transit agency receiving federal funds directly must have a current Short Range Transit Plan (SRTP). The SRTP is a document that generally plans out transit services and operations within a five-to-ten-year period. The SRTP process is guided by several plans and projects that has and will continue to drive the agency toward accomplishing goals and reaching desired outcomes.

The SRTP was last updated in December 2012 to include Fiscal Years 2012-2022 and was amended in 2014 to provide an update exclusively on the SRTP's Section 4 Operating Plan. In previous years, SacRT found that financial assumptions spanning long periods have a level of uncertainty; therefore, following the schedule used for the previous update seemed most logical. This SRTP update covers Fiscal Years 2022-2027.

The SRTP is guided by several SacRT planning documents since its last update. SacRT's Transit Master Plan, the *TransitAction Plan*, includes the vision, goals, and strategies for accommodating the long-range transit needs of Sacramento's traveling public. SacRT implemented a network redesign project, *SacRT Forward*, in 2019, which reshaped bus service in Sacramento using a blank slate approach. SacRT also developed a Strategic Plan in 2020 that restructured the agency's key performance indicators to better track and monitor goals and objectives.

The Sacramento Area Council of Governments (SACOG) is an association of local governments in the six-county Sacramento Region. SacRT is required by a Memorandum of Understanding (MOU) to provide an updated SRTP every five to seven years. The organization has provided leadership and a vision for the future of both transportation and land use for this region. Under federal law (Title 23 U.S. Code), SACOG is also the designated Metropolitan Planning Organization for the Sacramento Region. As such, SACOG provides transportation planning and assists in determining the funding priorities for transportation projects across the region. Adopted by the SACOG Board every four years, the 2020 SACOG Metropolitan Transportation Plan/Sustainable Communities Strategy (MTP/SCS) for the Sacramento region pro-actively links land use, air quality, and transportation needs. The MTP/SCS also builds upon SACOG's land use vision for the region as defined in the Preferred Blueprint Scenario (the Blueprint) adopted by the SACOG Board in December 2004. The Blueprint presents a "vision for growth that promotes compact, mixed-use development and more transit choices as an alternative to low density development..."

SacRT fully supports the principles of the Blueprint and has incorporated them into the longrange planning document, the *TransitAction Plan*. The *TransitAction Plan* embraces the previous land use and transportation planning efforts by SACOG and articulates a vision, goals, and strategies for meeting SACOG's mobility goals through transit as articulated in SACOG's vision. The *TransitAction Plan* was adopted by the SacRT Board in August 2009 and was an integrated approach to planning and providing transit services by developing coverage and accessibility standards, service frequency standards, and productivity and performance goals to achieve this vision for the region. The *TransitAction Plan* developed a multi-tiered approach of providing transit service and coverage tied to three levels of funding. The tiers are:

- Base Projects and Services: reflecting minimal rail expansion and basic bus services (typically 30/60-minute headways) and coverage using existing (as assumed at the time of the *TransitAction Plan* completion) funding sources.
- Tier 1 Projects and Services: funded with an additional ¼-cent sales tax (or equivalent) and reflecting expansion of rail and improved bus services (typically in the 10/15-minute headways for major Hi-Bus corridors and 20/30-minute headways for community-based services).
- Tier 2 Projects and Services: funded with an additional ½-cent sales tax (or equivalent) and reflecting additional rail expansion projects, as well as similar or improved bus services as noted for Tier 1.
- Tier 3 Projects and Services: funded with additional funding sources reflecting extensive expansion of the rail system regionally, as well as rail and major bus services with 5/10minute headways and 10/20-minute headways for the community-based services. Tier 3 would require additional funding on the order of a one ½-cent sales tax equivalent to be implemented.

This mobility vision for the future has been adversely affected by shifts in the economy and employment, resulting in declined ridership and revenue losses in Sacramento, California, and the nation. Instead of working towards the goals and vision of the *TransitAction Plan*, the Blueprint, and the *MTP/SCS*, SacRT was forced to undertake extensive and counter-productive service cuts in June 2010, not only negatively affecting transit mobility but also the region's ability to meet air quality goals. As a result, the last SRTP planned to re-establish service to pre-June 2010 service levels. During that effort, SacRT determined that the best way to provide meaningful transit services to Sacramento would be to redesign an aging bus network that had not been revamped in over 30 years. The outcome was the SacRT Forward project, which began in early 2018, and took a blank slate approach to providing bus service in Sacramento.

To achieve the mobility and regional goals of a new era and changed demographics additional revenue sources and/or transportation priorities envisioned in the current update of the *MTP/SCS* are required. SacRT supports the expansion of revenue sources so that it may achieve its stated goals and vision as articulated in the *TransitAction Plan*. Additionally, SacRT will be revisiting those goals and vision to modernize long-term plans to reflect the current time and existing conditions. With that said, SacRT is preparing to update the long-range transit plan, as it is the time to prepare future transit plans with current transit goals and vision in mind.

Because the SRTP has been directed through the *MTP/SCS* update assumptions to be a financially constrained document, it only remotely works toward achieving the visions for the region. Only with additional funding dedicated toward transit will SACOG's Blueprint and *MTP/SCS*, as well as SacRT's *TransitAction Plan* vision(s) become a reality. Therefore, while this SRTP has been prepared as directed by current regional priorities and financial assumptions, it is not consistent with where the region has demonstrated it wants to go from a transit perspective. Updating SacRT's long-range transit plan (*TransitAction*), will be the next step to moving regional transit goals forward cohesively.

This SRTP is divided into seven chapters and nine appendices. The seven chapters cover introduction and vision, an overview of SacRT and its system, the service planning and evaluation process, a five-year operating and capital improvement program, strategic planning and marketing, and a conclusion. The appendices include a summary of the September 2019 SacRT Forward service changes, key performance measures, the SacRT-adopted Performance Scorecard, SACOG's Unmet Transit Needs Findings, the FY 2022 abridged budget, the financial forecasting model assumptions, the 2018-2022 Five-Year Capital Improvement Plan, fleet needs, and the Five-Year Service Plan.

2.0 OVERVIEW OF THE DISTRICT AND THE TRANSIT SYSTEM

2.1 Agency Description

Sacramento Regional Transit District (SacRT) is the 2021 Outstanding Public Transportation System of the Year in North America (awarded by the American Public Transportation Association), the 2019 national TSA Gold Standard Security Award recipient for the highest standard of excellence and is the regional transit provider in the capital of California (the 5th largest economy of the world), operating 81 fixed-route bus routes, microtransit on-demand service, 43 miles of light rail serving 52 light rail stations, and ADA paratransit services, all within a 400 square-mile service area throughout Sacramento County, which includes service in the cities of Sacramento, Citrus Heights, Elk Grove, Folsom and Rancho Cordova.

2.2 History

SacRT was established by the California State Legislature in 1971 pursuant to the Sacramento Regional Transit District Act (Cal. PUC §102000 et seg.). SacRT began operation of transit services in 1973, becoming the largest transit provider in the Sacramento Region. The SacRT service area includes the urbanized boundary of Sacramento County. SacRT currently provides transit service to the cities of Sacramento, Citrus Heights, Elk Grove, Folsom, and Rancho Cordova. Table 2.1 summarizes SacRT's history and important dates for major operational accomplishments.

Table 2.1 Sacramento's Transit History and Important Dates

Mid -1800's	Sacramento's first public transit began. By the 1870's horse-drawn streetcars ran on tracks in dirt streets.
Late 1800's/ Early 1900's	The horse-car system converted to electric battery cars (1889), which were replaced over the next two years by the overhead wire trolley system. By the late nineteen-teens, the local bus had arrived, used primarily as a feeder to the streetcar lines.
1906-1943	Pacific Gas and Electric operates Railway Streetcar System.
1943-1955	Sacramento City Lines operates streetcars and buses.
1955-1973	Sacramento Transit Authority assumes management of system.

Apr 1973	Sacramento Regional Transit District assumes operations of transit service in the region.			
1973	Completed new maintenance facility at 29 th and N streets and purchased 103 new buses			
1987	Completed first 18.3 miles of light rail linking the Northeast Corridor (to Watt/I-80 station of the Blue Line) and the Folsom Corridor (to Butterfield station of the Gold Line) with Downtown Sacramento including 28 stations			
1992	RT entered into a service agreement with Paratransit Incorporated to provide paratransit service.			
1993	Built Compressed Natural Gas (CNG) fueling facility and introduced CNG bus system			
1994	Added 39 th and 48 th Street stations to light rail line.			
Sep 1998	First expansion of light rail to Mather Field/Mills Station (Gold Line)			
Sep 2000	Introduction of Neighborhood Ride shuttle service with route deviation			
Sep 2003 Opening of 6.3-mile South Line Light Rail Phase 1 (Blue Line) including seven new stations				
2004	Entire 40-foot bus system uses CNG fuel.			
Jun 2004	Gold Line expansion from Mather Field/Mills Station to the Sunrise Boulevard Station including three new stations			
2005	Purchased property at McClellan Business Park to house Bus Maintenance Facility II and moved Community Bus Service to McClellan			
Oct 2005	Gold Line 7.3-mile extension to Folsom including four new stations			
Dec 2006	Gold Line .7-mile extension to Sacramento Valley Station			
Jun 2009	Rancho Cordo <i>Van</i> shuttle begins.			
Nov 2011	Groundbreaking for South Line Light Rail Phase 2 (Blue Line)			
Jan 2012	Added 8 th /H Street station to light rail line.			
March 2012	Began operation of North Natomas Flyer			
June 2012	Opening of Green Line to the River District 1.1-mile light rail line			
Oct 2012	Implemented CityRide Dial-A-Ride service in the City of Citrus Heights			
Feb 2013	McClellan CNG facility opening			
Aug 2015	Blue Line 4.6-mile extension to Cosumnes River College, including three new stations			

Oct 2016	Golden One Center Grand Opening			
Feb 2018	Implemented SmaRT Ride microtransit service			
Jan 2019	City of Folsom and City of Citrus Heights annexations			
Feb 2019	Began Folsom Stage Line operations			
Jul 2019	Elk Grove contract operations			
Sep 2019	SacRT Forward new bus network			
Sept 2019	RydeFree Program			
Jan 2020	Began operation of Airport Bus Service			
Mar 2020	COVID-19 pandemic service reductions			
May 2020	Implemented Causeway Connection service, in partnership with UC Davis and Yolobus			
Jun 2020	SacRT Go In-House Paratransit			
Sep 2020	Restored service to pre-pandemic service levels			
Jul 2021	City of Elk Grove annexation			

2.3 Governance

SacRT is governed by an eleven-member Board of Directors comprised of elected officials representing the local jurisdictions within SacRT's service area. In 2003 and 2004, California Assembly Bills 1717 and 466 added positions to the Board to recognize new cities desiring to annex into the district. The bills also established regional membership on the board for cities that only contract for transit services from SacRT and have not annexed into the District. In 2007, Assembly Bill 2137 provided a new weighted voting system for Board members based upon their type of membership and the financial contribution made by each entity to SacRT. Since the 2014 update, the cities of Citrus Heights, Folsom and Elk Grove have annexed into the District, making 11 directors appointed by annexed jurisdictions, called "member entities," including the County of Sacramento and cities of Sacramento, Citrus Heights, Folsom, Elk Grove and Rancho Cordova. In January 2022, Assembly Bill 1196 changed the voting system of the Board from the weighted voting to a one member, one vote system.

2.4 Organizational Structure

SacRT is managed by a General Manager/Chief Executive Officer who reports to the Board of Directors and oversees seven divisions. The Executive Management Team is comprised of the head of each organizational division and the General Counsel. SacRT currently employs a work

force of over 1,200 employees, including operators and support personnel. Over three quarters of the workforce is dedicated to operations and maintenance of the bus and light rail systems. Figure 2.1 shows SacRT's organizational chart.

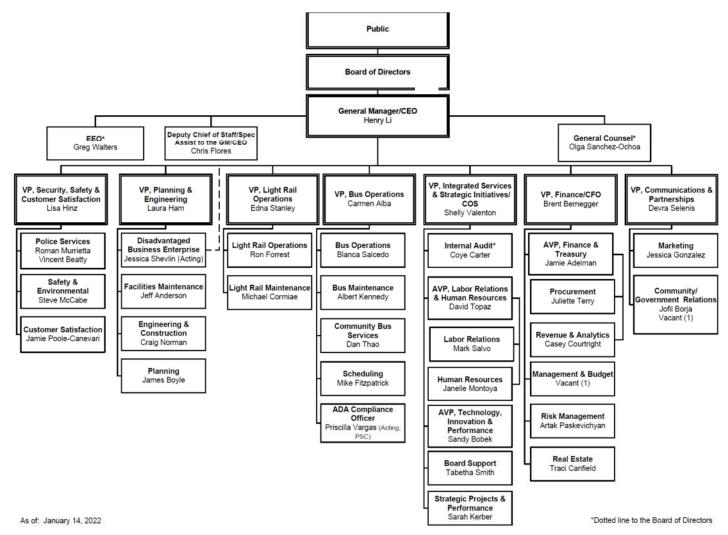


Figure 2.1 Sacramento Regional Transit District Organizational Structure

Source: Sacramento Regional Transit District

Division of Human Resources, January 2022

2.5 Transit Services

SacRT provides over 1.3 million people with access to bus and light rail service. The service covers most of the urbanized portions of Sacramento County in an area of 397 square miles. In addition, SacRT provides complementary paratransit service to eligible members of the disabled community. Table 2.2 highlights facts and characteristics about the system.

Table 2.2 District Facts and Operating Characteristics

Bus	Service FY19	Light Rail Service FY19		ght Rail Service FY19
Power	Compressed natural gas (CNG), Diesel, Gasoline		Power	Electrical
Routes	70		Miles	44.9
Schedule	4:41 am to 11:38 pm daily		Schedule	3:49 am to 12:59 am daily
Stops	3,100+		Stations	52
Vehicles	192 - 40' CNG Buses 27 – Shuttle vans		Vehicles	88
Annual Ridership	9.4 million		Annual Ridership	10.0 million

Entire System F	/2019
-----------------	--------------

	Fare Recovery Ratio	16.5%	
	Annual Ridership	19.4 million	
Paratrans	sit Service FY19	Passenger Am	enities/ Customer Service FY2020
Passenger Trips Provided	286,939	Transfer Centers	32
Annual Vehicle Revenue Miles	3.4 million	Park and Ride Lots	22
Vehicles	112	Annual Customer Service Calls	170,806

Source: Sacramento Regional Transit District, FY2019 Budget

2.5.1 Bus Transit Service

As of January 2022, SacRT owns a revenue fleet of 263 buses and operates 81 bus routes with 2,500 active bus stops. Of these routes, 49 are regular routes, 12 are peak-only expresses, 16 are supplemental peak services, and 4 are Community Bus Service (CBS) routes (three of which are peak-only express routes). Most regular routes operate out of the Downtown garage, and CBS routes operate out of McClellan Business Park.

Prior to February 2018, CBS operated a demand-response service called CityRide, for the City of Citrus Heights. In February 2018, SacRT replaced CityRide with a new microtransit service called SmaRT Ride. SmaRT Ride microtransit service is like other ride-share services where customers can use a smartphone app to request a ride that will pick up and drop off passengers

within the service boundaries. The demand for microtransit service has grown beyond the City of Citrus Heights, and now operates in nine different service areas, referred to as "SmaRT Ride zones".

Passenger amenities include 32 transit centers, and 332 bus shelters (12% of all bus stops). All buses are accessible to persons with disabilities either by being low-floor vehicles or by using lifts. On the next two pages is the system map (Figure 2.2) along with a detailed map of the Central City area (Figure 2.3).

2.5.2 Light Rail Transit Service

SacRT operates three light rail lines (the Gold Line, the Blue Line, and the Green Line) totaling 44.9 miles in length. The three lines operate on four corridors radiating from the Downtown Sacramento area. The Gold Line operates from the City of Folsom, paralleling US 50, terminating in Downtown Sacramento. The Blue Line operates from the northeast corridor, originating at the Watt Avenue/I-80 station, to the South Sacramento corridor, paralleling Highway 99, terminating at the Cosumnes River College station. The Green Line operates from Richards Boulevard south on 7th Avenue terminating in Downtown Sacramento. The light rail system is illustrated in Figures 2.2 and 2.3.

Rail service is accessible to persons with disabilities through utilization of mini-high platforms or lifts. The light rail station at Watt Avenue/I-80 is equipped with two elevators to provide access between the rail station located on the lower level, and bus stops located on the upper level. Passenger facilities include 52 light rail stations and 22 park-and-ride lots. In January 2010, SacRT launched a Park-Pay-Ride program that required a \$1.00 per day fee to park in three of the park-and-ride lots. Since then, SacRT had implemented the same parking fee at all of the park-and-ride lots, until the program was eliminated in March 2019 in an effort to build ridership.

2.5.3 Contracted Shuttle Service

SacRT operates two services on a contract basis to provide commuter service and connectivity to light rail. The "Rancho CordoVan" service is designed, funded, and marketed as a service by the City of Rancho Cordova. The Rancho CordoVan service provide shuttle routes from three large communities in Rancho Cordova to the Zinfandel light rail station. The Jibe service (formerly known as the Natomas Flyer service) provides four shuttle routes connecting North Natomas to Downtown Sacramento. The Jibe is also funded by the North Natomas Transportation Management Association (NNTMA). As of January 2021, the NNTMA temporarily suspended Jibe service due to continued stay-at-home efforts related to the COVID-19 pandemic.

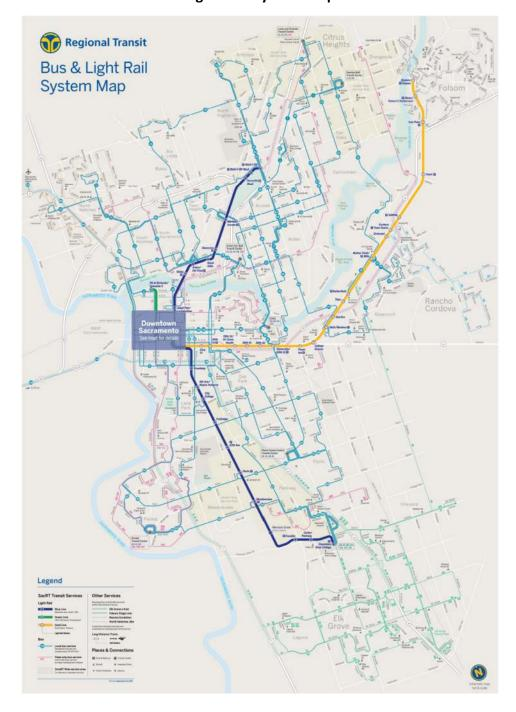


Figure 2.2 System Map

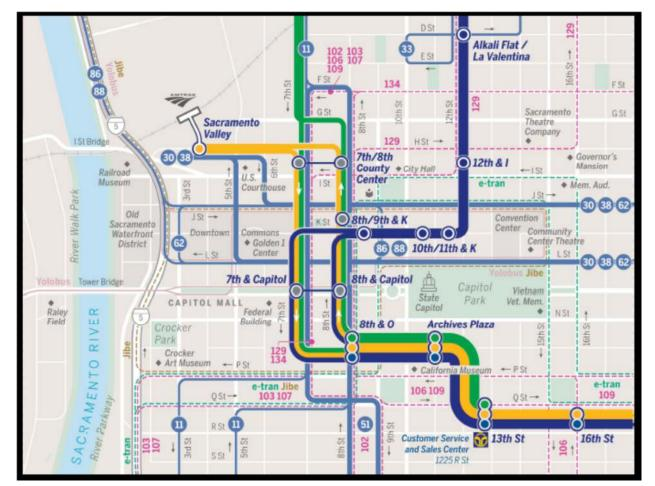


Figure 2.3 Central City Map

2.5.4 Microtransit Service (On-Demand)

In February 2018, SacRT implemented a new microtransit service, called SmaRT Ride. SmaRT Ride operates similarly to the prior demand-response service (CityRide), by using an app-based technology to request and book transit trips through a software scheduling program. The service began with a six-month pilot, offering curb-to-curb service for passengers within the City of Citrus Heights. With the success of the original pilot program in Citrus Heights, SmaRT Ride has expanded to eight additional zones, offering corner-to-corner service in Franklin-South Sacramento, Florin-Gerber, Rancho Cordova, Downtown-Midtown-East Sacramento, Arden-Carmichael, Folsom, Natomas-North Sacramento, and Elk Grove. SacRT's microtransit service is currently funded through the Sacramento Transportation Association (STA).

2.5.5 Complementary Paratransit Service

Paratransit service is a specialized form of transportation provided for persons with disabilities who are unable to use regular bus and light rail service. The Americans with Disabilities Act (ADA) requires SacRT to provide paratransit service, comparable in terms of hours of service and within 3/4 mile of fixed-route service, to patrons who are physically or mentally unable to use the fixed-route system. Until June 2020, all SacRT Complementary Paratransit service had been provided by Paratransit, Inc., the Consolidated Transportation Service Agency for the Sacramento urbanized area. In June 2020, SacRT ended its agreement with Paratransit, Inc. and began operating its complementary paratransit service in-house, which is now referred to as SacRT GO.

2.5.6 Capitol Corridor Intercity Rail Service

The Capitol Corridor intercity rail service is governed by the Capitol Corridor Joint Powers Authority (CCJPA), which consists of two representatives from each of the eight Northern California counties along the 170-mile corridor between Auburn and San Jose. Representing Sacramento County, SacRT has two representatives on the Board. The CCJPA stipulates that service be funded through State funds and fare revenues and not through member agencies. Capitol Corridor services are developed with input from the riders, private and public sector stakeholders, along with the partners who help deliver the Capitol Corridor service, including Amtrak, the Union Pacific Railroad, Caltrans, and the various agencies and communities that make up the Capitol Corridor.

2.6 Transit Security Program

SacRT has made a significant commitment to improve passenger safety and security and continually monitors security measures to ensure their effectiveness. SacRT has a contracted Police Services Department composed of Sacramento City police officers and Sacramento County sheriff's deputies. These officers respond to law enforcement problems and emergencies on buses, light rail vehicles, and at light rail stations throughout the day, seven days a week. Police officers support SacRT's Transit Officers and Transit Ambassadors by citing individuals for fare and other violations of transit system regulations. SacRT provides security guards on trains and at stations and enforces a Paid Fare Zone at every light rail station. SacRT has increased monitoring of the transit system using technology with over 1,000 live-feed cameras monitored 24/7 in real-time from SacRT's Security Operations Center. Additionally, SacRT implemented new technology with the Alert SacRT safety and security reporting app, and the installation of a public address (PA) system to address nuisance behavior at all light rail stations, ensuring rapid and thorough action by the SacRT Police Services team.

2.7 Fare Structure

SacRT's tickets and passes can be broken into four categories based upon duration:

Table 2.3 Fare Payment Methods

Fare Type	Regular Price	Percent of Ridership
Single Ride	\$2.50	24%
Daily Pass	\$7.00	31%
Monthly/Semi-Monthly Pass	\$100.00/\$50.00	21%
Special Passes/Other ¹	-	24%

Source: 2019 Fare Survey, Sacramento Regional Transit District Planning Department.

The Federal Transit Administration requires transit operators receiving federal assistance to provide a discount of at least 50 percent to seniors (age 62 and older, or anyone possessing a Medicare card) and disabled persons. SacRT also provides a 50 percent discount to students ages 5-18, many of which are eligible for free transit passes through SacRT's Ryde Free Program depending on the school district.

To board at the discount rate, customers are required to show either a high school student ID card with a Ryde Free sticker, a Medicare card, or a permanent photo ID issued by SacRT, which proves their eligibility. A breakdown of full price, discount, and other special passes is provided in Table 2.4.

Table 2.4 Use of Discount Fares

Price Category	Percent of Ridership
Full Price	46%
Discount (50%)	30%
Special Passes/Other	24%

Source: 2019 Fare Survey, Sacramento Regional Transit District Planning Department.

¹ Includes college passes and several non-paying categories of passengers including children under age five, , persons on general assistance, SacRT employees, SacRT operators deadheading to their routes and fare evaders. Descriptions of Special Passes and non-paying passengers are covered in a later section of this document.

The light rail system uses a proof-of-payment system at all light rail stations. Passengers are inspected randomly for valid fares by Transit Officers and Ambassadors who patrol the trains and stations. Light rail stations are considered a Paid Fare Zone, which means that all patrons at a station must have valid fare or be purchasing valid fare at one of the fare vending machines.

2.7.1 Payment Methods & Electronic Media

Fares can be paid with cash, monthly and/or daily passes, prepaid tickets, or by using SacRT's electronic fare media, such as the Connect Card smart card, or the Zip Pass mobile app. Only exact cash fare is accepted on the bus system. Only daily passes are issued by bus operators on board buses. All light rail stations have fare vending machines that accept cash, credit/debit cards and make change. Fare vending machines sell not only time-stamped single ride tickets and date-stamped daily passes, but also monthly and semi-monthly passes. Approximately 27.3% of SacRT's fare revenue comes from cash paying customers.

In 2016, the Sacramento Area Council of Governments (SACOG) completed the universal fare card system for the region's transit operators, known as the Connect Card. The Connect Card is a contactless, reloadable card that can be debited via "tapping" the card onto a card reader. Connect Cards are obtained at SacRT's Customer Service Center and participating retail outlets, and cards must be registered and loaded with funds online. The objectives of the Connect Card program are to simplify the fare structure throughout the region, provide more accurate and precise data for transfer agreements, have the potential to enable distance-based fares, and reduce counterfeiting. The Connect Card system was fully launched in 2016.

SacRT also offers electronic fares through our mobile ticketing application, ZipPass. ZipPass customers can download the app in either the Apple or Google Play stores for free. All SacRT's fare media products are available in the application. In FY21, approximately 10% of SacRT's total fare revenue was brought in through ZipPass. This is expected to grow significantly in the future with the recent onboarding of Los Rios Community College students to the app for the Spring 2022 semester.

Paper based pre-paid fare media can still be purchased at SacRT's Customer Service Center at 1225 R Street (13th Street Light Rail Station). However, please contact Customer Service (916-321-BUSS) prior to arriving if you wish to purchase paper fares as some products have been transitioned to electronic only (full fare monthly pass for example) at the Customer Service Sales Center.

2.7.2 Special Passes

As shown above in Table 2.4, roughly a quarter of SacRT's boarding passengers use a special pass of some kind or do not pay a fare when boarding a vehicle. Table 2.5 provides a breakdown of ridership among the special pass types.

Table 2.5 Special Passes and Non-Paying Passengers

Pass Type	Percent of Ridership
Los Rios	6%
DHA Pass	4%
CSUS OneCard	4%
Child (under age 5)	1%
Fare Evasion ²	3%
Transfer	3%
Other/Unknown	1%
Total	23%

Source: 2019 Fare Survey, Sacramento Regional Transit District Planning Department.

SacRT has pass programs with both the Los Rios Community College District (since 2004) and Sacramento State (since 1991) where students' ID cards are honored as unlimited-ride transit passes. Both pass programs are funded by a small fee assessed upon all students.

The Sacramento County Department of Human Assistance (DHA) pass (launched in 1991) is a permanent ID card with a monthly sticker that provides unlimited rides. Stickers are purchased by the County and distributed to persons on general assistance.

Fares on SacRT Go paratransit service are \$5.00 for a one-way ride and have historically been double the base fare to ride the fixed-route system. A 60-ride monthly pass is also available and

² The fare evasion rate in Table 2.5 represents the ratio of fare evaders to total SacRT boarding passengers, which is estimated from the annual passenger fare survey. This should not be confused with the citation rate of passengers inspected by Transit Officers reported to the RT Board in the monthly Key Performance Report.

is completely electronic and handled by SacRT GO dispatching software. Reservation Specialists have access to verify a rider's monthly pass when booking ADA paratransit trips.

Two other incentive discount passes are offered to field trips classes and jurors (described in more detail in Chapter 6).

2.7.3 Transfer Agreements

SacRT reinstated paper transfer slips as a type of media in 2018 as a ridership building initiative. SacRT also has in place agreements with neighboring operators to honor multi- and unlimited ride pass types and to reimburse one another for fare revenue that would have been collected from the boarding passenger.

2.8 Current Revenue Fleet

As of January 2021, the bus fleet consists of 197 standard buses, including 191 40-foot compressed natural gas (CNG) powered buses, and six 42.5-foot battery-electric buses. The fleet also consists of 66 smaller vehicles (12 to 30 seated passengers) for the CBS, Folsom, and SmaRT Ride services. This totals 263 buses. The CNG buses are standard 33- to 38-seat, two-door, 40 to 42.5-foot transit buses, all of which are ADA-compliant, with low-floors, wheelchair ramps, securement mounts, and an automatic stop announcement system. Peak service (as of January 2021) requires 144 large buses in the morning with a midday base of 139 buses in service.³ The peak vehicle requirement for CBS (as of January 2021) is 15 vehicles, with 10 vehicles in service during the midday. The peak vehicle requirement for Folsom service (as of January 2021) is six vehicles, with eight vehicles in service during the midday. For Folsom service, the number of vehicles during the midday exceeds the number of vehicles during peak periods because it also includes vehicles used for Folsom's dial-a-ride service. Dial-a-ride services, such as SmaRT Ride and SacRT GO do not have peak vehicle requirements, as the number of vehicles needed varies due to ridership demand.

The light rail fleet consists of 36 Siemens-Duewag cars, 40 Construcciones y Auxiliar de Ferrocarriles, S.A. (CAF) cars, and 21 Urban Transportation Development Corporation (UTDC) cars. The Siemens-Duewag and CAF cars were designed to operate together in mixed consists. A mixed consist is up to four light rail vehicles coupled to form a train using both CAF and Siemens-Duewag cars. The Blue Line operates with eight trains using 32 cars at peak and 16 cars at base. The Gold Line operates with eight trains using 32 cars at peak with 16 cars at base. The Green Line operates with one train and one car.

³ During the summer, when SacRT's supplemental routes do not operate, morning peak-vehicle requirement is reduced.

The UTDC couplers are a different height than the other vehicles and cannot be coupled with either the Siemens-Duewag or the CAF cars; therefore, they will always be operated in homogenous consists. The UTDC cars operate in a maximum of three-car consists to fit within the platform length at light rail stops.

2.9 Transit Centers

Transit centers are used to board or transfer between transit vehicles, often serving to collect or distribute passengers from local routes to trunk and light rail lines. SacRT has seven bus transit centers: American River College, Arden Fair Mall, California State University-Sacramento, Florin Towne Center, Louis/Orlando, Pocket, and Sunrise Mall. In addition, 29 light rail stations connect directly to bus routes. Intercity trains, regional rail, taxis, light rail, and buses meet at Sacramento Valley Station. Future planning will assess the existing transit centers within the SacRT system to respond to changing operations, to consider their expansion, and/or to identify new or changed locations to maximize system productivity.

In 2019, SacRT sold its property adjacent to the University/65th Street light rail station to allow for the building of a transit-oriented development (TOD) next to the light rail station. The TOD project, called the "65th East" project includes student housing and the reconstruction and modernization of bus stops.

SacRT and SMUD are working with a third-party developer/contractor to install a third party public electrical vehicle charging system. The system will consist of a main electrical distribution system that will feed 10 chargers for public charging. The charging system will be in the southwest corner of the Power Inn Station parking lot.

2.10 Facilities

SacRT operates five maintenance and operations facilities – one for buses at 29th and N Streets, one for buses at McClellan Business Park, one for the light rail system at 2700 Academy Way in North Sacramento, and one for Folsom buses at Hazel light rail station. SacRT also leases space at a facility located at 2801 Florin Road to operate a portion of SacRT's paratransit service.

SacRT's main bus maintenance facility at 29th and N Streets was originally designed for about 200 buses on approximately nine acres. SacRT purchased a second facility in 2005 at McClellan Business Park which is used for CBS operations and as a second bus maintenance facility. This facility also includes SacRT's second CNG fueling system and is open to other CNG vehicle operators in the region. This facility accommodates approximately 270 buses when fully built out. This will ultimately give SacRT a total maintenance capacity for 470 buses, including large capacity and/or articulated buses for future Hi-bus transit programs.

The Metro (light rail) Maintenance Facility consists of a running repair and maintenance facility, a heavy repair facility, a wayside maintenance shop, and storage track for 104 vehicles. The running repair and maintenance facility is used for basic vehicle repair and preventive maintenance. The heavy repair facility is used for major component rebuilding, upgrades, retrofits, and all light rail truck work. The wayside maintenance facility services all track, traction power, grade crossing, and signaling systems for the entire light rail system. Additional railcar storage is present at 13th Street, Sunrise, Meadowview, Watt/I-80, and Sacramento Valley Stations.

One Folsom fixed bus route operates from Hazel Avenue light rail station, and SacRT GO paratransit service operates from the leased facility on Florin Road; both locations are used for dispatching purposes only. These two additional dispatch centers do not include vehicle maintenance capabilities.

3.0 SERVICE PLANNING AND EVALUATION

3.1 Goals, Objectives, and Key Performance Indicators (KPIs)

SacRT has several planning documents that provide direction for the Short-Range Transit Plan (SRTP) goals, objectives, and service performance assessment, which include the current long-range planning document referred to as the TransitAction Plan, the SacRT Forward Project, the 2021-2025 Strategic Plan, and the High Capacity/Bus Rapid Transit (BRT) Plan.

3.2 TransitAction Plan

The *TransitAction Plan*, adopted in August 2009, establishes a long-range vision for SacRT's system. The vision expands transit mobility and accessibility to the population by 2035. Objectives of the *TransitAction Plan* include provision of a safe and secure system, an efficient and cost-effective system, a system integrated with land use policies, a fully accessible system that maximizes passenger convenience, and provides a community amenity that reduces impact on the environment and supports economic growth. The complete plan can be found on the SacRT Web site at www.sacrt.com.

SacRT is preparing to update the long-range transit plan in FY2022 to be better aligned with the current environment and regional goals. Since the long-range transit plan *TransitAction* was adopted in 2009, the region has experienced tremendous change, particularly in the last two years with the SacRT Forward project bringing forth a newly redesigned bus network, and the COVID-19 pandemic that heavily impacted transit ridership. Both events have changed transit and how the SacRT agency operates. With the adoption of the short-range transit plan, SacRT will continue moving forward with work on updating the long-range transit plan to modernize the goals and visions of the agency.

3.3 Strategic Plan

SacRT acts as Sacramento's focal point for multi-modal transit development and strategic planning. Adopted by the Board of Directors in October 2020, the SacRT *Strategic Plan 2021-2025* serves as a blueprint for operational excellence. The plan represents strategic initiatives outlining the highest priority projects that teams and individuals within the agency will work on over the 2021-2025 fiscal years. The complete Strategic Plan document can be found on SacRT's website at www.sacrt.com.

SacRT strives to balance the delivery of a high-quality customer experience with value to taxpayers, and the Strategic Plan offers a platform from which the agency will take aim at these high-level aspirations. The plan focuses on four guiding pillars which include Customer Satisfaction, Operational Excellence, Community Value, and Employee Engagement. The plan

shapes the way SacRT will implement its long-range transportation plan and defines SacRT's Vision, Mission, and Values, which is represented in Figure 3.1.

SacRT has developed six core values to guide the entire organization in supporting regional goals, including:

- Collaboration
- Respect
- Trust
- Diversity
- Innovation
- Excellence

3.3.1 Performance Metrics & Scorecard

The 2021-2025 Strategic Plan introduces the SacRT performance scorecard, which is comprised of quarterly metrics used to actively report to the Board, to customers, and to the community how well the agency is performing in efforts to achieve the plan's goals. Performance in operational areas will be measured over the course of the year with a quarterly performance scorecard (see Appendix A for information on performance metrics). In addition to SacRT's already established Key Performance Indicators (KPI) and vital statistics process, a new set of metrics have been developed to measure performance according to each of the four guiding pillars within the plan. They include not only ridership, efficiency, revenue, and cost-related goals, but also goals for customer satisfaction, and community and employee involvement.

Figure 3.1 SacRT's Mission, Vision, and Values

Sacramento Regional Transit

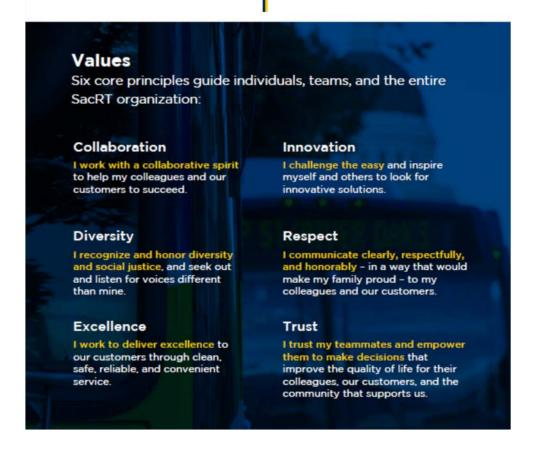


Mission

Moving you where you want to go, when you want to go.

Vision

A leader in providing mobility options for our community.



3.4 SacRT Forward

In 2019, SacRT underwent a bus network redesign project, henceforth referred to as "SacRT Forward", which took a blank slate approach to redesigning a bus network that meets the current needs and demands of riders in the Sacramento region. SacRT's route structure was designed 30 years ago with a radial network focused on downtown Sacramento. Land uses, travel patterns and economic centers have grown and changed through the years making the current route

structure antiquated. While downtown Sacramento continues to play an important role, it was time for many of the other changes to be considered to best serve the region with transit. As part of this project, SacRT undertook a series of tasks aimed at analyzing and providing a comprehensive understanding of the existing SacRT transit system and travel demands for the market it serves, providing the basis for new service recommendations. SacRT Forward implemented a more consistent seven-day network, increased frequency on nearly all routes, increased service levels on weekends, and altered coverage in some areas, which may now be supplemented by microtransit service (SmaRT Ride).

The main goal of SacRT Forward was to rebuild ridership by developing a new bus network that would accommodate the changing travel demands in the region. Staff recommendations included the elimination of under-performing routes, major changes to some existing routes, and the creation of new routes along with the increase of frequencies on higher performing routes. Public involvement was an important component in developing the final service recommendations and was conducted in three phases over an 18-month period, from August 2017 to February 2019. Thousands of outreach materials were distributed, a multitude of public workshops and meetings were held, and hundreds of comments were received by members of the public.

3.4.1 SacRT Forward Principles

Through the SacRT Forward project, several key themes were considered for redesigning the new bus transit network. These included:

- More consistent network (7 days a week)
- Network that complements new 15-minute weekend light rail service
- Major reduction in hourly routes
- Better weekend service
- New and improved schedules
- Better reliability
- Equitable
- Network that can be built upon

The SacRT Forward Bus Network was adopted by the SacRT Board in February 2019 and was implemented in September 2019. Appendix B includes a summary of the route changes from SacRT Forward.

3.5 High-Capacity Bus/Bus Rapid Transit Study

In accordance with the District's long-range transit plan and continuing the work of the SacRT Forward project, SacRT is assessing opportunities for high-capacity bus/bus rapid transit (BRT) service along five congested corridors in the Sacramento region, including:

- Stockton Boulevard
- Florin Road
- Sunrise Boulevard
- Arden Way
- Watt Avenue

BRT service is faster and more reliable service that is useful to more people for travel to work, school and to meet their daily needs. Public workshops and online surveys were held in winter 2020 to share strategies (such as bus-only lanes, signal priority and station amenities) and to understand priorities for improving speed, reliability, and user experience.

The SacRT Board adopted the High-Capacity Bus Study in April 2021. Staff now prepares to seek funding for environmental, design and construction work to improve the five corridors for future enhanced bus service.

3.6 Service Planning

The SacRT Planning Department is responsible for developing and maintaining an efficient route system, responsive to customer travel needs. Service planning consists of ridership data analysis, reporting service statistics, forecasting ridership, cost, and fare revenue, evaluation of existing bus and light rail routes according to service standards, and development of route changes and new routes. SacRT's Planning Department also responds to complaints and requests for service from members of the public and assists in community outreach and other related activities to meet SacRT's legal requirements relative to an equitable and cost-efficient route system, as well as to improve the transit route system.

The service planning process provides the framework for a coordinated and comprehensive review of existing and proposed service, as well as increased opportunities for community involvement in service development. At the same time, it ensures that operating efficiency and cost-effectiveness will be maintained.

SacRT's major performance and reporting requirements are varied and include:

• California's Transportation Development Act (TDA); requires SacRT to maintain a 23 percent ratio of fare revenue with Local Measure A supplement.

- Periodic performance audits, required by the California Public Utilities Commission (CPUC) and TDA; examine SacRT's cost per passenger, cost per revenue hour, boardings per revenue hour, boardings per revenue mile and revenue hours per employee.
- Federal Transit Administration (FTA) National Transit Database; requires SacRT to report annual boardings and passenger miles to receive Section 5307 formula funding; and

Ridership data analysis activities are also needed as input or supporting documentation for:

- SacRT's Financial Forecast Model and Cost-Allocation Model.
- Federal Title VI of the Civil Rights Act of 1964 reports and updates.
- Invoices relating to service, fare, and transfer agreements.
- Grant applications and performance audits.
- Analysis of the fare structure and fare agreements.
- Traffic studies, regional modeling, and system expansion studies; and
- Other ad-hoc reporting needs.

3.6.1 Service Standards

SacRT's Service Standards policy serves as a guide for staff and stakeholders to provide quality service to all customers regardless of race, color, national origin, or income. The document establishes service standards and related policies for SacRT's fixed-route transit service, and satisfies Title VI of the Civil Rights Act of 1964, which helps to assure that SacRT's services are provided in a non-discriminatory manner.

The Federal Transit Administration (FTA) requires SacRT to establish the following four service standards and two service policies:

- Vehicle Loading Standards
- Productivity Standards
- On-Time Performance Standards
- Service Area Coverage Standards
- Vehicle Assignment Policy
- Transit Amenity Distribution Policy

Service standards are monitored every three years in SacRT's Title VI Program update. SacRT also monitors productivity and on-time performance quarterly, as a part of the Strategic Plan's performance scorecard metrics.

The Sacramento region has seen a tremendous change since SacRT's service standards were established in 2013, primarily due to the COVID-19 pandemic. Just over the last 12 months, SacRT has seen a giant shift in transit ridership and travel patterns which greatly impacts service operations. As such, SacRT will be updating its service standards with new thresholds that will properly measure current service.

3.6.2 Service Reliability and On-Time Performance

The on-time performance of SacRT's system is of the utmost importance to its passengers. If buses and trains do not operate on schedule, many people will choose not to use them. Reliable service is one key to customer satisfaction and SacRT strives to provide on-time service.

On-time performance for SacRT's bus system is measured at time points. A bus is considered ontime if it leaves its time point between 0 and 5 minutes late. For the last time point on each trip, the arrival time is used instead of the leave time. SacRT's target is for the bus system to be 85 percent on-time or better. On-time performance for SacRT's light rail system is measured at the starting point of each trip. Trains are considered on-time if they depart 0 to 5 minutes late. SacRT's target is for the light rail system to be 97 percent on-time or better.

Prior to the COVID-19 pandemic, on-time performance averages had dipped as low as 72 percent for bus service, and as low as 95 percent for light rail service. Over the last 12 months, SacRT has seen on-time performance averages improve, due to fewer boardings and decreased congestion on the roadways.

3.6.3 Service Change and Fare Structure Change Process

SacRT's service change and fare change policies satisfy Title VI of the Civil Rights Act of 1964, Executive Order 12898, and related federal civil rights laws, which help ensure that SacRT's services are provided in a non-discriminatory manner, specifically with regards to minority populations and low-income populations. The service change policy also provides guidelines for meeting the requirements of the California Environmental Quality Act (CEQA) as they relate to service changes. In total, the service change process takes approximately six to nine months when significant changes are made, with the following stages (some of which overlap with one another):

Figure 3.2 Service Change Process

Stage Plan Development	<u>Duration</u> 2-3 months	Consists of Ridership analysis; schedule analysis; field investigation; review of customer inquiries and other public participation; cost estimation; and ridership and revenue forecasting
Board Approval	2-3 months	Drafting staff reports, Board resolutions and supporting exhibits; setting and holding public hearings; and presenting to SacRT Board, Mobility Advisory Council, and other committees
Schedule Preparation	3-4 months	Timing routes; vehicle scheduling (blocking); driver scheduling (run cutting); verifying union contract compliance; and proofing schedules
Implementation	1-2 months	Operator bidding and training; updating bus stops, signs, maps, Web page and stop announcement databases; and preparing press releases, newsletters, and other notifications

Source: Sacramento Regional Transit District, Planning Department, 2021

SacRT categorizes service changes as either minor or major according to their size and likely impact. Minor service changes can be authorized by SacRT's General Manager/CEO and does not require Board approval. Major service changes require a public hearing, a Title VI equity analysis, and approval by the SacRT Board.

3.6.4 Public Engagement

All SacRT Board meetings are open to the public and members of the public are allotted time to speak before the Board of Directors. Per California's Brown Act requirements, all meeting times and locations are posted at least 72 hours prior to the meeting at the SacRT Administrative Office at 1400 29th Street (24 hours in the case of special or emergency meetings). Public hearings are required to be advertised in at least one newspaper of general circulation and in local minority papers if time permits at least ten days prior to the public hearing. SacRT customarily issues press releases to major news outlets, and conducts social media blasts on the agency's Facebook, Twitter, and Instagram pages to notify the public of proposed service changes.

Transit patrons are notified of proposed service changes via the SacRT Web site (<u>www.sacrt.com</u>) and social media outlets, mini-posters displayed in buses and light rail trains, the monthly *Next Stop News* customer newsletter and typically A-frame signs at major light rail stations or affected bus stops.

Service and fare change proposals are also typically accompanied by meetings and communication with elected officials and other stakeholder organizations, especially neighboring transit operators and Transportation Management Associations (TMA). Community workshops may also be held as applicable. SacRT's Mobility Advisory Council, which typically meets monthly, provides a regular forum for representatives of the senior and disabled communities to review

and comment on proposed changes.

Major service and fare changes require an accompanying Title VI analysis⁴ with demographic and service profile maps and charts, which is prepared by Service Planning staff and approved by the SacRT Board. It is then filed with the FTA, which determines whether the proposal disproportionately affects disadvantaged communities.

Typically, bus service changes are determined to have no significant environmental impacts and are exempt from the California Environmental Quality Act (CEQA). In some cases, staff may determine an environmental assessment is necessary, in which case the appropriate environmental document is prepared, approved by the SacRT Board, and filed with Sacramento County.

Service changes may be generated by public comments and requests. SacRT's Customer Advocacy Department receives Passenger Service Reports from customers requesting service improvements as well as new service. Customers, public transportation advocates, and community leaders call, write, or email staff, management, or Board members directly as well. All requests of this nature are forwarded to the Planning Department for investigation, action, and preparation of a response.

In addition, the Sacramento Area Council of Governments (SACOG) Board of Directors annually solicits the public for unmet transit needs within SacRT's boundaries through a public hearing process. This process is required by TDA⁵. Both the SRTP and the Capital Improvement Plan (CIP) are developed with consideration of the unmet transit needs identified by the public. SACOG has most recently completed its 2021-2022 cycle findings and held its annual unmet transit needs public hearing for the 2022-2023 cycle. Based on SACOG's findings, there were unmet transit needs found during both years within SacRT's jurisdiction; two of which were reasonable to meet. See Appendix C for a summary of the findings.

Complaints and requests for service are investigated by Planning Department staff. Minor, costneutral adjustments can occasionally be made, taking affect within three months. In recent years, Sac RT has been able to add frequency by improving headways and increase spans of service both on weekdays and weekends with the SacRT Forward project.

3.6.5 Data Analysis

In addition to public comments, analysis of route productivity and performance is conducted to determine if routes are performing according to SacRT's performance standards as well as to be following Title VI requirements⁶. SacRT Planning staff works closely with SacRT Analytics staff to

⁴ FTA C-4702.1B 10/1/12

⁵ Sections 99238, 99238.5, 99401.5 and 99401.6 of the Public Utilities Code.

analyze and report ridership data and statistics. The main sources of ridership data and statistics are as follows:

Figure 3.3 Data Collection

<u>Source</u>	Mode(s)	<u>Description</u>
APCs	Bus, Light Rail	SacRT's full-size bus fleet and light rail vehicles are fully equipped with automatic passenger counters (APCs), which provide on/off/time/location data. Statistical reporting software processes the raw APC data for ridership analysis capabilities.
Farebox Machines (GFI)	Bus	SacRT's full-size bus fleet is fully equipped with electronic fareboxes, all of which have a numeric keypad with buttons corresponding to a fare payment type that the bus operator uses to count each boarding passenger. This provides trip-level ridership totals but does not provide stop-specific data.
Route Checks	All	SacRT is required to conduct periodic manual route checks on the entire system for benchmarking purposes. Route checks consist of a surveyor riding the route, recording all passengers on/off activity by stop. Trips to be surveyed are picked at random from a list of all trips in the schedule. Manual route checks are a requirement for benchmarking and validating APCs every three years.
Driver Counts	CBS	Drivers from the Community Bus Services (CBS) record total boardings per trip on a daily log sheet.
Connect Card / ZipPass	All	SacRT's electronic fare media provides fare statistics, as well as origin/destination information each time the card/pass is activated and used on the system. Passengers are required to tap their card, or show their mobile app upon boarding
Source: Sacra	mento Region	al Transit District, Planning and Analytics Departments, 2021.

Schedule data is pulled from the Trapeze/FX system and combined with the sources of ridership data to compute the official estimates and totals for each route and the entire system.

In addition to the day-to-day ridership collection activities, SacRT conducts several additional surveys and studies on a periodic basis as needed.

Typically, every spring, the Revenue and Analytics Department will conduct a passenger fare survey consisting of surveyors riding buses and trains and recording the fare payment method of all boarding passengers. This provides a more detailed breakdown of fare payment methods than the electronic farebox. It also provides a breakdown of fare payment methods on light rail, where there are no other sources of this information, apart from breakdowns of cash sales and ticket

validations made at light rail fare vending machines. For the 2019 fare survey, SacRT staff inspected 44,000 fares between April and July.

Approximately every five years, an on-board passenger survey is conducted to determine demographic ridership and travel patterns in accordance with Title VI requirements⁷. The on-board survey collects information on race, color, national origin, English proficiency, language spoken at home, household income, travel patterns among riders and fare usage by fare type. One of the key outputs of the on-board survey is origin-destination data for SacRT's passengers. The information is also used to develop demographic profiles comparing minority riders and non-minority riders and to conduct far equity analyses. The most recent on-board survey was conducted in spring 2020; however, SacRT was unable to complete the survey due to the COVID-19 pandemic and stay-at-home orders from the State. Since the survey results were impacted by the survey's short duration, SacRT plans to conduct a supplemental survey prior to the next deadline of 2025.

Data from the Finance Division is also used in ridership data collection and analysis. This includes cash totals from buses and light rail fare vending machines, sales data from the customer service center, vendors and outlets, and contract amounts and invoices.

Other data sources used by SacRT include census data, street networks, parcel maps, zoning maps and other geographical data, most of which is maintained and provided by SACOG to SacRT. The Planning Department also maintains Geographic Information System (GIS) files of all current bus routes and stops, and the light rail system as well as planned/proposed system extensions. In addition to GIS files, Planning staff uses Remix software to understand, plan, and collaborate on the current and future design of the transit system.

- 34 -

⁷ FTA C-4702.1B 10/1/12

4.0 OPERATING PLAN

4.1 Trends and Future Services

The last several years in SacRT history have been marked by a major light rail extension, a system-wide route optimization study, SacRT Forward, the implementation of microtransit on-demand bus service, and the disruptive impact of the COVID-19 pandemic and the challenges SacRT had to face as a public transit agency. Since the last SRTP, SacRT has also made several improvements to the fare structure and the community's ability to pay fares electronically with the introduction of a smartcard system, Connect Card, and a mobile fare payment application on smart phones. In March 2020, SacRT implemented service reductions when the pandemic forced stay-at-home orders; however, service was restored back to pre-COVID levels within several months. Since service has been restored, we have been experiencing a high number of cancellations due to ongoing staff shortages. Although transit ridership declined and travel patterns changed, SacRT continues to look for ways to serve the changing needs of the community. Moving forward, SacRT's strategic planning efforts and assessment of agency performance will help the agency recover from the impacts of the pandemic and move forward with improving its services. Nearterm service changes will focus on the reduction of use in commuter-based services and focus primarily on all day fixed-route service.

4.2 Current Bus Service

As of January 2022, SacRT is scheduled to operate 81 bus routes covering approximately a 400 square mile area. 59 routes operate out of the downtown garage, five routes operate out of the Community Bus Services (CBS) division located at McClellan Business Park, and one route operates out of the Hazel division located at the Hazel Avenue light rail station. Additionally, the 17 Elk Grove routes operate out of the Elk Grove corporation yard located off East Stockton Boulevard in Elk Grove, adjacent to Highway 99. On Saturdays, and Sundays/Holidays SacRT operates 28 total routes, all operated out of the downtown garage. These 28 routes, plus light rail, operate 365 days a year. Table 4.1 shows the number of bus routes by day.

Table 4.1 Number of Bus Routes by Day

Route Type	Number of Routes					
Noute Type	Weekday Saturday		Sunday/Holidays			
Local*	46	32	28			
Express/Peak	12	0	0			
CBS	4	0	0			
Folsom	3	0	0			
Supplemental	16	0	0			
Total	81	32	28			

^{*}Includes Elk Grove routes, Source: SacRT Scheduling Department, January 2022

4.2.1 Service Characteristics

Of SacRT's 64 scheduled routes almost 75 percent are scheduled to operate on 30-minute (or better) headways. Per SacRT Forward's recommendation to improve frequency and service spans, headways on most routes were improved, and service on all routes were expanded to weekends. Table 4.2 summarizes the headways for all-day routes.

Table 4.2 Bus Headways

	Number of Routes with Headways of						
Service Day	15 min	30 min	45 min	60 min	90 min		
Weekday/All- Day	3	24	1	8	1		
Saturday	1	12	10	8	2		
Sunday/Holiday	-	4	10	14	-		

Source: Sacramento Regional Transit Planning Department, January 2022 90-minute headway - Elk Grove routes; excludes supplemental/commuter routes

SacRT serves and maintains approximately 2,500 active bus stops throughout its service area and has an additional 1,500 stops that are currently inactive (not served by a bus route). SacRT also serves and maintains bus stops within the City of Elk Grove, and the City of Folsom.

4.2.2 Downtown Garage

SacRT operates 59 routes out of the downtown garage located at 28th and N Streets. The downtown fleet is made up entirely of standard 34- or 38-seat, two-door, 40-foot transit buses. All of these are ADA-compliant vehicles, with low-floors, wheelchair ramps and securement mounts and an automatic stop announcement system. Peak service requires 148 buses in the morning with a midday base of 123 buses in service.¹

4.2.3 Community Bus Service (CBS)

In 2004, the CBS Division was created to operate bus service on smaller vehicles to allow routes to operate on narrower streets, deviate from fixed-route alignments, and provide opportunities for specialized shuttle services. These services have operated from the garage at McClellan Business Park since 2005.

Prior to the COVID-19 pandemic, the CBS division operated 11 routes out of McClellan. Currently,

¹ During the summer when the supplemental routes do not operate, morning peak-vehicle requirement is reduced.

there are five CBS routes operating Monday through Friday out of McClellan. The peak vehicle requirement at CBS is 14 vehicles, with six vehicles in service during the midday. Two of the CBS routes operate as regular fixed-routes, and three are contracted shuttle services with the City of Rancho Cordova, referred to as 'CordoVan'. North Natomas Transportation Management Association (NNTMA) contracted services are also operated out of CBS; however, the services are currently suspended due to the pandemic.

In January 2019, the City of Folsom annexed into the District, with three fixed routes operating out of the CBS division. SacRT began dispatching the Folsom fixed routes from a location at the Hazel light rail station. This operation continued until September 2021 when two of the Folsom fixed routes moved to the downtown garage, and the third Folsom route moved to the McClellan location.

4.2.4 Microtransit On-Demand Bus Service

In October 2012, SacRT's Community Bus Service (CBS) began providing dial-a-ride service called City Ride in Citrus Heights, which offered curb-to-curb service to any destination within the boundaries of the City of Citrus Heights from 7 a.m. to 7 p.m. Monday through Friday.

In February 2018, SacRT embarked on a new innovative way to offer dial-a-ride service in the City of Citrus Heights and launched SmaRT Ride on-demand transit, enabling residents to hail rides on smaller, neighborhood friendly-sized public transit buses, like services like Uber or Lyft, with the same fare as fixed-route service. The new service leveraged the use of innovative app-based technology used for scheduling, dispatching, and gathering ride requests provided by software vendor, TransLoc.

The on-demand transit pilot program has been very successful since implementation, and SmaRT Ride has grown from one microtransit zone to a total of nine microtransit zones and has moved away from TransLoc to a new software vendor, called Via. See table for a list of current SmaRT Ride zones, and Appendix D for zone maps.

Table 4.3 SmaRT Ride Zones

Curb-to-curb	Citrus Heights-Antelope-Orangevale			
Corner-to-corner	Arden-Carmichael			
Corner-to-corner	Downtown-Midtown-East Sacramento			
Corner-to-corner	Folsom			
Corner-to-corner	Franklin-South Sacramento			
Corner-to-corner	Florin-Gerber			
Corner-to-corner	Natomas-North Sacramento			
Corner-to-corner	Rancho Cordova			
Corner-to-corner	Elk Grove			

SmaRT Ride services continue to be evaluated in the SacRT service area and new zones are considered for areas with minimal fixed-route transit coverage. SacRT will continue to comprehensively study the program's standards, policies, zones, and other considerations; however, plans for SmaRT Ride service are not included in this SRTP.

4.3 Current Light Rail Service

The SacRT light rail system consists of three lines totaling 44.9 miles in length operating on four corridors radiating from Downtown Sacramento:

Figure 4.1 Light Rail System Descriptions

Corridor	<u>Line</u>	<u>Description</u>
Northeast Corridor	Blue Line	Parallels State Route 160, Capitol City Freeway, and Interstate 80, terminating at Watt Avenue and Interstate 80
South Sacramento Corridor	Blue Line	Parallels State Route 99, terminating at Cosumnes River College
Amtrak/Folsom Corridor	Gold Line	Parallels US 50 with trains terminating in Downtown Folsom every 30 minutes during the day, all other trains terminating at Sunrise Boulevard
River District	Green Line	Follows 7 th Street with trains terminating at Richards Boulevard

The system map can be seen in Figures 2.2 and 2.3 in Section 2.0.

4.3.1 Light Rail Service Characteristics

Light rail headways are 15 minutes during the day, seven days a week, and 30 minutes in the evening. Stations can accommodate up to four-car trains, which were run during peak hours prior to the COVID-19 pandemic. Since March 2020, SacRT operates mostly two-car trains, with additional cars needed for capacity. The peak vehicle requirement has decreased from 69 light rail vehicles prior to the pandemic, to 35 vehicles with the reduction in train consists. Midday service consists of the same vehicle requirement as peak service since the total number of trains and cars are scheduled to operate the same throughout the day.

Light rail service operates 365 days a year, beginning as early as 3:49 a.m. and ending as late as 12:59 a.m. on weekdays. Weekend service begins as early as 4:27 a.m. and ends as late as 12:59 a.m. (10:59 p.m. on Sundays).

Passenger facilities include 52 light rail stations and 22 free park-and-ride lots.

In August 2015, the second phase of the South Line extension on the Blue Line light rail was completed and open for revenue service. The extension project added 4.3 miles of track from the Meadowview light rail station (which was the previous terminus on the Blue Line) to Cosumnes River College (CRC). The extension added four new stations including the Franklin station, the Morrison Creek station, the Center Parkway station, and the Cosumnes River College station. The Morrison Creek station did not open for revenue service until the adjacent land started to develop in 2021. Additionally, SacRT partnered with the Los Rios Community College District to construct a large parking structure at CRC to attract new riders and commuters to boost ridership.

In September 2016, the Golden 1 Center sports arena opened in downtown Sacramento, located just blocks from several existing light rail stations, including the 7th and I Street station and the 7th and Capitol station. SacRT worked in partnership with the Kings to provide supplemental light rail service on event nights to, as well as supplemental bus service for arena employees. The first year of the arena opening brought many new riders to the light rail; however, most of the event goers discovered that parking and traffic were not as bad as anticipated, so the increased ridership that was experienced during the first year of the arena opening had dwindled by the end of the second year.

In January 2019, SacRT increased light rail service on weekends from 30 minutes to 15 minutes during peak travel hours. By offering more frequent service on the weekends, riders were able to travel to their destinations quickly. The service improvement was just one of the many customer initiatives that SacRT had implemented over the previous year to reduce barriers for people to ride public transit.

4.3.2 Network Integration Plan

Not only does light rail carry nearly half of all SacRT passengers, but also nearly all SacRT's bus routes connect with the light rail system, which has several important implications on service design. Since light rail trains run on 15-minute headways, bus headways are also usually scheduled in increments of 15 minutes so that the connection timing will be consistent throughout the day. Buses are scheduled to arrive and leave as close as possible to halfway in between train arrivals. Experience has shown that overly tight bus-to-rail connections lead to safety issues, such as passengers dashing across busy streets or train tracks. This policy also helps minimize delay to buses from train crossings.

As a condition of state funding for new low-floor light rail vehicles, SacRT has been required to create an official Network Integration Plan which describes how the new equipment will be used and will be compatible with the State Rail Plan. The plan is an opportunity for SacRT to do operations scenario planning, to tie together several related projects, including new vehicle procurement, station conversion to low-floor-compatible platforms, and major changes downtown including the new Sacramento Valley Station, the Railyards, Republic FC, and double-tracking of 7th Street. Staff has been evaluating future operating scenarios for feasibility,

efficiency, reliability, and capacity which are all discussed in the plan. The report also looks at bus circulation downtown, in addition to future light rail operations. Appendix E includes a summary of the final Network Integration Plan.

4.4 Complementary Paratransit Service – SacRT GO

As an operator of fixed-route transit services in Sacramento County and a recipient of federal funds, SacRT is responsible for providing complementary paratransit services that meet the federal regulations as mandated under the Americans with Disabilities Act (ADA). Complementary paratransit service is required to be provided within a three-quarter mile radius of all fixed-route transit service to serve patrons who are unable to use the fixed-route system due to a disability or health-related condition. Prior to June 29, 2020, SacRT had contracted its complementary paratransit service to Paratransit, Inc. (PI) for the provision of ADA paratransit service.

SacRT staff developed a transition plan to bring paratransit operations in house, which included information on operating the service, public outreach, the return of assets back to SacRT from PI, and creating job opportunities for current PI drivers. Staff conducted several months of public engagement and obtained input from the public and stakeholders in the disabled and senior citizen community to design and operate the best possible service model for paratransit service. On June 29, 2020, SacRT brought the service in-house.

Up until Fiscal Year (FY) 2020, paratransit trips increased by an average of five percent per year. In FY 2020, 140,546 trips were provided, a 49 percent decrease year-over-year. This is primarily related to the pandemic and stay-at-home orders in Sacramento County for most of the year. Since FY20, paratransit trips are slowly increasing now that people are out of their homes and traveling within the community more frequently. A total of 154,134 ADA paratransit trips were provided in FY2021, a nine percent increase year-over-year.

SacRT is committed to serving seniors and persons with disabilities with accessible, courteous service, and is focused on meeting the mobility needs of all members of our community, whether it be through ADA paratransit service, or on fixed-route service. SacRT continues to make the fixed-route system (bus and light rail service) more accessible through a variety of system enhancements. Enhancements to the fixed-route system include, but are not limited to, several covered mini-high light rail station platforms, installation of Braille signs with raised lettering, and fare vending machine faceplates which have instructions printed in Braille and raised prints for visually impaired and blind patrons. Additionally, SacRT's buses are equipped with accessible ramps for use by wheelchair passengers, and automated stop announcements for visually impaired patrons.

4.5 Trends and Projections

4.5.1 Pre-COVID Trends

SacRT experienced several ridership trends and impacts to service leading up to the pandemic in the spring of 2020, including:

- In 2015 and 2016, SacRT saw a high number of bus cancellations which caused bus ridership to decrease due to the issues it created with service reliability.
- The South Line extension to CRC impacted ridership, primarily in the South Sacramento region as there was a shift in bus and rail ridership when some bus riders migrated over to rail instead.
- The opening of the Golden One Center sports arena downtown and the events held at the new arena was supplemented with special light rail service, which was the operation of additional train cars on event nights. Initially, the supplemental train service served its purpose, and we saw high ridership during the first year of the arena opening. Event goers anticipated heavy traffic conditions downtown, and they also anticipated difficulty with parking; therefore, most chose to ride the light rail service SacRT provided on event nights. By the second year, the ridership on special event train service decreased as riders learned that traffic and parking conditions were not as problematic as they initially thought. By this time, many moved from using the light rail service back to driving themselves.
- SacRT Forward and Ryde Free RT (free fares for K-12 students) created a positive impact
 on ridership just prior to COVID-19. The system-wide bus redesign improved frequency
 and span of service on nearly all routes, and SacRT began to see positive results in
 ridership. Additionally, the free fares for students' program was implemented at the
 same time, which also increased ridership just prior to COVID-19 with student ridership
 being among the highest groups of all SacRT fare types.

4.5.2 Post-COVID Trends

It has been nearly two years since the COVID-19 pandemic surfaced and brought great impacts to the region and people's lives everywhere. The COVID-19 pandemic of 2020 resulted in large ridership losses among transit agencies all over the nation. Immediately following the onset of the COVID-19 pandemic SacRT experienced ridership losses of 70%-80% for a period of approximately 3 months from March 2020 through June 2020. Ridership began to slowly return in the summer of 2020 and is now approximately 50% below pre-pandemic levels (December 2021).

The ridership declines are primarily due to the change in travel patterns caused by the COVID-19 pandemic. Students and commuters make up a large portion of SacRT ridership, so with many agencies now working from home, the regular commuters have transitioned to telecommuting. Many riders are also concerned about staying socially distanced from each other. Although SacRT requires masks to board and ride vehicles, some patrons who are choice riders have switched to driving their personal vehicles instead of sharing space with others on public transit.

Upon the pandemic and adjusting to the needs of rider's, SacRT also experienced a trend in capacity issues on buses and trains. To stay socially distanced, a much smaller number of passengers were allowed on board vehicles at a time; therefore, capacity was reached more quickly causing SacRT to have to dispatch extra vehicles to accommodate all riders.

Trends in ridership have seen some positive changes over the last 12 months, with students being back on campus after staying home for a year doing distance learning. Although bus ridership has seen improvements, light rail ridership remains flat since the mode is heavily commuter-based, and most commuters remain teleworking at home. Additionally, commuter bus routes have not rebounded the same way that most other routes have, since commuters are no longer using express routes to travel downtown from surrounding suburbs. To develop meaningful service improvements, SacRT needs to consider the productivity of routes, and the best way to use the limited resources that are available for improving services.

Considering major operator shortages, staff has evaluated the ridership and productivity specifically on commuter-based bus routes and is proposing to temporarily suspend service on several commuter bus routes. Staff believes that some of these suspensions should be made permanent due to the likelihood of a long-term loss in demand due to the prevalence of working from home. The proposed changes are listed below in Figure 4.2:

Table 4.4 - Proposed Changes – Commuter Routes

Route 103 - Riverside Express	Suspend route due to low ridership, limited geographic coverage and reasonable alternative route (i.e., only Pocket/Greenhaven area)
Route 107 - South Land Park Express	Suspend route due to low ridership, limited geographic coverage and reasonable alternative route (i.e., only South Land Park area)
Route 134 - McKinley Commuter	Suspend all but two trips, due to low ridership and a reasonable alternative route (i.e., Route 30). Keep trips starting at 7:03 am and 2:30 pm due to student ridership from Sutter MS and River Park.
Route 193 - Auburn Commuter	Suspend all service due to low ridership and alternative option of using park-and-ride at Watt/I-80 or Route 93.

4.5.3 Productivity and Performance

SacRT bus ridership increased by 0.9 million (+9.6 percent) to 10.3 million from 9.4 million in FY 2020 compared to FY 2019. Rail ridership increased by 1.3 million (+13 percent) to 11.3 million from 10 million, and fare revenue for the year was \$26.2 million, up \$0.8 million (3.2 percent) from FY 2019. These increases that SacRT saw in FY2020 are primarily due to the successful projects that were implemented during the FY2019 period, which include the SacRT Forward project and the RydeFree RT fare program.

The SacRT system had a baseline of about 20 million riders a year (pre-COVID). In September 2019 when the SacRT Forward project was implemented, it was expected that productivity on bus would decrease. The effort reduced regular bus routes from 40 to 27, with service seven days a week on all 27 regular routes. Weekend service was improved with more frequent service, as most routes operated on 60-minute headways, and added weekend service to routes that previously did not operate on weekends.

Aside from the SacRT Forward project and the RydeFree fare program, the following are other service changes that have been implemented:

- Reduced fares in 2018, and restored paper transfers in 2019
- Operation of new services, including microtransit and transit service in the City of Folsom
- Increased weekend frequency on light rail to 15-minutes during the day
- Implemented Causeway Connection Route 138 in collaboration with Yolo County Transit District (YCTD)
- Implemented new bus service to the Sacramento International Airport, Route 142
- Implemented new commuter bus service between Orangevale and Rancho Cordova, Route 124

Other key indicators include:

- Employment in Sacramento County increased from 2016 to 2019, by an average of 26,310 jobs (3.8 percent) to 683,554 from 657,244. Total employment reported for 2021 has decreased back down to 2017 levels and is likely due to the pandemic and labor shortages caused by the pandemic.
- Gas prices started to trend downward after 2015 until 2018 when average prices started to
 rise. In 2018 and 2019, average gas prices stayed flat around the mid-three-dollar range, with
 a few spikes in the remaining months of the year at close to four dollars per gallon. In 2020,
 it appeared that prices may start trending down; however, by mid-2021 average prices
 increased to four dollars per gallon and over, and this trend has continued since.

4.5.4 Projections & Ridership Building

In response to the COVID-19 pandemic, SacRT is developing a recovery plan to achieve post-pandemic goals through service improvements and re-building ridership. SacRT has staffed a committee to begin identifying ways to build ridership through initiatives, including fares, service improvements, and marketing campaigns.

Table 4.5 shows a summary of the FY2021-2022 Budget document adopted June 2021 (Appendix F), and assumptions for FY 2023-2027 from SacRT's Financial Forecast Model (see Appendix G). The Financial Forecast Model, which includes assumptions through 2035, was updated in July 2021 and represents SacRT's most recent official projections.

Table 4.5 Ridership, Revenue, Revenue Hour, and Cost Projections through FY 2027

			ctions time				
	FY	FY	FY	FY	FY	FY	FY
	2021	2022	2023	2024	2025	2026	2027
	Budget	Budget	FFM	FFM	FFM	FFM	FFM
Boardings							
(000's)							
Bus	5,188	4,859	4,993	5,131	5,272	5,418	5,567
CBS	116	85	87	90	92	95	97
SmaRT Ride	181	159	164	168	173	177	182
SacRT GO	209	227	233	240	246	253	260
Light Rail	6,328	4,547	4,672	4,801	4,993	5,069	5,209
Total Boardings	12,021	9,877	10,150	10,429	10,717	11,012	11,316
Fare Revenue							
(\$000's)							
Fixed-Route	\$11,327	\$10,997	\$11,300	\$11,612	\$11,932	\$12,261	\$12,599
Paratransit	\$850	\$850	\$873	\$898	\$922	\$948	\$974
Total Fare Revenue	\$12,177	\$11,847	\$12,174	\$12,509	\$12,854	\$13,208	\$13,572
Revenue Hours (000's)							
` Bus	539.55	627.75	634.03	640.37	646.77	653.24	659.77
CBS	27.59	17.69	17.86	18.04	18.22	18.40	18.59
SmaRT Ride	65.75	56.20	56.76	57.33	57.90	58.48	59.06
SacRT GO	109.12	89.21	90.10	91.00	91.91	92.83	93.76
Light Rail	229.61	220.14	222.34	224.56	226.81	229.08	231.37
Operating Cost (\$000's)							
Bus	\$81,535	\$100,252	\$103,804	\$107,481	\$111,288	\$115,231	\$120,224
CBS	\$4,761	\$4,400	<i>\$4,556</i>	\$4,717	\$4,885	\$5,058	\$5,277
SmaRT Ride	\$10,547	\$9,325	\$9,655	\$9,997	\$10,352	\$10,718	\$11,183
SacRT GO	\$21,766	\$21,708	\$22,477	\$23,273	\$24,097	\$24,951	\$26,032
Light Rail	\$73,386	\$78,602	\$91,386	\$84,269	\$87,255	\$90,345	\$94,260
EG Contract	\$8,333	\$0	\$0	\$0	\$0	\$0	\$0
Total Operating Cost	\$200,327	\$214,287	\$221,878	\$229,738	\$237,877	\$246,303	\$256,976

^{*} SacRT Finance Department, Financial Forecasting Model (FFM_7-1-21)

4.6 Post-Pandemic Service Recovery

SacRT's goal of improving the efficiency and effectiveness of the current system while positioning the agency to sustainably meet future transit demand within the service area was altered in the spring of 2020 by the COVID-19 pandemic. As a result, SacRT is developing near-term service changes and improvements to begin as an initial stop in post-pandemic recovery.

In response to the COVID-19 pandemic stay-at-home orders issued by the State of California in March 2020, SacRT reduced trips on light rail and commuter bus routes and contracted bus services, suspended bus routes providing services to schools and the airport and reduced light rail trips.

4.6.1 Bus Service Recovery

By June 2020, SacRT restored most of the service that had been reduced in the months prior. In April 2021, SacRT implemented schedule adjustments to some bus routes and went back to full operation of supplemental school routes in September 2021 when campuses re-opened, and students returned to school from distance learning. Many trips on commuter routes have been restored, although most are still operating with very low ridership. SacRT continues to run express buses for the time being, but the future of these services is being considered with the evaluation of future service for the next five years. In September 2021, SacRT also restored Route 142 with service to the Sacramento International Airport.

4.6.2 Light Rail Service Recovery

Rail service was reduced to Sunday schedule operations in March 2020, which included a reduction in train consists. In June 2020, rail service was increased to operate on Saturday schedules with some added consists to certain peak trips. By September 2020, light rail service was restored to pre-COVID service levels.

4.6.3 Microtransit Recovery/Growth

Service levels on microtransit was not impacted by the COVID-19 pandemic and did not experience the same reductions that was seen on fixed-route service. The dial-a-ride mode remained unchanged, although ridership experienced changes. In April 2021 SacRT implemented three new SmaRT Ride zones.

4.7 Future Service

Although SacRT's financial forecast model does not allow for increases in service over the next couple of years, SacRT will continue to make service improvements that are cost neutral. As additional funding and opportunities become available, SacRT will add service where needed. SacRT has developed a draft service plan covering the next five years, included as Appendix H. This list of potential service options has been identified and may be proposed as opportunity arises in each fiscal year.

Year 2022 – Improvements listed in this year include ones that address the largest complaints, and ones addressing the shortcomings with the SacRT Forward project, including things that were planned but did not have funding to implement, or areas where the network ended up too thin. Improvements planned for this year unify span of service across routes, so they complement one another better, increase the length of our service day, and make efficient use of supervisorial resources. Key considerations for changes in this year include the opportune timing for span improvements due to SacRT's vehicle shortage issue; SacRT can add later hours without increasing the peak vehicle requirement.

Year 2023 – Improvements listed in this year include the addition of new frequent 15-minute bus service on routes that have been previously considered; however, could not be justified while the core network still had deficiencies. Key considerations include strong ridership and productivity on the selected routes, which are not overly long in running time making the cost to improve more manageable. Additionally, these improvements complement many intersecting routes by providing frequent transfers.

Years 2024, 2025 & 2026 – Improvements listed in these years primarily include plans to expand light rail service and serve future developments that are planned for the Railyards project area, i.e., Kaiser Hospital, major league soccer stadium, etc.

Other future service options listed for potential implementation includes items brought to SacRT by the community, partner agencies, and/or through internal discussions that have not yet been identified with a timeline for implementation due to funding; however, SacRT intends to continue evaluating all service needs brought forth for consideration as funding opportunities change or improve.

4.7.1 City of Elk Grove Annexation and Bus Service

On July 1, 2021, the City of Elk Grove Transit Services annexed into the Sacramento Regional Transit District service area. Mutual goals for annexation include safeguarding equivalent or better public transit service levels in the City in the future; enhanced competitiveness for regional, state, and federal funding to achieve regionally beneficial projects such as zero emission vehicle replacement; increased transit service frequency and coverage, including express bus and microtransit service, and progression of the Blue Line from Cosumnes River College into Elk Grove. SacRT and the City have an annexation agreement that includes several business points

which will serve as guidance for staff in short and long-term planning. Some of these business points refer to the operation of transit service and fare structure, and state:

- SacRT and the City will to the extent financially feasible and economically practicable begin actively planning within six months of annexation for the operation of a bus rapid transit (BRT) and/or Express bus (ExBus) transit service along Big Horn Boulevard corridor, with a target of operation by July 1, 2024.
- SacRT commits to maintain service levels consistent with existing service during the first four years of annexation and commits to no changes that affect overall service levels unless there is a significant economic downturn or other significant change beyond SacRT's ability to control.
- SacRT will not modify the fare structure within the first six months following the annexation date, and after the first six months SacRT will provide the City with at least 30 days' notice prior to the beginning of any public input process required by SacRT's fare change policy.

SacRT will continue to evaluate services to identify whether improvements are needed, and any changes to service operations will continue to be a joint effort between SacRT Board of Directors and the City of Elk Grove for the duration of the annexation agreement. SacRT is currently looking at improving the span and frequency of weekend bus service, which is included in the Five-Year Service Plan (Appendix H).

4.7.2 High Capacity/Bus Rapid Transit (BRT) Service

SacRT has assessed opportunities for High-Capacity Bus Service or Bus Rapid Transit (BRT) through a study, and have identified five corridors for future BRT service, which include Stockton Boulevard, Florin Road, Sunrise Boulevard, Arden Way and Watt Avenue. During the study period, staff conducted several virtual workshops to get members of the public involved and to better understand priorities for improving speed, reliability, and rider experience. Prior to implementing BRT service, staff is working to address the capital improvements that are needed along the corridors for successful BRT service. SacRT's Future Service Plans for the next five years does not include BRT service since this effort is still in the planning stages; therefore, this service will likely be discussed and further planned in detail within SacRT's Long Range Transit Plan.

4.7.3 Serving New Developments with Transit

SacRT is involved with all local jurisdictions in development projects small and large. Many large developments and specific plans are shared with SacRT in the early planning stages to be able to project future transit service needs. Some of the existing large developments that staff is working with to project future transit service include:

Jackson Corridor – SacRT has worked with the County of Sacramento and the development team for several years to plan future transit service along this corridor. This development contributes fees to the County for transit operations and infrastructure and have been set aside for when service on the corridor is implemented. The County infrastructure developer fee program will also cover the construction of new bus stops. SacRT is preparing and penciling out future bus service in this area.

Metro Air Park (MAP)/Greenbriar – SacRT has been working with the County and development team on the multiple projects being built in MAP, which includes a large housing development in Greenbriar. To-date, we have identified some potential stop locations based on major arterials that are planned for this specific area. Developments are rapidly coming to fruition and SacRT Planning staff remains in constant contact with the individuals to carefully plan out future transit services, which funding will play an important role.

Delta Shores- Staff has met with several developers on the multiple development plans within the Delta Shores area, located on the west and east side of I-5 and on both the north and south sides of Cosumnes River Boulevard. Many retail and commercial projects have been built todate, but most of the planned housing developments are still in early planning stages. SacRT is anticipating the plans for fixed-route service in this area, as developments are being built near the Morrison Creek light rail station. Staff has begun to pencil out potential fixed-route service with the help of the City and plans for street construction.

Upper Westside – SacRT has worked with the City of Sacramento on the Upper Westside Specific Plan to identify potential future transit service in this area, and we will continue to work with the development team to identify major arterials where transit services can be operated and location for potential fixed-route stops.

4.7.4 – The Railyards Stadium

In April 2019, the City of Sacramento approved the construction of the Railyards Stadium, which is a planned 21,000 seat soccer-specific stadium to be built by the start of the 2023 MLS season. The stadium is in the Downtown Sacramento Railyards, between 8th and 10th Streets, and south of the former railroad berm that forms the northern boundary of the stadium site. SacRT is analyzing special light rail service on the Blue line or the Green line to serve the stadium. Staff plans to continue working and coordinating with the developers of the stadium, the Railyards development team, and the City of Sacramento.

4.8 Financial Plan

SacRT maintains a financial forecasting model that integrates service costs by mode with current and projected revenues to determine if there are sufficient revenues to cover the cost of projected service levels through 2035. This is a service driven model that is generally used as a tool to analyze the impact of changes in revenue source categories as well as the impact of adding or reducing service modes. The financial forecasting model is also used to demonstrate that SacRT will have adequate revenue to maintain projected levels of service and to undertake new capital infrastructure replacement and expansion. The model's assumptions can be found in Appendix G. Table 4.5 provides a summary of SacRT's current funding sources.

Table 4.6 Summary of Current (2022) Funding Sources

Funding Source	Operating (\$m)	Capital (\$m)		
Fares	11.8	-		
Other Operating Revenue	6.1	-		
Local and State Assistance	124.1	69.4		
Federal Assistance	72.2	55.7		
Total	\$214.2 mil	\$125.1 mil		

Source: Sacramento Regional Transit District, Adopted Budget FY2022.

The model has operating and capital project components. Operating funds are received from various sources to pay for the operation of the system. Operating funds cover the costs of administration, salaries, benefits, materials, maintenance, professional services, utilities, insurance, and liabilities.

Capital funds include state and federal grants and are used to purchase rolling stock and expand facilities, such as light rail extensions, maintenance facilities, new equipment (buses and light rail vehicles), as well as for some planning and engineering activities.

4.8.1 Revenue Sources

There are a variety of local, state, and federal revenues that are available to support transit operations and capital projects, and there have been several new revenue sources in response to the COVID-19 pandemic, as well. The list below describes the sources of the revenues shown in Table 4.6.

Local and State Revenues Sources

This category includes formula-based allocations to SacRT from state and local government sales taxes. SacRT receives funding from the California Transportation Development Act Local

Transportation Fund (TDA-LTF), the Transportation Development Act State Transit Assistance Program (TDA-STA), and Sacramento County Measure A.

<u>Sacramento County (Measure A) Sales Tax Funds:</u> Funds generated by Sacramento County's Measure A Sales Tax Ordinance, which was originally approved by the voters in 1988 and renewed in 2004. Measure A added one-half cent to the County's sales tax for transportation purposes. SacRT uses these funds for transit capital and operating needs. Starting in FY 2009, SacRT began receiving approximately 38 percent of Measure A revenues.

<u>Local Transportation Fund:</u> Funds generated by the quarter-cent state sales tax, through the TDA. In Sacramento County, TDA funds are used primarily for transit purposes. These funds are administered by the Sacramento Area Council of Governments (SACOG).

<u>State Transit Assistance:</u> Funds generated by the sales tax on gasoline and diesel fuel sales. These funds are dispersed to transit agencies in Sacramento County through SACOG for a variety of transit capital and operating support needs.

<u>Passenger Fare Revenues:</u> Funds generated by passenger monies deposited in the fare box, and the sale of tickets and passes. These revenues are the only significant revenue source that SacRT directly controls. In July 2016, fares were increased; however, reduced back own in October 2018. Currently, fares contribute to only 5.5 percent of the operating costs, which is much lower compared to prior years, and is primarily due to the pandemic.

<u>Developer Impact Fees:</u> Funds generated by developer fees imposed on land development projects. These fees are intended to pay for service improvements resulting from impacts from the development. They are restricted to capital projects that show a nexus to the geographic area generating the fee.

<u>Contract Services</u>: Contract services include contracts with the City of Rancho Cordova, as well as North Natomas (NN) shuttle services. These entities purchase SacRT transit services; however, NN has suspended their services due to COVID-19 and has not yet determined when those services will be reinstated.

<u>Project Financing:</u> SacRT has worked to expand its financing capabilities through the passage of AB 1143, which is legislation that allows SacRT to directly issue Revenue Bonds without the involvement of a third-party issuer. The Revenue Bonds will provide funds for a limited number of other time-sensitive capital projects including bus replacements and nonrevenue vehicle and equipment replacements.

<u>Other local sources:</u> Other sources of revenue include investment income, commercial real estate leases, advertising income, fare evasion fines, promotional item sales, and photo identification activities.

Federal Revenue Sources

Federal transportation funding is based on transportation funding bills that are signed into law by the President. This category includes Section 5307 Formula Funds, Section 5316 Jobs Access Reverse Commute allocations and Congestion Mitigation Air Quality (CMAQ) funds. This category also includes the Coronavirus Aid, Relief, and Economic Security Act (CARES Act), and the Coronavirus Response and Relief Supplemental Appropriations Act of 2021 (CRRSAA) Stimulus funding. SacRT uses federal funds for operating, planning, and capital, subject to the specific regulations of each program.

<u>Section 5307 Urbanized Area Formula:</u> Funds distributed by formula to large and small urban areas based on population and population density. Funds may be used for a variety of transit planning, capital and preventive maintenance needs. MAP-21 added Jobs Access and Reverse Commute Projects as eligible projects under Section 5307.

<u>Section 5309 New Starts:</u> Funds for new fixed guideway projects. New Start projects are recommended by the Federal Transit Administration based on rigorous criteria and selected for funding by Congress. Projects include bus and light rail system expansion.

<u>Section 5337 State of Good Repair Formula:</u> Funds to repair and upgrade rail system or bus systems.

<u>Federal Highway Discretionary Funds:</u> Funds distributed for a variety of transportation planning, construction, and equipment acquisition needs. Projects are approved for funding by local agencies and forwarded to appropriate state and federal agencies for funding authorization. Funds in this category include Regional Surface Transportation Program (STP) and Congestion Mitigation/Air Quality (CMAQ) Program.

Coronavirus Aid, Relief, and Economic Security Act (CARES Act): In March 2020, to help the nation's public transportation systems respond to the Coronavirus Disease 2019 (COVID-19), the FTA allocated \$25 billion to recipients of urbanized area and rural area formula funds, with \$22.7 billion allocated to large and small urban areas and \$2.2 billion allocated to rural areas. Funds are provided at a 100 percent federal share, with no local match required, and supports capital, operating, and other expenses generally eligible under those programs to prevent, prepare for, and respond to COVID-19.

<u>Coronavirus Response and Relief Supplemental Appropriations Act (CRRSAA):</u>

In January 2021 the FTA allocated \$14 billion in Federal funding allocations to continue to support the Nation's public transportation systems during the Coronavirus Disease 2019 (COVID-19) public health emergency to recipients of urbanized area and rural area formula funds. Like the CARES Act, the supplemental funding will be provided at 100-percent federal share, with no local match required.

American Rescue Plan: In March 2021 the American Rescue Plan Act of 2021 (ARP) includes \$30.5 billion in federal funding to support the nation's public transportation systems as they continue

to respond to the COVID-19 pandemic and support the President's call to vaccinate the U.S. population.

Table 4.7 shows a five-year projected operating revenue and expenses from the financial forecasting model. The current year and prior years are from current and past budgets. The financial forecasting model revenue projections assume slow recovery from the pandemic impacts in Sacramento County over the next five years and then assume a modest improvement each year afterwards until 2027. SacRT's FFM projects no increase in bus or rail operating hours currently.

4.8.2 Potential New Funding Sources

A new local funding source, equivalent to a half-cent sales tax for Sacramento County, is essential to building a more robust transit system. This revenue can be generated through a variety of mechanisms. However, the local option sales tax has been the "go-to" mechanism for generating flexible funding for transit operations and capital. SacRT has analyzed what can be accomplished with a new revenue source through its *TransitAction* Plan and studies on the Green Line to the Airport light rail extension project. SACOG also incorporated a quarter-cent sales tax for transit into its long-range planning process, the Metropolitan Transportation Plan 2035 Update.

Depending on how much funding is available to SacRT and when the funding begins, several projects and services identified in the *TransitAction* Plan could occur within the five-year timeframe of the SRTP. The Sacramento Transportation Authority has been researching a sales tax that may supplement other funding sources to allow for the following projects:

- Core capacity service improvements.
- Light rail vehicle replacements and station platform improvements.
- Safety, security, and facility improvements.
- Streetcar in Downtown Sacramento.
- Increased frequency of the Gold Line to Folsom.
- Hi-bus/BRT service; and
- Completion of the next phase of the Green Line to the Airport project.

<u>Bipartisan Infrastructure Law:</u> The largest investment in American infrastructure in generations and it will boost transit funding for communities all over the country by an average of 30%. The new funding provided under the bill will help transit agencies reduce the current maintenance backlog by 15% and replace more than 500 aging subway, light rail, and commuter rail cars. It will further modernize the nation's transit fleet by replacing more than 10,000 fossil-fuel powered transit vehicles with cleaner electric or low-emission transit vehicles. FTA announced key priorities and historic funding amounts for public transportation. The law authorizes up to \$108 billion, including \$91 billion in guaranteed funding for public transportation – the most significant federal investment in transit in the nation's history.

4.8.3 New Measure Related to Climate Action Plan

In coordination with the City of Sacramento and their Climate Action Plan (CAP), SacRT staff has developed an Envisioned Network for the Future, which takes the existing network and expands service by 85 percent to meet the goals of the CAP. A new ballot measure would be required to fund such a robust network, which would essentially increase most routes to 15-minute headways and implement several rapid transit routes in the service area, increasing the average headways from 36.2 minutes to 26.6 minutes.

Table 4.7 Projected Operating Revenues and Expenditures through FY 2027

(Dollars in Thousands)	FY 2022 Budget	FY 2023 FFM	FY 2024 FFM	FY 2025 FFM	FY 2026 FFM	FY 2027 FFM
Beginning Cash Balance	\$ -	\$ -	\$ -	\$ -	\$ -	\$ -
Revenue Available for Operations						
Local						
Measure A	51,636	54,115	56,712	59,434	62,287	65,464
Supplemental Measure A/Measure						
В				7,500	7,000	6,000
Measure A Neighborhood Shuttle	5,040	5,985				
Measure A SacRT GO	4,447	4,660	4,884	5,119	5,364	5,638
TDA - LTF	60,528	63,434	66,479	69,670	73,014	76,737
STA operating	102	105	11,500	14,845	17,290	17,809
Fares	11,847	12,174	12,509	12,854	13,208	13,572
Service RevsNew Cities	600	629	659	691	724	761
Cap & Trade LCTOP	2,342	3,000	3,000	3,500	3,500	3,000
New Revenue Bonds issuance \$86						
М	0	0	(1,543)	(1,543)	(1,543)	(1,543)
Federal						
CARES	31,139	6,508	0	0	0	0
CRRSAA/ARP/Other Federal	<i>37,855</i>	64,000	31,000	20,000	20,304	21,319
Sect. 5307 Formula	19,203	19,395	19,614	19,912	20,215	21,225
Sect. 5337 State of Good Repair	10,004	10,104	10,205	10,358	10,514	11,039
Sect 5037 (JARC type projects)	509	674	682	692	703	738
CMAQ	710	721	0	0	0	0
Other						
Advertising	800	820	883	905	927	998
Investments	200	206	212	219	225	232
Real Estate	340	349	357	366	375	385
Misc.	1,900	1,948	1,996	2,046	2,097	2,150
ECOS	650	666	683	700	0	0
Low Carbon an RINs credits	1,650	1,733	1,819	1,910	2,006	2,106
Total Revenue Available for Ops.	\$214,287	\$222,173	\$230,291	\$237,947	\$247,112	\$256,977

CONTINUED-						
(Dollars in Thousands)	FY 2022 Budget	FY 2023 FFM	FY 2024 FFM	FY 2025 FFM	FY 2026 FFM	FY 2027 FFM
Operating Expenses by Mode						
Standard Bus O&M	\$100,252	\$103,804	\$107,481	\$111,288	\$115,231	\$120,224
CBS Fixed O&M	\$4,400	\$4,556	\$4,717	\$4,885	\$5,058	\$5,277
SmaRT Ride O&M	\$9,325	\$9,655	\$9,997	\$10,352	\$10,718	\$11,183
SacRT GO (Paratransit) O&M	\$21,708	\$22,477	\$23,273	\$24,097	\$24,951	\$26,032
Elk Grove Contract	0	0	0	0	0	0
Light Rail O&M	\$78,602	\$81,386	\$84,269	\$87,255	\$90,345	\$94,260
Total Operating Expenses	\$214,287	\$221,878	\$229,738	\$237,877	\$246,303	\$256,976
Annual Oper. Surplus (Deficit)	<i>\$0</i>	\$295	<i>\$552</i>	\$70	\$809	\$2
Cash Balance Before Transfers	0	295	552	70	809	2
Transfers to Capital	0	0	0	0	0	2
Transf to Capital - Cum. Bal	0	0	0	0	0	2
Reserve per year	0	295	552	70	809	0
Reserve Cumulative Balance	0	295	848	918	1,727	1,727
Ending Cash Balance	\$ -	\$ -	\$ -	\$ -	\$ -	\$ -
1.5-month reserve requirement	<i>\$26,786</i>	\$27,735	\$28,717	\$29,735	\$30,788	\$32,122

Source: Sacramento Regional Transit District, Sacramento Regional Transit Financial Forecasting Model

5.0 CAPITAL IMPROVEMENT PLANNING

The Short-Range Transit Plan (SRTP) is a financially constrained plan so that it can be incorporated into the Sacramento Area Council of Governments regional transportation plan, the Metropolitan Transportation Plan. The SRTP includes a Five-Year Capital Project List that contains projects with funding programmed or funding that can be reasonably expected to be available within the planning timeframe. The capital projects to be undertaken support SacRT's existing and planned transit services.

At the time of this SRTP update, SacRT's current Capital Improvement Plan (2018-2022) is also under an update process. The information in this SRTP update will reflect plans pertaining to the upcoming CIP, which covers the FY2022-2026 period and is still in draft form.

5.1 Development of Capital Improvement Program and Five-Year High Priority Project List

The documents that have been developed to present SacRT's capital projects are referring to the draft 2022-2026 Five-Year Capital Improvement Plan (CIP), and the Five-Year High Priority Projects List. The CIP represents the culmination of SacRT's efforts to strategically plan and prioritize capital activities. The development of the CIP begins with SacRT's Capital Programming Committee (CPC), which is comprised of five members of SacRT's executive staff, who assist the General Manager in developing a "state of good repair and maintenance program" for SacRT's current assets, as well as identifying any expansion projects and providing for modest system enhancement/improvement projects — particularly ones that significantly enhanced customer service, safety and cleanliness and opportunities for greater system efficiency, and revenue generation. In addition to monitoring, evaluating, and administering the CIP, the committee is tasked to review and recommend projects for the plan. Federal, state, and local funds anticipated for the planning period help to set parameters for the plan.

The CPC meets monthly to evaluate the status of capital projects included in the CIP. The current CIP was approved in October 2017 by the SacRT Board of Directors and is currently being updated to reflect the coming five-year period. Projects are categorized into five tiers based on need and projected funding availability, as described below:

- **Tier 0** These projects are fully funded.
- **Tier I** These are high priority projects that are not fully funded.
- **Tier II** These are unfunded, high-priority projects and are dependent on adequate future revenue sources becoming available. There are limitations associated with certain revenue sources that could impact SacRT's ability to move Tier II projects forward.

Tier III – These projects are identified as Opportunity-Based. They are unfunded in the CIP based on current revenue projections. Tier III projects were included in the program to both recognize and maximize SacRT's ability to take advantage of potential new funding streams.

Tier IV – These projects are unfunded future projects projected for completion between 2023-2048. They are included in the CIP for planning purposes only. The projects are contingent upon adequate revenues being available to SacRT. This could impact SacRT's ability to work on these projects. If funding falls short, these projects will move further out on the timeline.

Throughout SacRT's CIP, projects are sorted by the following classifications:

- Light Rail
- Bus
- Demand Response
- Paratransit
- Streetcar
- Bus Rapid Transit

As part of the CIP, a Five-Year High Priority Projects list is also included to provide a financially constrained list of critical projects and can be found in Appendix I. At this time, the next update to the CIP is currently in progress; therefore, the Five-Year High Priority Projects list is in DRAFT form until the CIP is adopted.

5.2 System Expansion Projects

The light rail Starter Line built in 1987 needs maintenance and enhancements. The system was built as a very low-cost project with single tracking and minimal enhancements at stations. Now, many segments of the system need double tracking and all stations are undergoing modernization efforts as part of a Light Rail Modernization project, which will also include new low-floor vehicles. SacRT has also committed to some light rail expansion projects including extending the Green line to the airport, and a potential extension on the Blue line into the City of Elk Grove. System expansion projects are included in Appendix I.

5.2.1 Service and Facilities Enhancements along Existing Corridors

Several improvements are proposed for the light rail system that are designed to improve operational flexibility, schedule reliability, increase system safety, as well as provide passenger

amenities and expanded services.

In 2015, the Blue line extension to Cosumnes River College was open for revenue service. The project included a 4.3-mile extension of light rail track from the Meadowview light rail station in South Sacramento to Cosumnes River College. This project included an additional four stations along the extended alignment, including the Morrison Creek station, Franklin station, Center Parkway station and the Cosumnes River College station, which is the new terminus for the south line.

Other future improvements planned include facilities improvements at the Sacramento Valley Station (SVS), which includes plans for a bus mobility center, more double-tracking portions of the light rail line downtown to accommodate additional light rail service on Gold and Green lines, and the operation of the Downtown/Riverfront Streetcar project. Double-tracking would provide SacRT the opportunity to adjust light rail services downtown and to the Railyards District, which is rapidly developing. Project details and funding information can be found in the full program of projects list, in Appendix I.

5.2.2 Green Line to the Airport

SacRT's Green Line to the Airport project will extend light rail approximately 13 miles north from downtown Sacramento to the River District, the Natomas communities and the Sacramento International Airport. A map of the locally preferred alternative alignment can be found in Figure 5.1.

SacRT completed a draft Administrative Environmental Impact Report (DEIR) in 2019 and has circulated the information to local jurisdictions for their review and opportunity to provide comments. Next steps include providing the DEIR to the Federal Transit Administration (FTA); however, SacRT will need to have secured funding information to move forward. In the meantime, the project continues to be managed and coordination efforts continue to occur with stakeholders and partners, especially since much of the area surrounding the future alignment is rapidly developing. SacRT considers and coordinates with the County of Sacramento and developers on many potential projects that lie within the area of the future track alignment.



Figure 5.1 Green Line to the Airport

5.2.3 Fleet and Equipment Programs

SacRT's fleet management plans provide detailed information on fleet size, ridership projections, vehicle spare ratios, vehicle life expectancy and planned vehicle purchases. The documents are guiding plans for the preparation of budgets, financial forecasts, the SRTP, and other critical plans for SacRT. The current fleet management plans need updating, which will be underway this year, and will be amended to this SRTP when complete.

As described in the fleet management plans, ongoing costs include bus and light rail vehicle maintenance and replacements. SacRT is required to replace the Compressed Natural Gas (CNG) buses at their 14-year life cycle. The Community Bus Service vehicles' useful lives rage from five to ten years. Paratransit vehicles have a service life of five years. Light rail vehicles are targeted to be replaced after 30 years but no more than 40 years. All vehicles undergo periodic maintenance. Light rail vehicles require a "mid-life" refurbishment to ensure safety and efficiency, which usually happens between years 15 and 20. On-going maintenance and shop equipment needs are also reflected in these plans.

5.2.4 Light Rail Modernization

SacRT is currently in the process of updating the light rail network with its Light Rail Modernization Project. This project will improve and modernize the light rail system with new low-floor light rail vehicles, updated station platforms, and adding passing track to Folsom area stations.

The project includes:

- Installing a second track or "passing track" at Folsom area stations to operate every 15 minutes, between Sunrise and Historic Folsom Stations, rather than the existing 30 minutes.
- Purchase new low-floor light rail vehicles to modernize the aging light rail fleet.
- Station conversions to accommodate the new low-floor light rail vehicles.
- Major facility improvements for the Watt/I-80 Transit Center and Sacramento Valley Loop (Environmental Clearance Phase).

Passing Track at Folsom Stations

The 15-minute service at Folsom area stations is currently impeded because only a single track serves between the Hazel Station and the Historic Folsom Station. As a result, eastbound light rail trains traveling from downtown Sacramento to Historic Folsom, and westbound trains traveling from historic Folsom to downtown Sacramento must use the same track.

Installing a second track, or a "passing track," provides SacRT with the opportunity to modernize its light rail system and increase service to Folsom. The second track will enable light rail trains to operate eastbound and westbound between the Sunrise and Historic Folsom stations with minimal delay. In addition, the Gold Line light rail station platforms will be raised to accommodate SacRT's new low-floor vehicle fleet.

New Low-Floor Light Rail Vehicles

SacRT was awarded \$170 million in funding specifically for the Gold Line to modernize the light rail fleet, including the purchase of 20 new low-floor light rail trains, station modifications, and as mentioned above, a "passing track" near Folsom to provide 15-minute service that will provide better accessibility for passengers with disabilities, bicycles, and strollers, and help reduce traffic congestion on the busy Highway 50 corridor.

On April 15, 2020, SacRT signed the notice to proceed to purchase the first 20 new low-floor light rail vehicles from Siemens Mobility, Inc. In December 2021, SacRT and Siemens Mobility executed a contract for the purchase of an additional eight vehicles, on top of the 28 currently being manufactured. SacRT's contract with Siemens includes options for the purchase of up to 76 vehicles. SacRT subsequently secured \$46.4 million for the purchase.

The majority of SacRT's existing light rail vehicles have reached their useful life. The new low-floor vehicles will have low level boarding at every doorway, a spacious seating design, and large windows for better light and views. They will feature improved accessibility with wider aisles and areas for bicycles. The new low-floor vehicles will increase overall operational flexibility by providing more access to passengers with disabilities. The first low-floor vehicles are scheduled to be ready for revenue service to SacRT by the end of 2023.

Station Conversions

Light rail station platforms will need to be converted to provide access for riders on the new low-floor light rail vehicles. The station platforms are required to be eight inches above the top of rail track to allow for the ramp to deploy from the vehicle to the station platform with the proper slope for passengers to board. Most stations (48 of 53) serving the light rail system do not have platforms that meet the eight-inch requirement and will need to be raised.

Stations constructed after 2006 were designed for low-floor vehicles and will not require modification.

SacRT will upgrade the Gold Line station platform conversions in two phases:

- In the first phase, a portion of the station will be upgraded to allow for a two-car lowfloor train by pouring concrete to raise the platform eight inches above the top of rail track.
- In the second phase, an additional raised platform will be placed adjacent to the Phase 1 platform to accommodate a three-car low-floor train. The construction is expected to be completed by Fall 2023.

Following the completion of Gold Line station platform conversions, the Blue Line station platforms will be converted to accommodate the new low-floor light rail vehicles.

Passing Track Construction

The construction work will start in early Summer of 2022.

Construction is expected to be complete by late 2023. Upon project completion, trains will arrive in, and depart from, downtown Folsom every 15 minutes.

Major Facility Improvements

In 1987, SacRT opened an 18.3-mile light rail system that linked northeastern (Interstate 80) and eastern (Highway 50) corridors with downtown Sacramento. The stations were equipped with mini-high platforms to allow ADA accessibility to the front light rail vehicle only.

Currently, SacRT operates on over 43-miles of track and provides service to 53 stations. Many of the original stations and facilities are still in service and both the technology and design need modernization. This modernization to major facilities includes double-tracking, signal upgrades, station remodeling, and power station replacement, which will improve accessibility and reliability.

Dos Rios Light Rail Station

In December 2018 the Dos Rios Light Rail station project, associated with affordable housing development, was the recipient of grant funds to develop infrastructure projects that achieve major environmental, health, and economic benefits in California's most disadvantaged communities. The future light rail station will be located on North 12th Street in the City of Sacramento and will be served by the Blue line. The station project has gone through preliminary design and environmental clearance and is preparing to begin construction with a projected opening date in 2024.

Watt I-80 Transit Center Improvements Project

Watt I-80 Transit Center Improvements Project includes reconfiguring the east and west stairwells to increase visibility and safety, replacing the east and west elevators, and upgrading to the transit center on Watt Ave by enhancing safety, lighting, seating, and widening the bus loading zone. Currently the project is in Preliminary Engineering with an anticipated design completion of April 2023. CEQA/NEPA has been approved and the new east elevator is completed and operational. The new west elevator is expected to be in operation at the end of April 2022.

5.2.5 Zero Emission Bus Rollout Plan

The Sacramento Regional Transit District (SacRT) Board of Directors adopted a Zero-Emission Bus Rollout Plan in March 2021, which will transition SacRT's bus fleet to 100% zero-emission by 2040.

The California Air Resource Board (CARB) Innovative Clean Transit (ICT) regulation requires all public transit agencies in the State of California to transition from conventional buses (compressed natural gas, diesel, etc.) to zero-emission buses (battery-electric or fuel cell electric) by 2040. The regulation requires a progressive increase of an agency's new bus purchases to be zero-emission buses (ZEBs) based on their fleet size.

By 2040, CARB expects all transit agencies in the state to be operating only ZEBs. To ensure that each agency has a strategy to comply with the 2040 requirement, the ICT regulation requires each agency, or a coalition of agencies ("Joint Group"), to submit a ZEB Rollout Plan ("Rollout Plan") before purchase requirements take effect.

SacRT is categorized as a "Large Transit Agency" under the ICT regulation and must comply with the following requirements:

- January 1, 2023 25 percent of all new bus purchases must be ZE
- January 1, 2026 50 percent of all new bus purchases must be ZE
- January 1, 2029 100 percent of all new bus purchases must be ZE
- January 1, 2040 100 percent of fleet must be ZE
- March 2021 March 2050 Annual compliance report due to CARB

In accordance with the ICT regulation, SacRT will prioritize ZEB purchases and progressively increase the percentage of ZEB purchases over time. Based on initial analysis, the last conventional bus is expected to be purchased in 2028. Early retirement should not be an issue pursuant to the ICT regulation (2040) based on SacRT's future purchases. One potential strategy is to place newly acquired buses on SacRT's longest (distance) blocks. This will ensure that these buses meet the Federal Transit Administration's (FTA) 500,000-mile requirement ("useful life") more rapidly. Table 5.1 presents a summary of SacRT's anticipated bus and shuttle procurements

through 2040. By 2023, 25% of purchases must be ZEB; by 2026, 50% of purchases must be ZEB; and from 2029 onward 100 percent of purchases must be ZEB. SacRT is currently developing a more thorough ZEB transition plan that builds upon the originally adopted rollout plan, which will be complete in Spring 2022.

Table 5.1 Future Bus Purchases (ZEB)

			ZERO	D-EMISSION B	CON	/ENTION	IAL BUSES	
YEAR	TOTAL BUSES	TOTAL ZEB	PCT.	REPLACING ICE	BUS TYPE	TOTAL ICE	PCT.	BUS TYPE
2021	-	-	-	-	-	-	-	-
2022	63	-	-	-	-	63	100%	40'/25'
2023	69	18	26%	12	27'/25'	51	74%	40'/25'
2024	57	15	26%	12	27'/25'	42	74%	40'/25'
2025	47	12	26%	12	32'/27'/25'	35	74%	27'/25'
2026	59	32	54%	32	27'/25'	27	46%	40'/32'/25'
2027	55	28	51%	28	40'/25'	27	49%	25'
2028	117	59	50%	46	40'/32'/25'	58	50%	40'
2029	7	7	100%	4	25'			
2030	44	44	100%	35	40'/27'/25'			
2031	60	60	100%	22	40'/27'/25'			
2032	47	47	100%	40	40'/27'/25'			
2033	46	46	100%		40'/27'/25'			
2034	48	48	100%	41	40'/25'			
2035	71	71	100%	33	40'/32'/25'			
2036	81	81	100%	39	40'/32'/25'			
2037	35	35	100%		27'/25'			
2038	55	55	100%	4	40'/32'/27'/25'			
2039	41	41	100%		40'/27'/25'			
2040	124	124	100%	58	40'/27'/25'			

6.0 STRATEGIC PLANNING AND MARKETING

6.1 Long Range and Strategic Planning

The Sacramento Area Council of Governments (SACOG) has developed a long-range land use vision for the Sacramento region called the Sacramento Region Blueprint (Blueprint). The Blueprint contains the guiding concepts for development of the Metropolitan Transportation Plan (MTP) with a planning period to 2035. Information on the Blueprint may be found at www.sacregionblueprint.org. Based on smart growth principles, the Blueprint promotes developing infill and new communities with more compact communities, a mix of land uses, and an emphasis on public transit, walking, and bicycling. One of the primary Blueprint goals is to increase development where there is existing infrastructure and reduce development in outlying areas. These smart growth principles help to guide the efficient use of land, protect agricultural and open space, and develop more livable sustainable neighborhoods supported by a good transit system. SacRT's long range plans embrace and builds upon these smart growth principles.

6.1.1 Development Review Process

SacRT participates in a development review process with the local cities and county. SacRT's Planning Department coordinates development review with external agencies and applicable departments within SacRT to help build stronger transit supportive projects and identify transit infrastructure needs that may be included in that project's development.

The development review process starts with city and county planners who refer development applications to SacRT planning staff. Through this process, SacRT is given an opportunity to comment on various aspects of projects including:

- Setting aside land for transit facilities;
- Locating development close to transit stops and station;
- Recommending intensification of land uses and supportive retail and office uses to promote ridership;
- Providing a mix of land uses (reducing single-use zoning where possible);
- Improving accessibility to transit by recommending removal of barriers that prohibit direct routes from surrounding land uses to transit stops and stations, and supporting Complete Streets principles;
- Recommending overall design changes that provide the most transit supportive design and uses near stops and stations;
- Reducing project impacts on transit services;
- Incorporating transportation demand management measures; and

Reducing environmental impacts in compliance with the California Environmental Quality
 Act and National Environmental Protection Act.

6.1.2 Transit Oriented Development

SacRT's *Guide to Transit Oriented Development (TOD)* that was approved with the *TransitAction Plan* supports reducing reliance on cars (reducing vehicle miles traveled) in conformance with the regional Blueprint vision. The TOD Guidelines make recommendations for communities within SacRT's service area that will improve transit supportive development within each jurisdiction.

TOD efforts have continued and developed even more since the first set of guidelines were introduced and approved in the *TransitAction Plan*. SacRT partnered with the City of Sacramento to create a TOD ordinance which would regulate certain land uses located on properties within ½ mile of an existing or proposed light rail station.

The TOD ordinance was approved in 2018, became effective in 2019, and was amended in 2020. The purpose of the ordinance is to incentivize transit supportive uses near light rail stations, and to preserve transit areas for appropriate development opportunities. The Ordinance Amendments revised how distance is measured between light rail stations and properties. Distance was originally measured as-the-crow flies or air space, which was amended to change to using existing roads, streets, and pathways.

The ordinance helps ensure that the investments made in our regional transit system are continually supported and utilized to their full extent. The ordinance encourages the following anticipated community benefits:

- Reduce greenhouse gas emissions and create healthier communities through increased transit ridership
- Increase pedestrian access around businesses
- Provide long-term return on investments for landowners
- Provide easy access to goods and services for seniors and other persons with access and functional needs who are unable to drive
- Create more vibrant transit centers and corridors with a mix of pedestrian friendly uses

University/65th Street

In 2019 SacRT closed on the purchase sale agreement of its first transit-oriented development (TOD) property at the University/65th Street transit center. The planned project called the "65th East" project will include college-student housing apartments with ground floor retail and will be adjacent to one of SacRT's busiest transit centers and light rail stations, which is used by

thousands of light rail and bus riders each month. The project also includes reconstruction and modernization of bus stops on 67th and Q Streets, which have already begun construction. The projected project completion date is expected to be in late 2022.

Florin Station Proposed Development Plan

SacRT and its partners have been working with the community on planning what future development of the Florin light rail station excess parking lot and property could look like. SacRT is interested in working with the community in creating a livable, transit-oriented neighborhood that will benefit not only transit users, but also the community around us. In 2018, a national panel of experts from the Urban Land Institute (ULI) visited Sacramento to study the Florin and Meadowview areas and provided a report on the potential areas. Since then, SacRT has received interest from several developers with concepts ranging from market rate housing to partnerships between mixed-income housing and various service providers and businesses. Staff continues to consider joint development requests for this property.

6.1.3 Racial Equity Commitment

Located in one of the nation's most diverse communities, SacRT's actions and service should embrace, nurture, and protect the diversity of our community and riders and ensure they have access to a transit system free from institutional, structural, systemic prejudice, discrimination, bias, and hate. This speaks deeply to our commitment to diversity and social justice, which is one our core values outlined in our 2021-2025 Strategic Plan.

SacRT is committed to ensuring that transit is central to the protection and restoration of community, that we take this moment to transform underserved and systemically marginalized communities' access to resources and opportunities, that everyone has a fair and just means of mobility, and that we engage with our workforce and our transit ridership in a way that is culturally sensitive, authentic, and responsive.

SacRT cultivates a workplace culture that promotes diversity, equality, respect, and justice for all employees, and we cherish the insights it brings to our agency and the diverse communities we serve.

6.2 Service Promotion

Several communication tools including a web page, rider email blasts, brochures, flyers, A-frame signage, monthly passenger newsletter, system map and route specific pocket timetables provide detailed information to passengers and the community about SacRT services. SacRT has also implemented several promotional campaigns and route specific marketing designed to increase

transit awareness and boost ridership in selected neighborhoods along specific corridors. SacRT recognizes that the communities in which it serves are diverse. In compliance with Title VI of the Civil Rights Act of 1964 requirements, different marketing tactics are used to reach customers from diverse cultures, including providing materials in other languages (Spanish, Russian, Chinese, Hmong, etc.).

When major service and/or fare changes are implemented, the SacRT Street Team, consisting of six to eight employees, is mobilized to educate passengers at major bus stops, light rail stations and on-board vehicles.

The Marketing department also conducts several efforts that are designed to increase transit awareness and system ridership. This information is disseminated through:

- "Next Stop News", a monthly passenger newsletter;
- Flyers, interior bus cards, in-vehicle mini-posters, major bus stops and stations, rider alerts, push notifications, public address announcements at light rail stations, digital toolkits, press releases, virtual/in-person meetings and workshops, and at special events;
- Libraries, community activity centers, schools, medical facilities, major employment centers;
- Key stakeholders, transportation management associations, community organization advocacy groups, and
- Social media posts.

6.2.1 Fare Promotions and Incentives

SacRT offers the following discount passes to promote transit ridership:

- RydeFreeRT, which is a fare-free transit program in students in grades TK-12th.
 RydeFreeRT allows youth/students to ride SacRT bus, light rail and SmaRT Ride microtransit service any day, any time with a current RydeFreeRT card.
- Sacramento State/Los Rios Transit Pass: Sacramento State/Los Rios Transit Pass: As described in Chapter 3, SacRT has cooperative agreements with Sacramento State and the Los Rios Community College District to provide discounted student transit passes to enrolled students. Los Rios sStudents may utilize SacRT services using the ZipPass mobile app. with their student identification card and a current registration sticker. Sacramento State students can use their student ID card with accompanying transit sleeve and Sacramento State employees also participate in the program with valid identification.

- Jury Program: The County of Sacramento and SacRT have a program for jurists in order to reduce the need for parking. The Courthouse offers free transit tickets to jurors using SacRT's bus and light rail system to travel to and from the courthouse.
- The Connect Card will add conveniences and offer incentives to ride transit and use the Connect Card.
- Download the ZipPass Mobile Fare App to purchase light rail, bus and SmaRT Ride fare directly from your smart phone.
- Tap to Ride using contactless fare payment technology on light rail.

6.2.2 Customer Service, System Enhancement, and Security

Recent improvements include the following:

- Implementing online trip planning;
- Increasing security personnel and fare inspection;
- Adding video surveillance;
- Partnering for Community Prosecutor program;
- Implementing a program of youth forums within the City of Sacramento addressing security issues on board the transit system; and
- SacRT BusTracker: real-time bus location and arrival information.
- Download the Alert SacRT Safety and Security App to report any issues on the system and receive light rail service alerts.

6.2.3 Accessible Services Outreach

SacRT has prepared several marketing materials to promote its accessible services. Several years ago, SacRT established a Mobility Advisory Council, which consists of persons with disabilities and older adults. The Council advises SacRT's staff on system accessibility features and improvements that are applicable to persons with disabilities and older adults. *Information regarding SacRT's accessible services is available on SacRT's web site.* Signs and information display to guide passengers at SacRT bus stops, light rail stations, transit centers, and on-board buses and light rail vehicles have been designed in accordance with the American with Disabilities Act.

6.2.4 Community Outreach

SacRT has developed partnerships with public agencies and organizations such as Caltrans, the City and County of Sacramento, Sacramento Metropolitan Air Quality Management District, Breathe California, and others. These partnerships enable SacRT to work cooperatively to help improve the Sacramento region's air quality by promoting the use of transit. SacRT also is partnered with Transportation Management Associations, and Property and Business Improvement Districts to provide information about transit to major Sacramento employers.

Pre-pandemic, SacRT typically participated in approximately 90 events annually in the greater Sacramento community, including the Martin Luther King Jr. March and Expo, Black History Month, California Clean Air Day, Earth Day, health fairs, Capitol Bike Fest, Cinco de Mayo, festivals, Pride Festival, Safetyville, transportation fairs and Try Transit events to provide trip planning and transit information. During the pandemic, outreach is now held during virtual events and social media (both paid and owned) posts.

7.0 CONCLUSION

Over the next five years, SacRT is anticipating post-pandemic recovery. Although most services have been slow to recover since 2020 when the pandemic first began, SacRT has seen ridership rebound on some routes and is dedicated to continuing to plan for future services with that small growth in mind. SacRT is also committed to continuing with light rail service expansion on the Green Line and modernizing the entire light rail system with low-floor vehicles and improved station platforms.

Strategic Goals **Mission Vision Values**

Mission

Moving you where you want to go, when you want to go.

Vision

A leader in providing mobility options for our community.

Values

Collaboration

Diversity

Innovation

Respect

Trust

Excellence

Annual **Outcomes** Measurable Goals



Annual Outcomes

- 1. Establish a baseline of customer satisfaction
- 2. Deliver operational excellence across the organization.
- 3. Establish a baseline of the community's perception of SacRT as a trusted partner.
- 4. Improve employee engagement over prior year.







Tactical Activities

Team tactics describe how annual goals will be attained. Primary focus this year is on Customer Satisfaction, Operational Excellence, Community Value, and Employee Engagement

Customer Satisfaction

✓ Establish Baseline for Customer Satisfaction

2. **Operational Excellence**

- ✓ ADA Service Transition
- ✓ Asset Management Planning
- ✓ Capital Improvements Program
- ✓ Develop Key Performance Indicator Standards for Grants
- ✓ Improve Project Management and Performance In Line with Strategic Plan
- ✓ Improve Technology Sources
- ✓ Increase On-Time Performance
- ✓ Increase Vehicle Reliability
- ✓ Proactive Maintenance Planning
- ✓ Procurement Standards
- ✓ Rebuilding Ridership
- ✓ Reduce Cancellations
- ✓ Refine Finance Key Performance Indicator Standards for Various **Decision-Making Processes**
- ✓ Scheduling to Allow Safety Measures and Achievable Schedules
- ✓ Successful Implementation of SMS
- ✓ Successful System Cleanliness Audit





Tactical Activities

Focused team tactics organized according to the four strategic priority areas of the Strategic Plan:

3. **Community Value**

- ✓ Communications Plan and Marketing Campaign
- ✓ Economic Impact in Station Areas (TOD) and Community Benefit
- ✓ Establish Baseline Goals for Police Services Perception with Customers and Employees
- ✓ Long Range Plan

Employee Engagement

- ✓ Employee Engagement and Implementation Program
- ✓ Employee Retention
- ✓ Reduce Risks (Workers Compensation Claims, Accidents, Claims)



This Strategic Plan introduces the SacRT Scorecard, a new tool to measure and monitor performance in key areas identified as essential to success for SacRT.

Performance Scorecard **Performance** Metrics

Quarterly Scorecard Metrics to measure performance according to each of the four strategic priority areas.

Customer Satisfaction

- Customer Perception of SacRT's Value
- Overall Customer Satisfaction
- ▶ On-Time Performance Satisfaction
- System Cleanliness Satisfaction

2. **Operational Excellence**

- ▶ Rebuild Ridership Trust
- System Cleanliness
- Operating Cost Per Vehicle Revenue Hour
- ▶ On-Time Performance
- ▶ In-Service Failures
- Preventable Accidents

Community Value

- ▶ Community Perception of SacRT's Value to the Region
- ▶ Community Perception of Economic Impact to Sacramento Region
- Social Media Engagement
- ▶ Community Perception of Transit Accessibility
- ▶ Economic Impact in Station Areas (TOD) and Community Benefit

Employee Engagement

- % Agree They Receive Timely Feedback on Performance from Supervisor
- % Agree Teamwork is Encouraged and Practiced
- ▶ % Agree They Receive Enough Training to be Their Best at Work
- % Agree They are Overall Happy at Work
- Magree They Have a Good Working Relationship with Those Around Them

Rider Alert Proposed Service Changes

REVISED

February 18, 2019

Additional revisions to plan will be made based on <u>your</u> feedback. Revised plan will be presented to SacRT Board on February 25, 2019. Any changes would take effect minimum 90 days after approval.

Send feedback to: sacrtforward@sacrt.com

moming frequency. Add new fines from Surrise Mail at 62,96, 59, 30 and 72.9 pm. and from Watth-60 at 73.49 and 73.49 m. and from Watth-60 at 73.49 and 73.49 m. and from Watth-60 at 73.49 and 61.69	Rou	te Changes	Route	Changes	Rout	e Changes	Route	e Changes	
PDATED: Eliminate 2x Riverside except for the trips leaving Rush River Dr and Windbridge at 5:29, 6:29, 27-29, and 8:29 a.m. and at 3:29 p.m. and the trips leaving and 5:25 p.m. Change number to #102. Market Dr, and beach to Truse RIA Continue service and 5:25 p.m. Change number to #102. Market Dr, and beach to Truse RIA Continue service for the outbound trip leaving Meadowsiew station at 7:16 a.m. and the inbound trip leaving Meadowsiew station at 7:16 a.m. and the inbound trip leaving Meadowsiew station at 7:16 a.m. and the inbound trip leaving Meadowsiew station at 7:16 a.m. and the inbound trip leaving Meadowsiew station at 7:16 a.m. and the inbound trip leaving Meadowsiew station at 7:16 a.m. and the inbound trip leaving Meadowsiew station at 7:16 a.m. and the inbound trip leaving Meadowsiew station at 7:16 a.m. and the inbound trip leaving Meadowsiew station at 7:16 a.m. and the inbound trip leaving Meadowsiew station at 7:16 a.m. and the inbound trip leaving Meadowsiew station at 7:16 a.m. and the inbound trip leaving Meadowsiew station at 7:16 a.m. and the inbound trip leaving Meadowsiew station at 7:16 a.m. and the inbound trip leaving Meadowsiew station at 7:16 a.m. and the inbound trip leaving Meadowsiew station at 7:16 a.m. and the inbound trip leaving Cottonwood Lane at 3:40 p.m. Change number to #107. No charge seminate at 3:40 p.m. Loss of 8:00 p.m. and 17:00 p.m. Loss of 9:00 p.m. and 17:00 p.m. Loss of 9:00 p.m. and 17:00 p.m. and 18:00 p.m. and 1	1	morning frequency. Add new trips from Sunrise Mall at 6:29, 6:59, and 7:29 p.m. and from Watt/I-80 at 7:04, 7:34, 8:04, and 8:34 p.m. Eliminate trips from Sunrise Mall at 5:14 and 5:44 a.m. and from Watt/I-80 at 5:49 and 6:19 a.m. Eliminate weekend trips from Watt/I-80 at 5:06, 5:36, and 6:06 a.m. Add a Saturday trip leaving Sunrise Mall at 9:11 p.m. Shift Sunday/Holiday trip leaving Watt/I-80 at	west in Natom Sature 7:00 a on Sa station 13 extend service	in Natomas. Eliminate part of existing route through mas. Improve headways to 45 minutes. Add rday/Sunday service with 45 minute frequency from a.m. to 8:00 p.m. Extend north on Truxel Road, west an Juan Road to Duckhorn. From Arden/Del Paso on, new route would go east like existing Route 22 but nd to Butano Dr and El Camino Ave. Discontinue ce on North Market Drive, National Drive, and on	23	Shift trips beginning from Arden/Del Paso station at 9:45 and 10:45 p.m. later approximately 5 minutes for train transfers. Adjust schedules to maintain more even headways and passenger loads. Add outbound trips from approximately 1:30 to 3:00 p.m. to help with heavy passenger loads from Arden/Del Paso to Watt Avenue. Add Saturday morning trip beginning at Arden/Del Paso at 7:48 a.m. Improve Sunday/Holiday		UPDATED: Combine Route 30 and Route 38. Both routes would use J/L Street from Sacramento Valley Station to 39th Street. Route 30 would continue to CSUS as it does today. On weekdays, each route would have 30 minute base frequency. From downtown to 39th Street, weekday customers would be able to catch either #30 or #38, for effective 15-minute frequency. Route 30 would have additional trips from 7:00-8:30 a.m. from Sac Valley and from 2:30 to 5:00 p.m. from CSUS to achieve 15 minute frequency on its	
UPDATED: Eliminate except for the outbound trip leaving Meadowiew station at 7:16 a.m. and the inbound trip leaving Cotronwood Lane at 3:40 p.m. Change name and number to #105 Elsie. Alternate routes include new #56, 67, and 68 and new SmaRT Ride Gerber. UPDATED: Eliminate #6 Land Park except for the outbound trip leaving Cotronwood Lane at 3:40 p.m. Change name and number to #105 Elsie. Alternate routes include new #56, 67, and 68 and new SmaRT Ride Gerber. UPDATED: Eliminate #6 Land Park except for the outbound trip morning trips leaving gruency to 45 minutes from approximately 8:20 a.m. to 7:00 p.m. Add a Strangely Holiday trip from approximately 8:00 a.m. to 7:00 p.m. Stated evening trips that end at Marysville Blvd to Vatt/1-80. UPDATED: Eliminate #6 Land Park except for the outbound trip leaving Blvd. Improve Standay/Holiday service would nave approximately 8:30 a.m. to 7:00 p.m. add add night and the afternoon trips leaving Blvf. Street at 2:07, 3:07, 40.07, 5:07. The 2:07 p.m. trip would begin at Land Park & Vallejo Dr and not run during summer. Change number to #105. When the street is the final trips are constructed and the afternoon trips leaving Blvf. Street at 2:07, 3:07, and 8:10 p.m. to a #308 p.m. to 7:00 p.m. add add night and the afternoon trips leaving Blvf. Street at 2:07, 3:07, and 8:03 p.m. and add night and the afternoon trips leaving Blvf. Street at 2:07, 3:07, and 8:03 p.m. and add night at 2:09, p.m. add street and trips trips and the afternoon trips leaving Blvf. Street at 2:07, 3:07, and 8:03 p.m. and add night at 2:09, p.m. add street and trips are contributed beginning at 3 minutes from 8:00 p.m. and street and trips are contributed beginning at 3 minutes from 8:00 p.m. and 5:00 p.m. and 5:	2	leaving Rush River Dr and Windbridge at 5:29, 6:29, 7:29, and 8:29 a.m. and at 3:29 p.m. and the trips leaving 8th Street and F Street at 7:25 a.m. and 2:25, 3:25, 4:25,	Juan Ì that ci 7:23 a North	Juan Road to Truxel Drive. Detour the two morning trips that currently begin at Arden/Del Paso station at 6:23 and 7:23 a.m. to serve state offices via Gateway Park Dr to North Market Dr, and back to Truxel Rd. Continue service		7:00 p.m. Eliminate route. Area is covered by SmaRT Ride microtransit.	30	own, independent of #38. Reroute from Capitol Mall to L Street. Reroute outbound trips from Sacramento Valley to use H St, and 6th St direct to J St rather than looping back to 3rd St. On Saturdays, every other #30 trip (currently 30-minute frequency) would become a #38 trip. Change weekday trip beginning downtown at 9:10 p.m. to a #38 trip. Eliminate weekday trip	
UPDATED: Eliminate except for the outbound trip leaving Meadowiew station at 7:16 a.m. and the inbound trip leaving Cottonwood Lane at 3:40 p.m. Change name and number to #105 Elsie. Alternate routes include new #56, 67, and 68 and new SmaRT Ride Gerber. UPDATED: Eliminate #6 Land Park except for the morning trips leaving Rush River Dr at 7:13 and 8:13 a.m. and improve Saturday/frequency to 45 minutes from approximately 8:20 a.m., eliminate the trip beginning at Grand/Marysville 8:30 a.m. to 7:00 p.m. Extend evening trips and improve Saturday frequency to 45 minutes from approximately 8:00 p.m. and add only service from approximately 8:00 p.m. and add night service at 60 minute frequency to 140 p.m. to 10:30 p.m. improve Saturday frequency to 45 minutes frequency from 3:00 a.m. to 7:00 p.m. between the trip beginning at 3:55 p.m. Aand improve Saturday frequency to 45 minutes frequency from 3:00 a.m. to 7:00 p.m. Extend evening trips that end at Marysville Bivd to Watt/l-80. UPDATED: Extend route south to City College. Improve midday frequency to every 45 minutes, with peak-hour frequency remaining at 30 minutes, improve Saturday frequency control on Watt Ave to Elverta Rd. UPDATED: Extend route south to City College. Improve midday frequency to 45 minutes, with peak-hour frequency remaining at 30 minutes, improve Saturday frequency control frequency frequency from 5:00 p.m. and 6:00 p.m. an	3	Change number to #103. No other changes.	_			Sunrise Mall. New route would go from Mercy San			
67, and 68 and new SmaRT Ride Gerber. UPDATED: Eliminate #6 Land Park except for the morning trips leaving Rush River Dr at 7:13 and 8:13 a.m. to 7:00 p.m. Extend evening trips and the afternoon trips leaving 8th/F Street at 2:07, 3:07, 4:07, 5:07. The 2:07 p.m. trip would begin at Land Park & Vallejo Dr and not run during summer. Change number to #106. 19 Change number to #107. No other changes. UPDATED: Extend route south to City College. Improve midday frequency to 45 minutes, with peak-hour frequency remaining at 30 minutes, lmprove Saturday. Holiday service at 60 minute frequency until approximately 8:00 p.m. and dominate work of minutes until approximately 8:00 p.m. and forminutes from approximately 8:00 p.m. and forminutes sumit perpoximately 8:00 p.m. and forminutes from approximately 8:00 p.m. and forminutes sumit perpoximately 8:00 p.m. and forminutes sumit perpoximately 8:00 p.m. and forminutes until approximately 8:00 p.m. and form of the saturday frequency to 45 minutes until discount perpoximately 8:00 p.m. and forminutes until discount perpoximately 8:00 p.m. and forminutes from approximately 8:00 p.m. and forminutes sumit perpoximately 8:00 p.m. and forminutes until discount perpoximately 8:00 p.m. and forminutes until discount perpoximately 8:00 p.m. and form of the sum of the su	5	Meadowview station at 7:16 a.m. and the inbound trip leaving Cottonwood Lane at 3:40 p.m. Change name and	Richa from 8 15 Arden	Richards Blvd. Improve Saturday frequency to 30 minutes from 8:00 a.m. to 7:00 p.m. Add a Sunday/Holiday trip from 15 Arden/Del Paso at approximately 8:20 a.m., eliminate the trip beginning at Grand/Marysville at 8:55 p.m., and improve Sunday/Holiday frequency to 45 minutes from approximately 8:30 a.m. to 7:00 p.m. Extend evening trips that end at Marysville Blvd to Watt/I-80. UPDATED: Add one Saturday/Sunday morning trip in each direction beginning an hour earlier on Saturdays and Sundays. New routing from Norwood Ave, east on Bell Ave,	continuing onto Van Mare Louis/Orlando transit cen entire length of the route.	continuing onto Van Maren Ln, north on Auburn Blvd to Louis/Orlando transit center. All trips would operate the entire length of the route. Weekday service would have		beginning at CSUS at 9:23 p.m. Last trip from CSUS will remain at 9:53 p.m. Add extra eastbound trips beginning downtown between 7:00 and 8:00 a.m.	
UPDATED: Eliminate #6 Land Park except for the morning trips leaving Rush River Dr at 7:13 and 8:13 a.m. and the afternoon trips leaving 8th/F Street at 2:07, 3:07, 4:07, 5:07. The 2:07 p.m. trip would begin at Land Park & Vallejo Dr and not run during summer. Change number to #106. 7 Change number to #107. No other changes. UPDATED: Extend route south to City College. Improve midday frequency to every 45 minutes, with peak-hour frequency to 85 minutes. Add Sunday/Holiday service at 60 minute frequency to 4:07, 5:07. The 2:07 p.m. trip would begin at Land Park & Vallejo Dr and not run during summer. Change number to #106. UPDATED: Extend route south to City College. Improve midday frequency to every 45 minutes, with peak-hour frequency to every 45 minutes, with peak-hour frequency to 45 minutes. Add Sunday/Holiday service at 60 minute frequency trom 7:00 a.m. to 8:00 p.m. and 60 minute frequency from 7:00 a.m. to 8:00 p.m. at 60 minutes frequency from 7:00 a.m. to 8:00 p.m. at 60 minutes frequency on from 8:00 p.m. to 10:30 p.m. at 60 minutes frequency on from 8:00 p.m. to 10:30 p.m. at 60 minutes frequency on from 8:00 p.m. to 10:30 p.m. at 60 minutes frequency. Improve Saturday frequency to 30 minutes until 6:00 p.m. at 60 minute frequency. Add Sunday/Holiday service at 60 minute frequency from 7:00 a.m. to 8:00 p.m. at 60 minutes until approximately 8:00 p.m. at 60 minutes until approximately 8:00 p.m. and 60 minutes until approximately 8:00 p.m. at 60 minutes until approximately		to the state of th	impro		25	8:00 p.m. and hourly service from approximately 8:00	33		
and the afternoon trips leaving 8th/F Street at 2:07, 3:07, 5:07. The 2:07 p.m. trip would begin at Land Park & Vallejo Dr and not run during summer. Change number to #106. 7 Change number to #107. No other changes. UPDATED: Extend route south to City College. Improve midday frequency to every 45 minutes, with peak-hour frequency remaining at 30 minutes. Improve Saturday service from 7:00 a.m. to 8:00 p.m. with 45 minutes. Add Sunday/Holiday service from 7:00 a.m. to 8:00 p.m. with 45 minutes frequency. City 10 clege extension would run from 7th St, west on P St, south on Thy St, west on P St, south on Riverside Blvd, east on 8th Ave, south on Land Park Dire, east on Sunday, south on Earth Park Dire, east on Sunday, south on Earth Park College station. In northbound direction, use 5th Street		morning trips leaving Rush River Dr at 7:13 and 8:13 a.m.				minutes until approximately 8:00 p.m. and add night		Eliminate route except for morning trips beginning at 6:03, 7:03, and 8:03 a.m. and evening trips beginning at 2:30, 3:20, 4:20, and 5:20 p.m., with departure times	
The control of the frequency of the final terms of the frequency of the from 7:00 a.m. to 8:00 p.m. with 45 minutes frequency. City of the from 7:00 a.m. to 8:00 p.m. with 45 minute frequency. City of the from 7:00 a.m. to 8:00 p.m. with 45 minute frequency. City of the from 7:00 a.m. to 8:00 p.m. with 45 minute frequency. City of the from 7:00 a.m. to 8:00 p.m. with 45 minute frequency. City of the from 7:00 a.m. to 8:00 p.m. with 45 minute frequency. City of the from 7:00 a.m. to 8:00 p.m. with 45 minute frequency. City of the from 7:00 a.m. to 8:00 p.m. with 45 minute frequency. City of the from 7:00 a.m. to 8:00 p.m. with 45 minute frequency. City of the from 7:00 a.m. to 8:00 p.m. with 45 minutes frequency. City of the frequency of the fre	6	4:07, 5:07. The 2:07 p.m. trip would begin at Land Park & Vallejo Dr and not run during summer. Change number to	directi 10 Sunda			10:00 p.m. Add Sunday/Holiday service at 60 minute frequency from 7:00 a.m. to 8:00 p.m.	34	subject to change. Begin 2:30 p.m. trip from F Street and 29th Street. Change number to #134. Realign bus route off of Coloma Way and Pala Way to use new 53rd Street extension through former Sutter Hospital site.	
UPDATED: Extend route south to City College. Improve midday frequency to every 45 minutes, with peak-hour frequency remaining at 30 minutes. Improve Saturday frequency to 45 minutes. Add Sunday/Holiday service from 7:00 a.m. to 8:00 p.m. with 45 minute frequency. City 11 College extension would run from 7th & F Streets, south on 7th St, west on P St, south on 3rd St, east on Broadway, south on Riverside Blvd, east on 8th Ave, south on Land Park Drive, east on Sutterville Rd to City College station. In northbound direction, use 5th Street	7	Change number to #107. No other changes.	2nd S	2nd St, east on M St, to Oak St, 10th St, east on O St,				upon construction. East Sacramento will also be	
frequency remaining at 30 minutes. Improve Saturday frequency to 45 minutes. Add Sunday/Holiday service from 7:00 a.m. to 8:00 p.m. with 45 minute frequency. City Operate all trips the full length of the route from 3rd Street from 3rd Str					evening hours from 7:00 p.m. to 8:00 p.m. at 30 minute	evening hours from 7:00 p.m. to 8:00 p.m. at 30 minute		UPDATED: Combine Route 30 and 38. New Route 38	
South on Land Park Drive, east on Suiterville Rd to City College station. In northbound direction, use 5th Street Sunrise Mall at 6:12 a.m. Sunrise Mall at 6:12 a.m. Eliminate route. Customers may use Route 21 or 75 as leaving approximately 8:30 p.m. Add a an alternative	11	frequency remaining at 30 minutes. Improve Saturday frequency to 45 minutes. Add Sunday/Holiday service from 7:00 a.m. to 8:00 p.m. with 45 minute frequency. City College extension would run from 7th & F Streets, south on 7th St, west on P St, south on 3rd St, east on Broadway, south on Riverside Blvd, east on 8th Ave,	Mathe Elimin 21 5:11, a Opera appro	Is station to Louis/Orlando transit center. weekday trips beginning at Sunrise Mall at 4:41, 5:41 a.m. and leaving Mather station at 5:22 a.m. t 45 minute frequency on Saturdays until tely 8:00 p.m. and 60 minutes until approximately	26	minutes until 6:00 p.m. Extend Saturday hours to 10:00 p.m. at 60 minute frequency. Add Sunday trips from Watt/Elverta around 7:30 a.m. and 7:00 p.m. and from 65th St station at 7:29 a.m. and 6:29, 7:29, and 8:29		would run on J/L Streets from 3rd Street to 39th St, south on 39th Street, southeast on Stockton Blvd, east on Broadway, and north on 65th St to the Gold Line. Or weekdays, improve Route 38 frequency to 30 minutes from 6:30 a.m. to 8:30 p.m. with 60 minute frequency for the last trip of the night, leaving downtown between	
frame Dissability to Otherst to Otherst		College station. In northbound direction, use 5th Street	Sunris					leaving approximately 8:30 p.m. Add a Saturday trip leaving Downtown Sacramento around between 9:00	
from Broadway to Q Street, to 8th Street. 22 UPDATED: Combine with Route 13. and 9:30 p.m.		ironi broadway to Q Street, to 8th Street.	22 UPDA	22 UPDATED: Combine with Route 13.					
							47	Eliminate route due to redundancy with nearby routes. Area is served by Routes 56, 67, and 81.	





Rider Alert Proposed Service Changes

REVISED
February 18, 2019

and from 9:00 a.m. to 7:00 p.m. in the westbound

UPDATED: Reroute from Mission Ave, Engle Rd,

Eastern Ave, Edison Ave, Pasadena Ave, and Winding

Way to Walnut Ave and Winding Way. Improve weekend

direction.

frequency to 45 minutes.

Additional revisions to plan will be made based on <u>your</u> feedback. Revised plan will be presented to SacRT Board on February 25, 2019. Any changes would take effect minimum 90 days after approval.

Send feedback to: sacrtforward@sacrt.com

Rout	e Changes	Route	e Changes	Route	Changes	Route	Changes
51	UPDATED: Improve Saturday frequency to 20 minutes from 9:30 a.m. to 12:00 p.m. Add Saturday trips beginning from Florin Towne Centre at 6:44 and 7:44 p.m. Improve Sunday/Holiday frequency from 30 to 20 minutes from 9:30 a.m. to 4:30 p.m.		UPDATED: Reroute from 44th St to MLK Blvd from 14th Ave to Fruitridge Rd. Reroute from Steiner Dr to Stockton Blvd via 47th Ave. Extend route south to cover Route 55. On Stockton Blvd from Elder Creek continue south on Stockton, east on Florin Rd, south on Palmer House Dr, east on Scottsdale Dr, south on Power Inn		UPDATED: Realign north end of route. From Watt/I-80 station go north on Watt Ave, east on Don Julio Dr, north on Walerga Rd, and west on Elverta Rd to Watt Ave. Run #84 on La Riviera Dr and Folsom Blvd on weekdays only. Use Watt Ave on weekends. Improve weekday frequency to 30 minutes from 6:00 a.m. to		UPDATED: Reroute from Elkhorn Blvd, Greenback Ln, and Auburn Blvd to Louis/Orlando via Andrea Blvd, Tupelo Blvd, Antelope Road, and Auburn Blvd. Improve Saturday frequency to 45 minutes. Add Saturday/Sunday trips beginning at Louis/Orlando around 7:35 a.m. and 7:35 p.m. and beginning at
54		56, #67, ⁶⁸ R new A D	Rd, west on Gerber Rd, south on Stockton, west on Elsie Ave and south to Cosumnes River College via Valley Hi Dr, Wyndham Dr, and Bruceville Rd. Add two	84	approximately 8:00-8:30 p.m. from Watt/Manlove and add an additional two hours of service at 60 minute		Watt/l-80 around 7:14 and 8:14 p.m.
	SmaRT Ride microtransit service.				frequency. Add Saturday trips from Watt/Manlove station at 7:03 and 7:37 a.m., and at 30 minute frequency until 6:03 p.m., with hourly trips at 6:03, 7:03,	95	Combine with #93.
55	UPDATED: Eliminate route and extend #68 south to cover on slightly different routing.		southbound trips to improve weekday evening frequency to 30 minutes. Improve Saturday frequency to 30			103	Change number to #193. No other changes.
			minutes.	8:03, and 9:03 p.m. and from Watt/Elverta at arou 7:43, 8:13, and 8:43 a.m., at 30 minute frequency		109	No changes.
56	UPDATED: Reroute to Brookfield Dr and Franklin Blvd from Meadowview Rd west of Franklin Blvd. Improve Sunday frequency to 45 minutes. UPDATED: Combine with parts of Route 2 and 65 and	72	UPDATED: Add a Saturday/Sunday morning trip from Mather/Mills station at 7:25 a.m. Add Saturday trips from Mather at 7:25 and 8:25 p.m. and from Manlove at 8:02 p.m. Add a Sunday trip from Mather at 7:25 p.m. and		6:43 p.m., and at 7:43 and 8:43 p.m. Add Sunday service with 60 minute frequency beginning in both directions at 7:00 a.m. with last trips in both directions beginning around 8:00 p.m.		New route from College Greens station to Belvedere Ave at Florin-Perkins Road, with one morning trip arriving at Belvedere at 7:45 a.m. and one afternoon trip departing Belvedere at 4:15 p.m.
	improve frequency. Eliminate service east of Power Inn Rd and to the Gold Line (riders may transfer to #81 at 65th		trips from Manlove at 7:02 and 8:02 p.m.		UPDATED: Add weekday trips from Downtown		
		74	UPDATED: Combine with Route 75.		Sacramento at 6:57, 7:57, and 9:27 p.m. Improve Saturday/Sunday frequency to 45 minutes. Add Saturday trips leaving downtown at 9:05 p.m. and	170-173 No changes.	
	St). From Fruitridge Rd and Power Inn Rd, extend route south on Power Inn, west on Elder Creek Rd, south on	-	UPDATED: Combine with parts of Routes 28 and 74.			175-177	7 No changes.
61	75th St, west on Lawnwood Dr, south on Briggs Dr, west on Florin Road to Florin Towne Centre. From Fruitridge Rd at South Land Park Drive, extend south on South Land Park Dr, west on 43rd Ave, continuing on southbound	₹d	Improve weekday frequency to 30 minutes. Extend weekend hours to 8:00 p.m. New route would go from Butterfield station to Mather station via Folsom Blvd, then continue through Mather Park and parts of Rancho	86 n	leaving Marconi station at 9:11 p.m. Add one hour earlier morning service in each direction on Sundays and extend Sunday hours to 8:00 p.m.		Add SmaRT Ride on-demand microtransit service in the area bounded by Power Inn Road, Gerber Road, the Union Pacific Railroad, and Calvine Road from
	Riverside Blvd, east on Florin Rd, south on Gloria Drive, south on Rush River Dr to Pocket Transit Center. Improve		Cordova via Mather Field Rd, Rockingham Dr, Old		UPDATED: Add weekday evening trips from 65th St	Gerber	7am to 7pm Monday-Friday with non-stop connections to Cosumnes River College station.
weekda Saturda 7:00 a.r p.m. Ma	weekday frequency from 30 minutes until 7:00 p.m. Add Saturday/Sunday service with 45 minute frequency from		Placerville Rd, Schriever Rd, Armstrong Rd, Bleckley St, McCuen Blvd, Femoyer St, International Dr, Data Dr, and Capital Center Dr.	87	station at 7:30, 8:30, and 9:00 p.m. and from Marconi station at 7:33 p.m. Improve Saturday/Sunday frequency to 45 minutes. Add Sunday trips from 65th St		
	7:00 a.m. to 7:00 p.m. and 60 minute frequency to 8:00 p.m. Maintain two peak-hour shuttle trips on Florin-Perkins Rd (See Route 161).	80	Eliminate route. Watt Ave and North Highlands would be covered by new #26 and #84.		station at around 6:27, 7:27, and 8:27 p.m. and from Marconi station at around 7:26 and 8:26 a.m. and 7:26 and 8:26 p.m.		Maps and more info available at:
62	UPDATED: Reroute to L Street from Capitol Mall in Downtown Sacramento. Reroute from 13th St to South Land Park Dr via 43rd Ave. Add Sunday service with 60	81	UPDATED: Improve Sunday frequency to 30 minutes from 8:30 a.m. to 5:00 p.m. in the eastbound direction and from 9:00 a.m. to 7:00 p.m. in the westbound		UPDATED: Add weekday trips beginning in Downtown Sacramento at 6:55 and 9:25 p.m. Improve Saturday	www.sacrt.com/sacrtforward	





Land Park Dr via 43rd Ave. Add Sunday service with 60

UPDATED: Reroute off of Florin Rd and instead continue

south on Franklin Blvd from Florin Rd to Mack Rd, east on

Mack, south on Valley Hi, and south to Cosumnes River College via Valley Hi, Wyndham, and Bruceville. Add two southbound trips and one northbound trip to improve weekday evening frequency to 30 minutes. Improve Saturday frequency to 30 minutes and add a Saturday trip

minute frequency from 7:00 a.m. to 9:00 p.m.

65 UPDATED: Combine with Routes 61 and 67.

from Arden Fair Mall at 9:22 p.m.

frequency to 45 minutes. Improve Sunday frequency to

add a Saturday trip beginning downtown at 9:12 p.m.

Add a Sunday trip beginning at Arden/Del Paso station

45 minutes from through 7:00 p.m. Eliminate the Saturday trip beginning in downtown at 6:15 a.m. and

around 7:46 a.m.

		Sacramento County - Crime	Transit Needs Comments	Appendix 6
	Not An Unmet Transit Need	Unmet Transit Need that is not Reasonable to Meet at this time	Unmet Transit Need that is Reasonable to Meet	Comments
		nable to meet in the cities of Elk Grove, Galt, Isletor le cities of Citrus Heights, Folsom, Rancho Cordova a	·	County that is not in the SRTD or in the Sacramento Regional Transit District (incl.
				All operational comments are shared with the transit operators, and/or the appropriate jurisdiction.
Sacramento County Elk Grove	e-tran needs fixed route service between Elk Grove City Limits and the Delta Shores Shopping Center. Currently, no fixed route service is available at Delta Shores by any transit provider.			The Delta Shores Shopping Center is outside the operational jurisdiction for etran. If e-tran were to supply service they would need to work something out with SacRT. There is not demonstrated demand for service from Elk Grove to Delta Shores Shopping Center. This is not an unmet transit need.
	e-tran needs improved weekend/holiday fixed route bus service.			There is very little expressed demand for Sunday or holiday services. This is not an unmet transit need.
Galt	The SCT/Link route 99 does not currently run on weekends and many need direct access to medical facilities not available in Galt and connection to RT services at Cosumnes River College 7 days per week. No need to change route.			SCT/Link is struggling to restore service that was reduced due to the COVID-19 pandemic. There is currently not sufficient demand for regular service with social distancing, nor is there expressed demand for additional weekend service. This is not an unmet transit need.
	Consider adding additional routes to your SCT/Link- Galt to Sacramento Commuter Express to accommodate commuters with 7:00 AM start times in the downtown Sacramento area.			Current schedule have 6:25 AM bus leaving Galt City Hall arrives in downtown at 7 AM. Earliest Galt departure times already have seen a steep decline ridership due to the COVID-19 pandemic. This is not an unmet transit need.
	SCT/Link needs to provide more busses to the Sacramento downtown area earlier in the morning to accommodate earlier start times like 6:30 and 7 AM.			Current schedule have 6:25 AM bus leaving Galt City Hall arrives in downtown at 7 AM. Earliest Galt departure times already have seen a steep decline ridership due to the COVID-19 pandemic. This is not an unmet transit need.
	Currently, they [SCT/Link] offer a 6:35 a.m. and 7:05 a.m. departure from Galt Twin Cities park and ride. Ideally, a 5:30 a.m. or 6:00 a.m. departure would create more flexibility and a less crowded bus.			The 6:35 AM bus gets riders to downtown Sacramento by 7 AM. The earliest departure times on Galt to Sacramento Commuter route have seen the steepest declines in ridership. There is not sufficient demand to sustain earlier service starts. This is not an unmet transit need.

		Sacramento Sounty - Sinne	Transit Recas Comments	дррении о
		Unmet Transit Need that is not Reasonable to	Unmet Transit Need that is Reasonable to Meet	
<u> </u>	Not An Unmet Transit Need	Meet at this time	Unmet Transit Need that is Reasonable to wieet	Comments
SRTD (incl. portions of Unincorporated Sacramento County)	Service to all medical facilities needed.			This is not an unmet transit need.
	The Kaiser facility on Howe Avenue and Munroe is in the same area (near Morse Avenue), but there is no fixed route or SmaRT Ride service. This could be resolved by rerouting RT route 82 from the 65th Street light rail station and American River College onto Fair Oaks Blvd. from Howe to Morse Ave. to Cottage Ave. as it does today. There is also a Vitalant blood donation facility on Fair Oaks and Morse.			The Kaiser facility near Howe and Munroe is currently served by multiple SacRT bus routes (26, 82 and 87). This is not an unmet transit need.
		More bus service is needed in unincorporated Sacramento County (Vineyard area), preferably along Elk Grove-Florin Road north of Calvine Road would help service the area. Currently the closest service is offered by e-tran and is at least a 30 minute walk away.		This comment refers to the Vineyard area as "along Elk Grove-Florin Road north of Calvine Road", which is currently not served by fixed-route transit. Not reasonable to meet at this time due to lack of operational funding, and unknown ridership demand. Sacramento County and SacRT have an agreement and are preparing to serve the Vineyard area with transit service covered by development fees at a date TBD. This is an unmet transit need that is not reasonable to meet.
	Commuter rail from the eastern portion of unincorporated Sacramento County (Vineyard	Light rail should come further east into unincorporated Sacramento County (Vineyard area).		This comment refers to the Vineyard area as "along Elk Grove-Florin Road north of Calvine Road", which is currently not served by fixed-route transit. Not reasonable to meet at this time due to lack of operational funding, and unknown ridership demand. Sacramento County and SacRT have an agreement and are preparing to serve the Vineyard area with transit service covered by development fees at a date TBD. This is an unmet transit need that is not reasonable to meet. SacRT does not currently operate commuter rail service; see comments for #11 and #12.
	area) to the City of Elk Grove would be helpful.			This is not an unmet transit need.

		Sacramento County - Onne	at transit needs Comments	Appendix C
	Not An Unmet Transit Need	Unmet Transit Need that is not Reasonable to Meet at this time	Unmet Transit Need that is Reasonable to Meet	Comments
	A new "South Sacramento East Farm to Future SmaRT Ride" Zone that would cover 65th Street on the west, Folsom Boulevard on the north, South Watt Avenue on the east, and Florin Road on the south operating from 8 AM to 5 PM M-F.			This is not an unmet transit need.
	New route 9: Sierra College/Hazel Local Bus Route would be operated cooperatively by Placer County Transit and Sacramento RT (similar to the YCTD & SacRT operated "Causeway Connection") and would travel hourly M-F in the north-south direction along Sierra College Boulevard/Hazel Avenue between Sierra Community College and the Hazel Light Rail Station.			Sierra Community College is outside SacRT's service area; currently served by Roseville Transit, and Placer County Transit that allows a transfer to SacRT light rail at Watt Avenue/I-80. This is not an unmet transit need.
	RT routes 30 and 38 should be extended west and north to the Sacramento International Airport and replace western terminus of routes 51 and 62 at the Sacramento Valley Station.			SacRT currently has planned service to the Sacramento International Airport (Route 142), although it is temporarily suspended due to COVID-19. Yolobus currently serves the Airport with stops in downtown Sacramento. This is not an unmet transit need.
SRTD (incl. portions of Unincorporated Sacramento County)	RT route 13 would serve the Sacramento International Airport to Arden Del Paso.			The Arden Del Paso light rail station currently provides light rail service and is a transfer point for multiple bus routes. The Airport currently has planned service (Route 142) although it is temporarily suspended due to COVID. This is not an unmet transit need.
	Restore service along Elk Horn Blvd. to serve the north Sacramento area.			SacRT provides fixed-route bus service at Elkhorn Blvd. and Dry Creek Rd. (Route 19). This is not an unmet transit need.
	When will planned changes in SmaRT Ride service take place?			Discussions regarding potential changes to SmaRT Ride services are on-going and no final decisions have been made. RT will share the implementation date(s) once finalized. This is not an unmet transit need.
	Split existing RT route 13 at the Arden/Del Paso Station operating a new Local Route 29 from the Arden/Del Paso Station to the existing eastern terminus on Butano Drive at El Camino Avenue - near Watt Avenue.			This is not an unmet transit need.

		Sacramento County - Onine	et Transit Needs Comments	Appendix C
	Not An Unmet Transit Need	Unmet Transit Need that is not Reasonable to Meet at this time	Unmet Transit Need that is Reasonable to Meet	Comments
	Extend remaining portion of the RT route 13 service from El Centro Road and Del Paso Road to the Sacramento International Airport.			This is not an unmet transit need.
	RT route 23 weekday morning reverse commute trips (Arden/Del Paso to Citrus Heights) should be added at 5:23 AM and at 5:53 AM allowing riders to connect with other early morning routes like route 26 and route 82 that already operate early morning service prior to 6:00am.			This is not an unmet transit need.
	Realign RT route 23 service in the City of Citrus Heights to travel north of Greenback Lane from San Juan and Greenback via Sylvan Road and Auburn Boulevard to the Louis/Orlando Transit Center.			This is not an unmet transit need.
	Route 25 needs early morning weekday reverse commute service starting no earlier than 5 AM at the Marconi/Arcade LRT station to make connections with other early morning routes like Route 26 and Route 82.			This is not an unmet transit need.
	Permanently discontinue Route 142 (Airport Express) due to both low ridership between January 5, 2020 and March 22, 2020, and because this route was just downtown to Airport and back downtown again.			This is not an unmet transit need.
SRTD (incl. portions of Unincorporated Sacramento County)	Route 30 should provide the service between Sacramento International Airport and either the Sacramento State Esplanade and the University/65th Street Light Rail Station with a span of hours matching the previous route 142, including discontinuing service at the Sacramento Valley Station.			This is not an unmet transit need.

		Sacramento County - Onne	et Transit Needs Comments	Appendix C
	Not An Unmet Transit Need	Unmet Transit Need that is not Reasonable to Meet at this time	Unmet Transit Need that is Reasonable to Meet	Comments
	Route 38 should provide the service between Sacramento International Airport and either the Sacramento State Esplanade and the University/65th Street Light Rail Station with a span of hours matching the previous route 142, including discontinuing service at the Sacramento Valley Station.			This is not an unmet transit need.
	RT route 51 provide service to the Sacramento Valley Station.			This is not an unmet transit need.
I	RT route 56 provide service to the Sacramento Valley Station.			This is not an unmet transit need.
	RT route 62 provide service to the Sacramento Valley Station.			This is not an unmet transit need.
	New RT route 80 would travel from Auburn Boulevard at Greenback Lane along the Greenback/Elkhorn Corridor to Sacramento International Airport, with the potential to service the new Natomas Amtrak San Joaquins Station.			This is not an unmet transit need.
	RT route 87 should start service operating beginning at the Marconi/Arcade Station to the University/65th Street Station at 6 AM to avoid missing connections to other routes.			This is not an unmet transit need.
	SmaRT Ride should service the Delta Shores shopping center.			This is not an unmet transit need.

		Sacramento County - Unme	t Transit Needs Comments	Appendix C
	Not An Unmet Transit Need	Unmet Transit Need that is not Reasonable to Meet at this time	Unmet Transit Need that is Reasonable to Meet	Comments
	SacRT routes operating in Folsom should run on weekends, especially to recognize that light rail runs to/from the City on weekends and that there are many "activities of daily living" destinations that the riding public cannot access on weekends due to lack of service.			Folsom currently has light rail service on the weekends. This is not an unmet transit need.
SRTD (incl. portions of Unincorporated Sacramento County)	SacRT should explore extending SmaRT Ride service hours on all existing zones to 10pm and to all days of the week, and not solely on weekdays only.			This is not an unmet transit need.
	Extend light rail to North Natomas, and to the airport, to give people a more environmentally responsible and affordable way to commute and travel for other necessary trips, as well as for recreation post pandemic.			North Natomas currently has transit service (multiple bus routes and SmaRT Ride microtransit service). SacRT has plans for the Green Line light rail extension through North Natomas to the Airport; however, no funding has been identified at this time. This is not an unmet transit need.
	Busses from/to North Natomas are slow and also are subject to traffic congestion so frequently takes more than twice to three times as long as driving to downtown Sacramento.			This is not an unmet transit need.
	Need more direct service between suburbs, like Carmichael and Fair Oaks, that do not require long bus rides with multiple transfers.			This is not an unmet transit need.
	There is a need for a bus to connect the community in the area of Bell Road and Marysville Blvd. to the Watt Avenue light rail station, since currently riders from that area have to walk 15-20 minutes to Grand Ave. to catch a bus crossing two freeway on and off ramps there and back.			Bell Road and Marysville Blvd. are currently serviced by microtransit, and the Watt I-80 light rail station currently has light rail service. This is not an unmet transit need.

		- Judiumonto Jounty Jimit		уфронал о
	Not An Unmet Transit Need	Unmet Transit Need that is not Reasonable to Meet at this time	Unmet Transit Need that is Reasonable to Meet	Comments
	Workers and other riders need expanded SmaRT Ride service to connect to the College Greens light rail station since bus serve was discontinued east of Power Inn.			The College Greens light rail station currently has light rail service, and there is currently SmaRT Ride microtransit service east of Power Inn.
	The RT Route 106 which only operates on a peak schedule inbound & outbound and makes it difficult to access necessary trips, grocery store, etc.			There are multiple other bus routes within walking distance of this commenter's location that will allow access to multiple destinations, including grocery stores. This is not an unmet transit need.
SRTD (incl. portions of Unincorporated Sacramento County)	Promote multicounty partnership service between Hazel LRT and Sierra College (SacRT and PCT) using the successful partnership between YCTD and SacRT for Causeway Connection hourly service as an example.			Operational comments are not analyzed as part of the unmet transit needs process, and are passed on to transit agencies to share with the appropriate departments. This is not an unmet transit need.
SRTD (incl. portions of Unincorporated Sacramento County)	Two potentially good Connect Card purchase locations are the "Sac State Downtown" campus and the Sacramento State Main Campus too, if they aren't doing it already.			Operational comments are not analyzed as part of the unmet transit needs process, and are passed on to transit agencies to share with the appropriate departments. This is not an unmet transit need.
	SacRT and YCTD that cooperate in operating the "Causeway Connection" Route 138, and need to be on the same page with regards to operating the "Causeway Connection" on Dr. Martin Luther King Day and Presidents' Day. Preferably operating on both days as regular weekday service.			Operational comments are not analyzed as part of the unmet transit needs process, and are passed on to transit agencies to share with the appropriate departments. This is not an unmet transit need.
	Kaiser hospital on Morse Ave. will be moving to the railyards and service directly to the hospital will be needed.			Operational comments are not analyzed as part of the unmet transit needs process, and are passed on to transit agencies to share with the appropriate departments. This is not an unmet transit need.

		Unmet Transit Need that is not Reasonable to		···
	Not An Unmet Transit Need	Meet at this time	Unmet Transit Need that is Reasonable to Meet	Comments
	My family member works in downtown and would use the train if there were more park and ride lots available.			Operational comments are not analyzed as part of the unmet transit needs process, and are passed on to transit agencies to share with the appropriate departments. This is not an unmet transit need.
	Buses don't come often enough and don't go enough places.			Operational comments are not analyzed as part of the unmet transit needs process, and are passed on to transit agencies to share with the appropriate departments. This is not an unmet transit need.
	It would be so helpful if there were more intercity transit, that does not require a transfer, as well.			Operational comments are not analyzed as part of the unmet transit needs process, and are passed on to transit agencies to share with the appropriate departments. This is not an unmet transit need.
	Should a recommendation come about moving annexation of the e-tran service area by SacRT forward, then route numbering must be addressed to eliminate rider confusion.			Operational comments are not analyzed as part of the unmet transit needs process, and are passed on to transit agencies to share with the appropriate departments. This is not an unmet transit need.
	SacRT needs to review the safety at transit stops.			Operational comments are not analyzed as part of the unmet transit needs process, and are passed on to transit agencies to share with the appropriate departments. This is not an unmet transit need.
	SacRT needs to be able to make sure that some of these stops are able to withstand some of the climate that we have here in Sacramento (for example the rainy season or the summer months).			Operational comments are not analyzed as part of the unmet transit needs process, and are passed on to transit agencies to share with the appropriate departments. This is not an unmet transit need.
SRTD (incl. portions of Unincorporated Sacramento County)	Install more dedicated bus lanes/pull outs for busses to pick up passengers quicker than making people walk in the street to get on the bus.			Operational comments are not analyzed as part of the unmet transit needs process, and are passed on to transit agencies to share with the appropriate departments. This is not an unmet transit need.

			t transit needs comments	Аррения О
	Not An Unmet Transit Need	Unmet Transit Need that is not Reasonable to Meet at this time	Unmet Transit Need that is Reasonable to Meet	Comments
c p h	Some of the drivers don't have the best customer service and that some drivers have not protected people via from mentally ill people or nomeless that get on either the light rail or RT pusses.			Operational comments are not analyzed as part of the unmet transit needs process, and are passed on to transit agencies to share with the appropriate departments. This is not an unmet transit need.
ri o a	Seniors 75 years old and older should be able to ide free on all buses and trains allowing many on fixed incomes to maintain their independence a little longer and take care of themselves while hey are still able.			Operational comments are not analyzed as part of the unmet transit needs process, and are passed on to transit agencies to share with the appropriate departments. This is not an unmet transit need.
(ı ir	When Regional Transit gets more funding maybe a tax measure in 2022), they need to ncrease frequency on existing bus lines before adding new bus lines.			Operational comments are not analyzed as part of the unmet transit needs process, and are passed on to transit agencies to share with the appropriate departments. This is not an unmet transit need.
ir p	Many people need to sit down due to age or njury while waiting for a bus. With an aging population seating at bus/transit stops should be a priority.			Operational comments are not analyzed as part of the unmet transit needs process, and are passed on to transit agencies to share with the appropriate departments. This is not an unmet transit need.
k	Sacramento RT is very outdated and slow to seep up with adjustments/changes that may been needed with transit service areas changes.			Operational comments are not analyzed as part of the unmet transit needs process, and are passed on to transit agencies to share with the appropriate departments. This is not an unmet transit need.

i				, pp
	Not An Unmet Transit Need	Unmet Transit Need that is not Reasonable to Meet at this time	Unmet Transit Need that is Reasonable to Meet	Comments
	The system maps are very dated and are not easy for the general public, especially new riders, to use.			Operational comments are not analyzed as part of the unmet transit needs process, and are passed on to transit agencies to share with the appropriate departments. This is not an unmet transit need.
	SacRT routes need to be completely overhauled so that they run efficiently through highly populated areas, main streets and avenues.			Operational comments are not analyzed as part of the unmet transit needs process, and are passed on to transit agencies to share with the appropriate departments. This is not an unmet transit need.
Sacramento County)	SacRT receives massive amounts of funding but are not using the funds correctly, and city and state government need to really audit Sacramento Regional transits operations.			Operational comments are not analyzed as part of the unmet transit needs process, and are passed on to transit agencies to share with the appropriate departments. This is not an unmet transit need.
Other	San Joaquins (rail) are looking at extending service north to Sacramento County.			Operational comments are not analyzed as part of the unmet transit needs process, and are passed on to transit agencies to share with the appropriate departments. This is not an unmet transit need.
	ACC Rides – Volunteers take 3 ½ hours for a Delta area round trip, and two clients in Courtland can't walk to bus stop. Currently there are no volunteers because of COVID-19 since a majority are seniors.			SCT/Link staff responded: SCT/Link provides service from Galt to the Delta area (Isleton, Locke, Ryde, etc.). This service has very low ridership, which we are trying to improve. SCT/Link is looking at different ways to serve the area. Operational comments are not analyzed as part of the unmet transit needs process, and are passed on to transit agencies to share with the appropriate departments. This is not an unmet transit need.

				- The second
	Not An Unmet Transit Need	Unmet Transit Need that is not Reasonable to Meet at this time	Unmet Transit Need that is Reasonable to Meet	Comments
Sacramento County				
SRTD (incl. portions of Unincorporated Sacramento County)			Ithe southwest area of Flk (-rove served M-F by	Future plans for weekend service in Elk Grove is included in the Short Range Transit Plan's Five-Year Service Plan exhibit; to be adopted in Spring 2022
		Have the SacRT route 65 come down Franklin Blvd. to the Laguna Town Hall in Elk Grove like it did before light rail came to Cosumnes River College.		Patron can travel from Franklin LRS to Laguna Town Hall, via Blue line to CRC, then on etran route 116. No service from Franklin station to Laguna Town Hall via Franklin Blvd; no fixed-route service on segment of Franklin between CR Blvd and Big Horn (almost 2 miles). There is minimal catchment for fixed-route stops along this segment; demand for transit is low due to no real travel destinations other than single-family homes
	More frequent and consistent bus service is needed on main thoroughfares Laguna and Elk Grove Boulevards.			Laguna and Elk Grove Blvd both have multiple routes that serve these thoroughfares
	Elk Grove needs a direct light rail option to the Sacramento International Airport.			Fixed-route transit service exists between Elk Grove and the airport (although it is not direct service and requires multiple transfers).
	More transit service is needed in the Arden Arcade area.			The Arden Arcade area is served by multiple fixed-routes
	More frequent bus service on the SacRT route 25 on Marconi that travels through Arden Arcade.			There is existing transit service on Marconi, seven days a week. Frequency is not an unmet need.
	More service is needed on the SacRT route 23 on El Camino.			There is existing transit service on El Camino, seven days a week. Frequency is not an unmet need.
	With no school bus service in the San Juan Unified School District more transit is needed so that children can get to/from school.			Which schools? Although SacRT is not a school transportation provider (that would be charter service), there are a number of routes that operate near some schools in the San Juan District.
	Sacramento County needs more microtransit vehicles on the road since wait time is excessive - frequently 45 minutes to an hour.			This is an operational comment. Long wait times are due to driver shortages, and would not necessarily be solved with additional vehicles.
4 L	-		4	

		·		
	Not An Unmet Transit Need	Unmet Transit Need that is not Reasonable to Meet at this time	Unmet Transit Need that is Reasonable to Meet	Comments
				Service to Metro Air Park is in early planning stages as the area is not yet developed enough for transit service and demand does not exist.
Sa W M	Change the route 142 to run from downtown Sacramento, north on 1-5, north on Hwy. 99 to W. Elkhorn Blvd., back to I-5 by way of the new Metro Air Park interchange, and then finally to the final stop inside the Airport.			SacRT - Thank you for sending your suggested route proposal for SacRT's Route 142 to the airport. Planning staff has discussed potential bus service for the Metro Air Park area as development continues and ridership demand grows out there, and we will include your comments into our Short-Range Transit Plan (SRTP), as well. SacRT is nearly ready to kick off the community involvement piece of the SRTP process, which will provide opportunities for the public to be involved in developing ideas for future service. SacRT will be holding some virtual workshops in the coming months for people to participate and share their ideas. Meetings dates and times will be posted on the SRTP web
				Service to Metro Air Park is in early planning stages as the area is not yet developed enough for transit service and demand does not exist.
Sa W M Pa in	Have a route that runs from downtown Sacramento, north on I-5, north on Hwy. 99 to W. Elverta Road down Metro Air Parkway, back to I-5 via the Metro Air Parkway Interchange, and then finally to the stop nside the airport.			SacRT - Thank you for sending your suggested route proposal for SacRT's Route 142 to the airport. Planning staff has discussed potential bus service for the Metro Air Park area as development continues and ridership demand grows out there, and we will include your comments into our Short-Range Transit Plan (SRTP), as well. SacRT is nearly ready to kick off the community involvement piece of the SRTP process, which will provide opportunities for the public to be involved in developing ideas for future service. SacRT will be holding some virtual workshops in the coming months for people to participate and share their ideas. Meetings dates and times will be posted on the SRTP web
Sacramento County) ar	SacRT route 11 - extend from Club Center Drive and Natomas Blvd. to SMF via Natomas Blvd., Elk Horn Blvd., and alignment following southbound Highway 99 to I-5 north to Airport Blvd. or Elk Horn Blvd. to Metro Air Pkwy, to I-5.			There is existing fixed-route transit service between Natomas and the airport. Service to Metro Air Park is in early planning stages as the area is not yet developed enough for transit service and demand does not exist.
re ro Au Ce	SacRT route 23 - Silvan Rd. in Citrus Heights to realign route from San Juan and Greenback via roadway continuation of San Juan, Silvan, Auburn Blvd. with the Louis and Orlando Transit Center being the terminus of the north eastern and of the route.			SacRT Route 23 operates seven days a week; patron can make a transfer to arrive at Louis Orlando Transit Center
	Make sure all area served by SacRT are provided service 7 days per week per SacRT Forward.			SacRT fixed-routes operate seven days per week

				7 Apportuix 0
	Not An Unmet Transit Need	Unmet Transit Need that is not Reasonable to Meet at this time	Unmet Transit Need that is Reasonable to Meet	Comments
	Restore Regional Transit bus service on 24th Street between Fruitridge Road and Mack/Meadowview Road, that was discontinued in 2010, with service 7 days a week, or at least five days a week Monday through Friday.			Although there is no route that operates on that segment of 24th Street, the Blue Line light rail service runs parallell less than 1/2 mile away; the previous route was eliminated due to low ridership and it was redundant with light rail
			Franklin or Center Parkway light rail stations,	SacRT does not provide fixed-route service to the Delta Shores shopping center, and is in early planning stages for services as the rest of the area is being developed. Staff is working with the City on future developments and street design, and is including this area in the SRTP.
	Provide more direct and frequent service to downtown Sacramento from Citrus Heights near Old Auburn Road/border with Roseville.			There is existing transit service available between Citrus Heights and Downtown Sacramento.
	Expand the SmaRT Ride zone to include the area near the intersection of Auburn Blvd. and Garfield Avenue.			There is existing transit service to Auburn Blvd. and Garfield (Route 1).
	SacRT buses should run later and on Sundays to allow people to more easily access jobs that have evening/night hours.			SacRT routes operate on Sunday evenings
	Expand SmaRT Ride service to connect the College Greens light rail station with Depot Park on Fruitridge since bus service was discontinued east fo Power Inn Road.			Where exactly on Fruitridge is this patron traveling to? Route 61 runs on portions of Fruitridge. Where exactly east of Power Inn Road is the final destination?
	SacRT Go (paratransit) needs to make their systems more accurate when they're setting up ride pick-ups and return trips as they are frequently quite late and don't notify riders.			Operational.
	The SmaRT Ride that operates west of I-5 in North Natomas should operate 7 days per week since there is no transit service in the area on the weekends.			North Natomas has fixed-route service seven days a week on the west side of I-5 (Route 13).
SRTD (incl. portions of Unincorporated Sacramento County)	Direct bus service is needed from West Sacramento to North Natomas to serve Westlake Charter school at 4400 East Commerce Way, 95834. This trip via current bus services takes over two hours each way.			This destination is served by fixed-routes 11 and 13 (although the walk is over 1/2 mile) and is within the North Natomas SmaRT Ride zone.

	Sacramento County - Unine	et Transit Needs Comments	Appendix C
Not An Unmet Transit Need	Unmet Transit Need that is not Reasonable to Meet at this time	Unmet Transit Need that is Reasonable to Meet	Comments
Westlake Charter school students need direct transportation from West Sacramento to the school in North Natomas or with a maximum of one transfer required.			This destination is served by fixed-routes 11 and 13 (although the walk is over 1/2 mile) and is within the North Natomas SmaRT Ride zone.
The North Natomas SmaRT Ride area should be extended.			Not an unmet need.
More than two buses are needed to operate th North Natomas SmaRT Ride service to keep wa times reasonable.			Operational.
Expand the North Natomas SmaRT Ride boundaries to include South Natomas and Gardenland to the Garden Highway.			Not an unmet need. There are multiple fixed-routes that serve both North and South Natomas; services at/near Gardenland and Garden Highway is Route 88.
Expand the North Sacramento SmaRT Ride area from the Marconi Arcade light rail station south into the neighborhoods of Hagginwood, South Hagginwood, Dixieanne, Old North Sacramento and Woodlake.			Not an unmet need.
Return regular fixed route service to the Alder Grove/Marina Vista/Upper Land Park area of Sacramento since the SmaRT Ride available in portions of these areas are not a replacement fixed route service.	or		There are fixed-routes available near this area, and a SmaRT Ride zone to service this area as well.
Reinstate fixed route service in East Sacrament Land Park, and South Land Park.	0,		This area has existing fixed-route bus services.
Run commuter/peak hour services in the Alder Grove/Marina Vista/Upper Land Park/East Sacramento/Land Park/South Land Park areas i both directions morning, afternoon/evening.			There are fixed-routes available near this area, and a SmaRT Ride zone to service this area as well.
Return regular fixed route buses with full day service to Upper Land Park (Alder Grove, Marin Vista, 5th Street, Vallejo, and Muir Way).			There are fixed-routes available near this area, and a SmaRT Ride zone to service this area as well.

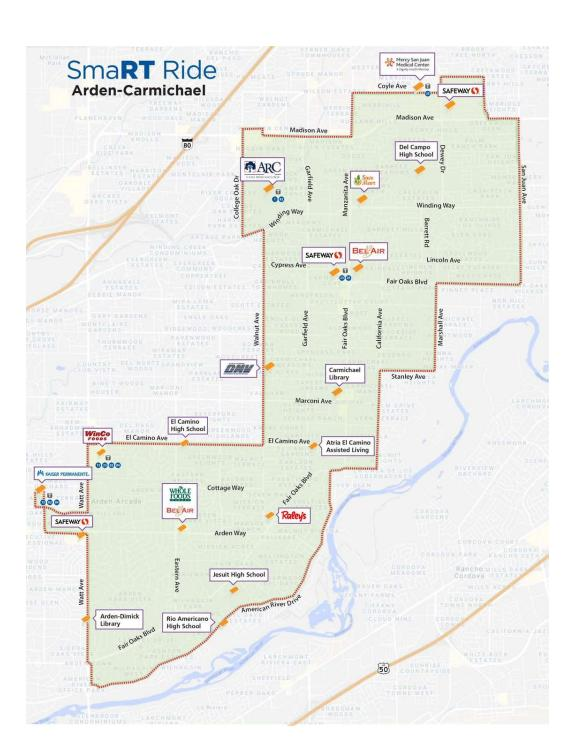
	Not An Unmet Transit Need	Unmet Transit Need that is not Reasonable to Meet at this time	Unmet Transit Need that is Reasonable to Meet	Comments
	Return regular fixed route buses with full day service to East Sacramento, South Land Park, and Land Park.			There are fixed-route services available in these areas.
SRTD (incl. portions of Unincorporated Sacramento County)	Add a SacRT route 51 bus stop at stop 1838 at P and 9th Street in downtown Sacramento to allow for easier transfers for those connecting with the numerous regional commuter services that stop here.			Operational comments are not analyzed as part of the unmet transit needs process, and are passed on to transit agencies to share with the appropriate departments. This is not an unmet transit need.
SRTD (incl. portions of Unincorporated Sacramento County)				This comment includes both SacRT and Yolobus services and will be included in both comment summaries.
	Eliminate the SacRT route 142 to the airport and use those resources to increase the frequency on Yolobus routes 42A and B.			Operational comments are not analyzed as part of the unmet transit needs process, and are passed on to transit agencies to share with the appropriate departments.
	!			This is not an unmet transit need.
	Are there designated pick-up and drop off locations at the Sacramento Convention Center?			Riders can call SacRT Go dispatch for information on drop off and pick up points at the Convention Center. Operational comments are not analyzed as part of the unmet transit needs process, and are passed on to transit agencies to share with the appropriate departments. This is not an unmet transit need.
	Can SacRT Go paratransit clients schedule trips via the SacRT Go app or do they have to use the phone to schedule?			Reservations are available on the SacRT Go app in addition to calling the service number. Operational comments are not analyzed as part of the unmet transit needs process, and are passed on to transit agencies to share with the appropriate departments. This is not an unmet transit need.
	Provide better transit connections in the Laguna area of Elk Grove.			Operational comments are not analyzed as part of the unmet transit needs process, and are passed on to transit agencies to share with the appropriate departments. This is not an unmet transit need.

				, it is a second of the second
	Not An Unmet Transit Need	Unmet Transit Need that is not Reasonable to Meet at this time	Unmet Transit Need that is Reasonable to Meet	Comments
	How are Unmet Transit Needs comments tracked and where can a person find more information on the Unmet Transit Needs process?			SACOG – Information on the Unmet Transit Needs process can be found on the SACOG website at www.sacog.org/unmet. All Unmet Transit Needs comments collected through the hearings and process are cataloged, analyzed, and shared with the transit operators, SSTACs, and SACOG Board. SacRT – Have a customer service department and a customer advocacy department to take all feedback. Feedback and complaints are sent to the appropriate department to address them.
	SacRT routes do not make sense, and schedules do not make sense; nor do they run congruent with each other.			Operational comments are not analyzed as part of the unmet transit needs process, and are passed on to transit agencies to share with the appropriate departments. This is not an unmet transit need.
	SacRT routes should run up and down busy main streets rather than run through many unecessary neighborhoods where there isn't any ridership.			Operational comments are not analyzed as part of the unmet transit needs process, and are passed on to transit agencies to share with the appropriate departments. This is not an unmet transit need.
SRTD (incl. portions of Unincorporated Sacramento County)	Bathrooms should be available at light rail stations since many people have long trips and have to transfer to/from buses at the light rail stations.			Operational comments are not analyzed as part of the unmet transit needs process, and are passed on to transit agencies to share with the appropriate departments. This is not an unmet transit need.
	All light rail vehicles and stations should have displays with the time and date just like all the buses do.			Operational comments are not analyzed as part of the unmet transit needs process, and are passed on to transit agencies to share with the appropriate departments. This is not an unmet transit need.
SRTD (incl. portions of Unincorporated Sacramento County)	There should be ticket validation available on the light rail like there is on the buses.			Operational comments are not analyzed as part of the unmet transit needs process, and are passed on to transit agencies to share with the appropriate departments. This is not an unmet transit need.
	When riders cannot be accommodated by non-profit social service transprotation providers they frequently are referred to SacRT, but clients have issues with the timeliness of SacRT and SacRT Go services.			Operational comments are not analyzed as part of the unmet transit needs process, and are passed on to transit agencies to share with the appropriate departments. This is not an unmet transit need.

Not An Unmet Transit Need	Unmet Transit Need that is not Reasonable to Meet at this time	Unmet Transit Need that is Reasonable to Meet	Comments
Rocklin, Roseville, Lincoln, and Loomis should have access to SacRT light rail at the junction Highway 65 and I-80 operating at 15 minute intervals and would reduce the number of	of		Operational comments are not analyzed as part of the unmet transit needs process, and are passed on to transit agencies to share with the appropriate departments.
commuters on the highway traveling from the cities.	nese		This is not an unmet transit need.
The bus shelters/benches/areas in general a RT bus lines need power washing, including sidewalk near and around them.	-		Operational comments are not analyzed as part of the unmet transit needs process, and are passed on to transit agencies to share with the appropriate departments.
			This is not an unmet transit need.
Bus seating should be chosen not to include fabric upholstery.			Operational comments are not analyzed as part of the unmet transit needs process, and are passed on to transit agencies to share with the appropriate departments. This is not an unmet transit need.
			This is not an uninet transit need.
The SmaRT Ride service from Watt/Butano to Arden-Dimick Library at Watt/Northrop need be adjusted so that riders can be dropped or and picked up directly at the library rather the sping to stond on Worth Avenue and La Hab	ds to f nan		Operational comments are not analyzed as part of the unmet transit needs process, and are passed on to transit agencies to share with the appropriate departments. This is not an unmet transit need.
having to stand on Watt Avenue and La Hab	d.		
The method for counting ridership appears to inaccurate since it appears to be difficult or impossible to count youth and/or college	o be		Operational comments are not analyzed as part of the unmet transit needs process, and are passed on to transit agencies to share with the appropriate departments.
students who ride for free.			This is not an unmet transit need.
SacRT needs to operate more buses, possibl four, on the SmaRT Ride service in North Natomas west of I-5 to reduce untenable wa			Operational comments are not analyzed as part of the unmet transit needs process, and are passed on to transit agencies to share with the appropriate departments.
times.			This is not an unmet transit need.
Extend SmaRT Ride service from North Natowest of I-5 to the South Natomas area.	mas		Operational comments are not analyzed as part of the unmet transit needs process, and are passed on to transit agencies to share with the appropriate departments.
			This is not an unmet transit need.

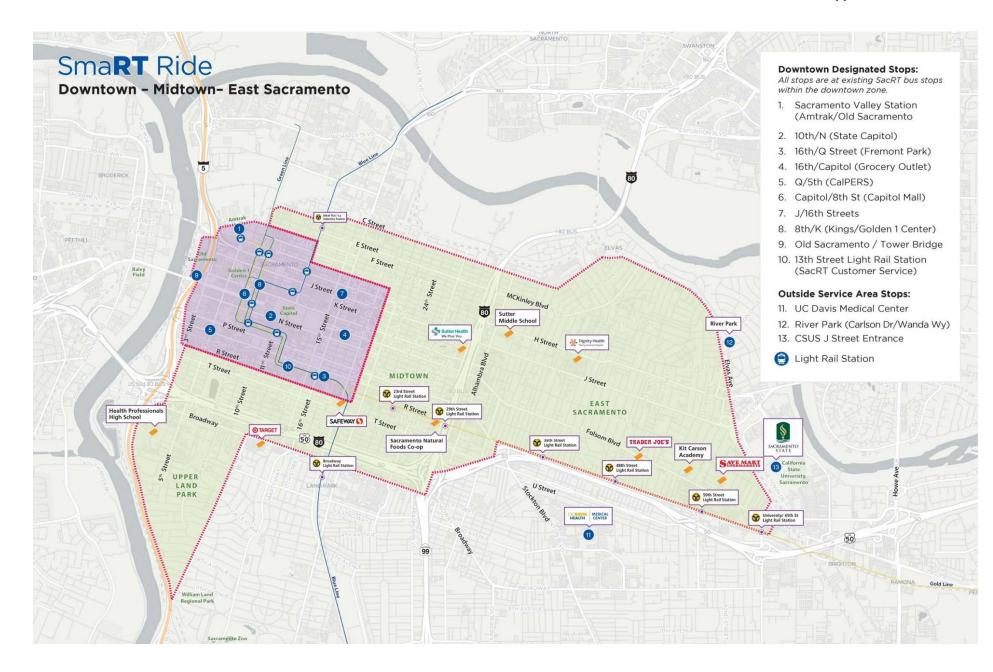
	Not An Unmet Transit Need	Unmet Transit Need that is not Reasonable to Meet at this time	Unmet Transit Need that is Reasonable to Meet	Comments
	SacRT should concentrate on bus and light rail service, not become a system of ride sharing vehicles/taxicab services it seems like it is becoming.			Operational comments are not analyzed as part of the unmet transit needs process, and are passed on to transit agencies to share with the appropriate departments. This is not an unmet transit need.
Sacramento County)	Trips that used to be one seat trips from the Alder Grove/Marina Vista/Upper Land Park/East Sacramento/Land Park/South Land Park areas now take two to three transfers to complete with significantly more travel time.			Operational comments are not analyzed as part of the unmet transit needs process, and are passed on to transit agencies to share with the appropriate departments. This is not an unmet transit need.
	SmaRT Ride is problematic - with no guarantee of time, inconvenient, and users have to call or use an app to use this service.			Operational comments are not analyzed as part of the unmet transit needs process, and are passed on to transit agencies to share with the appropriate departments. This is not an unmet transit need.

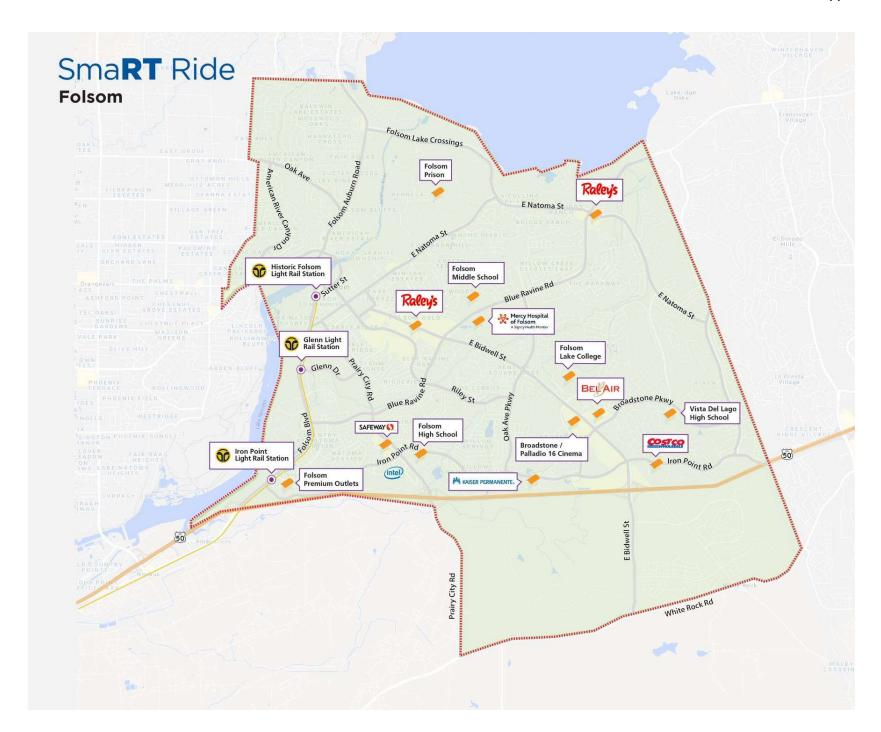
Appendix D

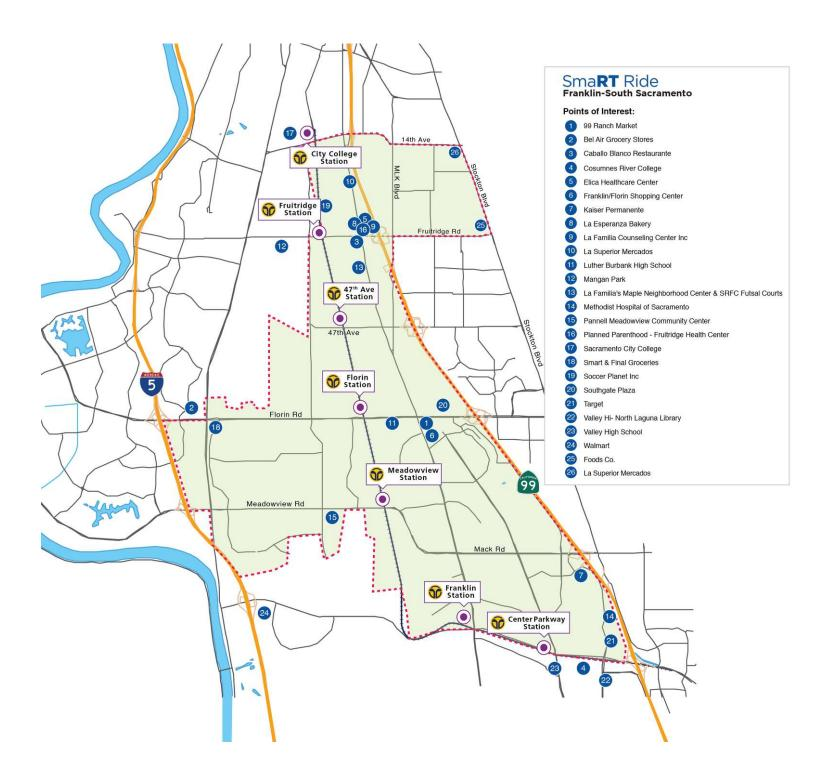


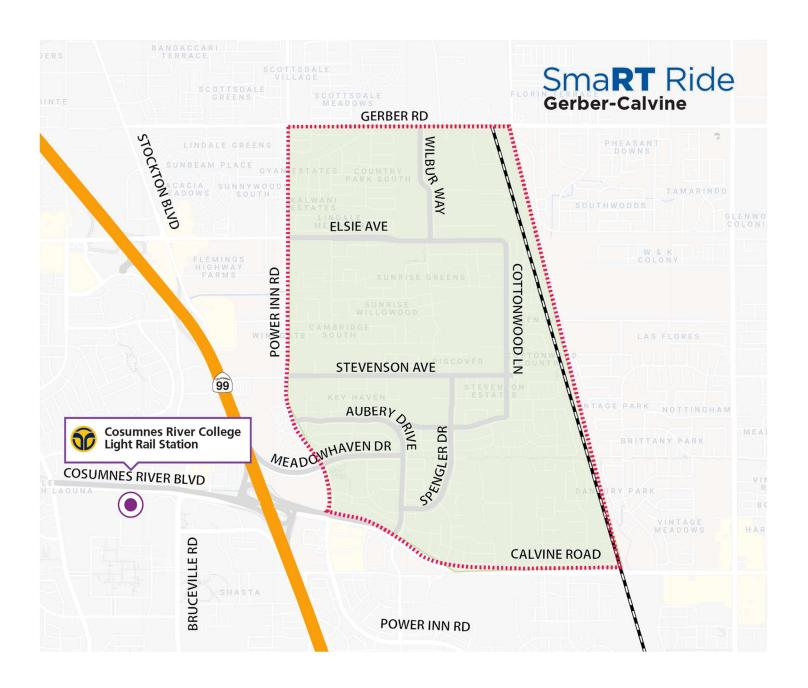


Appendix D

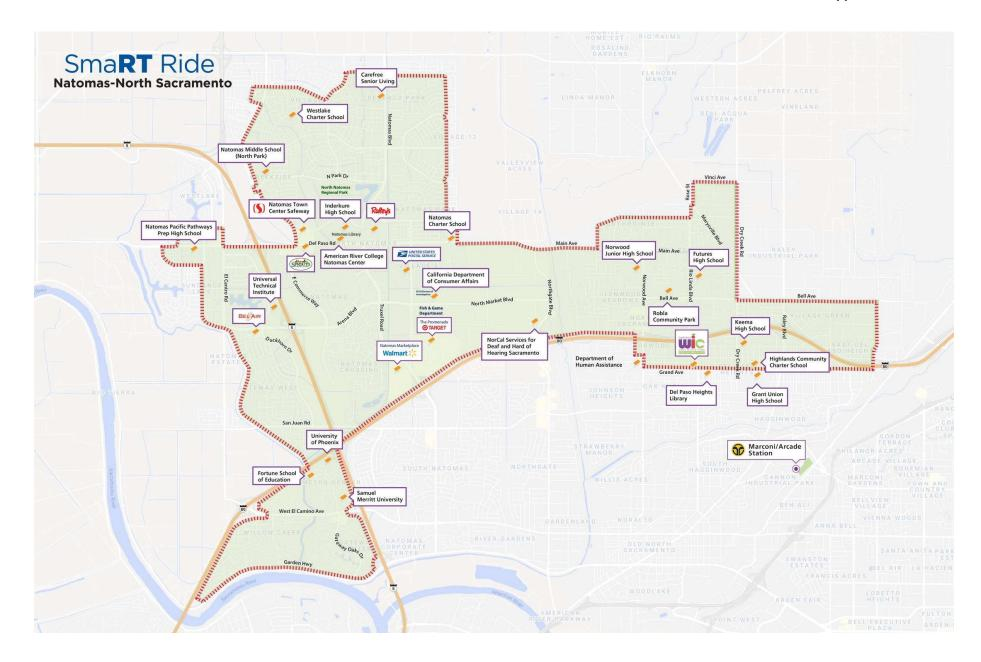


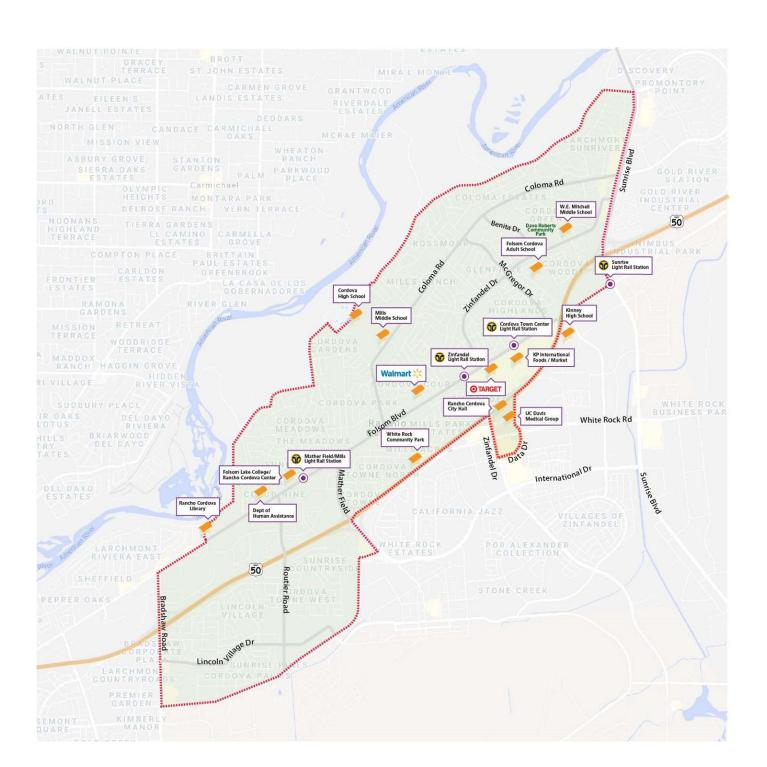






Appendix D





Executive Summary

The 2018 California State Rail Plan articulates a vision of intercity rail, commuter rail, and local mass transit integration, making the rail system easier to access and use. To further this vision, the California State Transportation Agency (CalSTA) and the California Department of Transportation (Caltrans) have been funding rail integration plans in various parts of the state to better integrate transit with the state rail system. The Sacramento Regional Transit (SacRT) Network Integration Plan is one of those plans.

SacRT Network Integration Vision

The common theme running through all state-sponsored Network Integration Plans is how to provide better connections between local transit and the state rail system. In Sacramento, that system consists of the *Capitol Corridor* and the *San Joaquins* intercity trains, which are sponsored by Caltrans and operated by their respective Joint Powers Authorities. In the future, two new *San Joaquins* roundtrips will be added on the Union Pacific Railroad's Sacramento Subdivision, stopping at a Midtown Station along the 20th Street corridor. Additionally, the Altamont Corridor Express (ACE) commuter rail service, operating today between Stockton and San Jose, is planning an extension to Sacramento with multiple arrivals and departures. These trains also will stop at the Midtown Station.

SacRT serves Sacramento Valley Station (SVS) today with the Gold Line light rail transit (LRT) service and two local bus routes, the 30 and the 38. The Gold Line operates with mostly 15-minute headways between SVS and Sunrise and 30-minute headways between Sunrise and Folsom. SacRT also serves the Midtown area, with the Blue Line and Green Line stopping nearby at 16th Street Station and the 62 Freeport bus route running along 19th Street and 21st Street, providing a connection to and from Downtown Sacramento.

Network Integration Elements

The realization of improved integration of intercity rail, commuter rail, and SacRT LRT and bus services envisioned in this plan rests on four elements. These elements are:

Infrastructure improvements. These are physical improvements to the transit network—some to be implemented by SacRT and some by other agencies—that will play key roles in future service integration. These include the following projects, some of which are actively underway and some of which are still in the planning stages:

- The SVS Area Plan, which includes the Bus Mobility Center (a multi-level bus terminal), an elevated concourse and circulation deck connecting to the light rail station, and other improvements at SVS. At least four SacRT routes could make use of the BMC in the nearterm.
- The SVS Loop, which includes a north–south double-track alignment for the Gold Line and Green Line through Sacramento Valley Station and along 7th Street to North B Street. Also included is a new Railyards Station to serve a new Major League Soccer (MLS) stadium and surrounding development.

- Double-tracking portions of the Gold Line at Glenn and Hazel Stations, which will allow for 15-minute headways between Sunrise and Folsom.
- Conversion of SacRT's existing high-floor light rail vehicle (LRV) fleet to low-floor LRVs, which will facilitate faster boardings and alightings.
- Station upgrades to allow for level boarding with the new low-floor fleet.
- The Midtown Station serving future ACE commuter and *San Joaquins* intercity trains. SacRT will provide local connections at the Midtown Station.
- The Downtown / Riverfront Streetcar linking SVS with West Sacramento.

Light Rail Service Improvements. These are new concepts to expand LRT service, enhancing mobility options.

- 15-minute headways between Sunrise Station and Folsom Station. Headways are limited to 30 minutes today. The aforementioned double-tracking through Glenn Station is a prerequisite for this service improvement.
- Peak short-tripper trains to provide supplemental service between Sunrise Station and SVS during the weekday commute periods.
- Gold and Green Line interlining—that is, extending the Gold Line to 7th & Richards / Township 9 Station, which will require the aforementioned double-tracking of 7th Street between F Street and North B Street.
- Special event service for the MLS stadium, including both special event trains and augmented regular-service trains.

Bus Service Improvements. These include potential modifications to Routes 30, 38, 51, and 62, including service to the BMC, new touch-and-go stops at 5th Street / G Street, and a new bus terminal in the Railyards area. Rerouting the 142 Airport service following a reconfiguration of the northbound I-5 on-ramp from I Street is also being considered. For Midtown Station, potential improvements to Route 62 could facilitate connections for ACE and *San Joaquins* passengers.

Fare and Information Systems Integration and Customer Experience. CalSTA, Caltrans, and intercity and local transit partners have initiated the California Integrated Travel Project (Cal-ITP) to unify and simplify fare collection and trip planning throughout the state. Cal-ITP seeks to achieve this goal by ensuring access to reliable and accurate real-time transit information, reducing friction in payments, and creating a statewide eligibility verification program. SacRT is participating in the Cal-ITP development.

Recommendations

The Network Integration Plan concludes with recommendations for capital investments, phased implementation of LRT and bus service changes, and fare and information integration that will provide SacRT riders with a more seamless, expeditious, and user-friendly experience. Highlights include:

- More double tracking of the Gold Line east of Sunrise Station and prioritization of the 7th Street double track to ensure service reliability and provide more operational flexibility.
- Phased rollout of 15-minute headways on the Gold Line between Sunrise Station and Folsom Station, starting first with weekday peak-period service only and expanding to allday service, seven days a week, in later years.
- Three peak short-trippers between Sunrise Station and SVS. These trains mitigate the loss of seated capacity consequent with the conversion to two- and later three-car lowfloor trainsets from four-car high-floor trainsets.
- Future interlining of the Gold Line and Green Line between SVS and Richards Boulevard / Township 9, which will streamline LRT operations in Downtown Sacramento, improve operating cost efficiencies, and accommodate future ridership growth.
- Special event LRT service on the Blue and Green Lines serving the future MLS stadium.
- Initiation of detailed analysis to identify and move forward with a preferred solution for new storage tracks to replace the Gold Line's SVS tail tracks and accommodate event service staging for the MLS stadium.
- Extending Routes 30, 38, 51 and 62 to the SVS BMC in the near-term, and to a new Railyards terminal in the long-term.
- Continued coordination with the City, the Railyards master developer (Downtown Railyard Venture), and individual parcel developers on identifying a preferred option for a new Railyards bus terminal.
- Increase peak-period frequency on Route 62 to facilitate connections at Midtown Station, particularly in the interim until completion of the new mainline platform at City College Station to allow for cross-platform transfers with the Blue Line.
- Continued participation in the Cal-ITP project.

Appendix F



Sacramento Regional Transit District

Abridged Budget Fiscal Year 2021-2022

June 14, 2021



Table of Contents

Board of Directors	3
Executive Management Team	4
Office of Management & Budget Team	
Organizational Structure	5
District Overview	6
District Profile Strategic Plan Budget Process Voting System	
SacRT Major Goals and Objectives in FY 2022	12
Operating Budget Summary	16
Revenues	20
Capital Improvement Plan	26
Project OverviewImpact of Capital Improvements on the Operating Budget	27
Capital Improvement Revenues	29 33
Capital Project Funding Addition Descriptions	





Board of Directors

Steve Miller, Chair City of Citrus Heights

Patrick Kennedy, Vice Chair County of Sacramento

Linda BudgeCity of Rancho Cordova

Jeff Harris
City of Sacramento

Kerri HowellCity of Folsom

Pat Hume City of Elk Grove

Rick Jennings IICity of Sacramento

Katie Valenzuela City of Sacramento

Don NottoliCounty of Sacramento

Jay SchenirerCity of Sacramento

Phil SernaCounty of Sacramento

Board of Directors Alternates

Stephanie Nguyen City of Elk Grove

Mike Kozlowski City of Folsom

David SanderCity of Rancho Cordova

Tim SchaeferCity of Citrus Heights



Executive Management Team

Henry Li

General Manager/CEO

Brent Bernegger

VP, Finance/CFO

Carmen Alba

VP, Bus Operations

Laura Ham

VP, Planning and Engineering

Lisa Hinz

VP, Safety, Security and Customer Satisfaction

Shelly Valenton

VP, Integrated Services and Strategic Initiatives/Chief of Staff

Devra Selenis

VP, Communications and Partnerships

Edna Stanley

VP, Light Rail Operations

Office of Management & Budget Team

Jason Johnson

Director, Office of Management & Budget

Erik Reitz

Nadia Mokhov

Grants Manager

Senior Financial Analyst

Carol Cherry

Judy Wong

Senior Grants Analyst

Senior Financial Analyst

Joe Paglieroni

Senior Grants Analyst

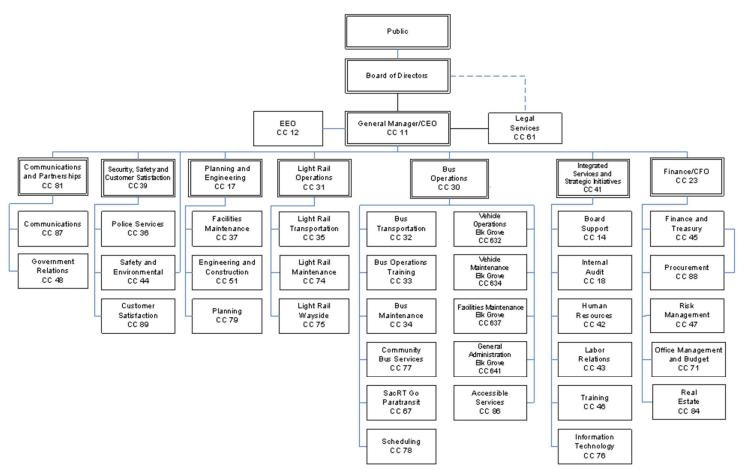
Lisa Saldana

Grants Analyst



Organizational Structure

(Cost Center Based)



CC = Cost Center



District Overview

District Profile

Facts

Sacramento Regional Transit District (SacRT)

Constructs, operates, and maintains a comprehensive mass transportation system that serves 367 square miles in Sacramento County

Bus Service					
Power	CNG, Diesel, Gasoline, Electric				
Routes	63				
Schedule	4:59 am to 11:15 pm daily				
Stops	3,100+				
Vehicles	186 - 40' CNG Buses 180 – Electric, Gasoline shuttles and Diesel small buses, SacRT maintains 56 buses servicing Elk Grove				
Annual Ridership	5,500,000				

Light Rail Service				
Power	Electrical			
Miles	44.9			
Schedule	3:49 am to 12:59 am daily			
Stops	52			
Vehicles	97			
Annual Ridership	6,300,000			

Paratransit	
ADA Passenger Trips Provided	208,860
ADA Vehicle Revenue Miles	1,418,528
Vehicles	101

Passenger Amenities/ Customer Service				
Transfer Centers	32			
Park & Ride	22			
Annual Customer Service Calls	118,961			
Customer Info Line	(916) 321-2877			
Website	www.sacrt.com			

	History
Apr 1, 1973	Began operations by acquiring the assets of Sacramento Transit Authority
1973	Completed new maintenance facility and purchased 103 new buses
1987	Opened the 18.3-mile light rail system, linking the northeastern Interstate 80 and southeastern Highway 50 corridors with Downtown Sacramento
Sep 1998	Completed the first light rail extension to Mather Field/Mills Station along the Gold Line corridor
Sep 2003	Opened the South Line, extending light rail to South Sacramento
Jun 2004	Extended light rail from Mather Field/Mills to Sunrise Boulevard
Oct 2005	Extended light rail from Sunrise Boulevard to Folsom, including four new stations
Dec 2006	Extended light rail from downtown Sacramento to Sacramento Amtrak station
Jun 2012	Opened the Green Line, connecting downtown Sacramento to the River District
September 2015	Extended light rail from Meadowview to Cosumnes River College
February 2018	Started Microtransit/SmaRT Ride services
January 2019	Annexed Citrus Heights and Folsom services
July 2019	Started Elk Grove services under contract
June 2020	Started SacRT GO paratransit service
July 2021	Annexed Elk Grove services



Strategic Plan

Adopted by the Board of Directors in October 2020, Sacramento Regional Transit's (SacRT) Strategic Plan details SacRT's strategic initiatives, key performance indicators, and identifies tactics that teams and individuals within the agency will work on to achieve strategic goals over the 2021-25 fiscal years.

Following a months-long collaborative internal planning process with staff and board members, SacRT's five-year Strategic Plan will serve as the guiding vision for post-pandemic strategic success. SacRT strives to balance the delivery of high-quality customer experience with value to taxpayers, and this strategic plan offers a platform from which the agency will take aim at these two high level aspirations.

This strategic plan is crafted for personnel at all levels of the organization and its contents convey objectives for the fiscal year and how SacRT will work to achieve them. The plan enables SacRT to shape activities to support identified strategic priorities and to help narrow focus on areas of service and operations that most closely align with stated goals. Departments develop work plan tactics that encompass projects and programs SacRT teams will strive to complete over the coming years.

The strategic plan introduces a comprehensive performance scorecard that SacRT management and division leaders will monitor and report on to track projects and programs of strategic importance. The performance scorecard is comprised of metrics that are significant to the quest for service excellence and value to taxpayers and which tie directly to the four strategic priority areas: Operational Excellence, Community Value, Employee Engagement, and Customer Satisfaction. With the scorecard all members of the workforce can see how their efforts support the success of the entire agency.

The SacRT Strategic Plan's Mission Statement, Vision Statement, Organizational Values, and Goals are listed on the following pages. The plan is best seen as an evolving process, not a rigid or fixed document. This plan will change as the needs of the region change and will reflect the transportation requirements of our riders.





Strategic Plan (continued)

Mission Statement

Moving you where you want to go, when you want to go.

Vision Statement

A leader in providing mobility options for our community.

Organizational Values

Six core principles guide individuals, teams, and the entire SacRT organization:

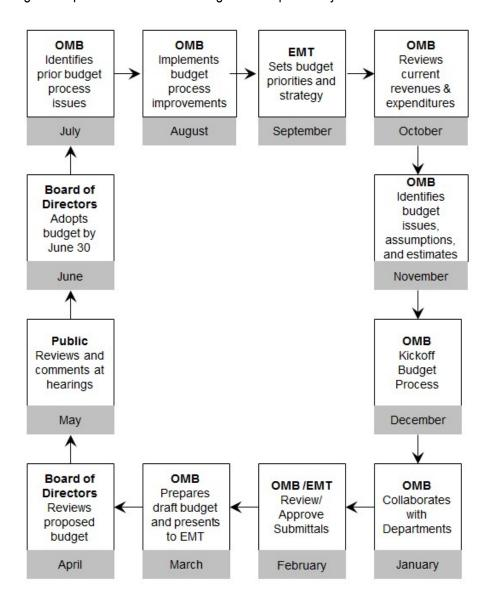
- Collaboration I work with a collaborative spirit to help my colleagues and our customers to succeed.
- Diversity I recognize and honor diversity and social justice, and seek out and listen for voices different than
 mine.
- **Innovation** I challenge the easy and inspire myself and others to look for innovative solutions.
- **Respect** I communicate clearly, respectfully, and honorably -- in a way that would make my family proud -- to my colleagues and our customers.
- **Trust** I trust my teammates and empower them to make decisions that improve the quality of life for their colleagues, our customers, and the community that supports us.
- Excellence I work to deliver excellence to our customers through clean, safe, reliable, and convenient service.





Budget Process

SacRT uses the annual budget to help measure and account for taxpayer dollars. The budget, as adopted by the Board of Directors, authorizes SacRT to spend funds. It details how SacRT allocates tax resources to expenditures, and serves as a benchmark for evaluating accomplishments and assessing fiscal responsibility.





Voting System

SacRT is governed by an eleven-member Board of Directors. Six entities (5 cities and 1 county) make appointments to SacRT's Board. Eleven directors are appointed by "member entities" and represent jurisdictions annexed into SacRT's district.

In January 2006, the SacRT Board directed staff to pursue legislation to change the voting system from a one-member-one-vote system to one that provides for weighted voting based upon the financial contribution made by each entity to SacRT. Assembly Bill 2137 established the new weighted voting system.

The system creates 100 voting shares. SacRT allocates the shares to jurisdictions and their members as follows:

- Five shares to each annexed jurisdiction
- Remaining shares to all jurisdictions based on financial contribution of Transit Development Act funds, funds through contracts, other local funds, and federal funds

On March 12, 2007, the SacRT Board of Directors adopted the new Schedule of Weighted Voting Distribution for the remainder of FY 2007. For all subsequent years, the Schedule is to be included in the proposed budget document and distributed to voting entities at least 60 days in advance of budget adoption. A summary of the tabulated vote shares effective for FY 2021 and for the FY 2022 Proposed Abridged Budget is shown in the table below. A detailed FY 2022 Schedule of Weighted Voting is shown on the next page.

Vote Shares by Jurisdiction

Jurisdiction	Status	Shares - FY 2021 Budget	Shares – FY 2022 Budget
County of Sacramento	Annex	37	32
City of Sacramento	Annex	32	28
City of Rancho Cordova	Annex	9	9
City of Citrus Heights	Annex	10	9
City of Elk Grove	Contract/Annex	3	13
City of Folsom	Annex	9	9
Total		100	100



Voting System (continued)

Fiscal Year 2022 Schedule of Weighted Voting Distribution

Base Values* Federal Financial Information

Code Section:		<u>rederai r</u>	inanciai intorn	<u>iation</u>				
102205(b)(6)	FY 21 Federal Funds Available in the Sacramento MSA ¹				only and subject to I budget adoption		d on SACOG's	approval of the
102205(b)(7)	Allocation of Federal Funds to jurisdictions other than RT	3,291,917						
102205(b)(8)	FY 21 Federal Funds Available for use in RT Service Area:	37,159,279						
			ion Specific Va					
		City of Sacramento	County of Sacramento	Rancho Cordova	Citrus Heights	Folsom	Elk Grove	Totals:
102205(b)(10)	Population:**	510,931	593,801	78,381	87,811	81,610	176,154	1,528,688
	Proportionate Population:	33.42%	38.84%	5.13%	5.74%	5.34%	11.52%	100%
	Member:	Yes	Yes	Yes	Yes	Yes	Yes	
102100.2, 102100.3		4	3	1	1	1	1	11
102105.1(d)(2)(D)	Federal Funds Attributed to Entity (Total Federal Funding x Share of Population):	12,418,631	14,432,664	1,906,271	2,132,943	1,984,306	4,280,749	37,155,564
102105.1(d)(2)(A), 102205(b)(3)	FY 22 State TDA Funds Made Available to RT:	26,316,911	30,615,004	4,037,230	4,522,948	4,223,158	8,755,004	78,470,255
102105.1(d)(2)(B), 102205(b)(4)	FY 21 Funds Provided Under Contract:	115,000	_	450,000	0	0	0	565,000
102105.1(d)(2)(C), 102205(b)(5)	FY 21 Other Local Funds	0	0	0	0	0	0	0
102105.1(d)(2)	Total Financial Contribution:	38,850,542	45,047,668	6,393,501	6,655,891	6,207,464	13,035,753	116,190,819
102105.1(d)(2)	Proportionate Financial Contribution:	33.44%	38.77%	5.50%	5.73%	5.34%	11.22%	100%
		<u>Vot</u> <u>City of</u> <u>Sacramento</u>	ing Calculation County of Sacramento	Rancho Cordova	Citrus Heights	<u>Folsom</u>	Elk Grove	<u>Totals:</u>
102105.1(d)(1)	Incentive Shares (5 for member jurisdictions)	5	5	5	5	5	5	30
102105.1(d)(2)	Financial Contribution Shares (Proportionate Financial Share x Remainder of 100 shares):	23.4080	27.1390	3.8500	4.0110	3.7380	7.8540	70
102105.1(d)(3)	Total Shares:	28.4080	32.1390	8.8500	9.0110	8.7380	12.8540	100
102105.1(d)(4)(i)	Shares After Rounding:	28	32	9	9	9	13	100
102105.1(d)(4)(i), 102105.1(d)(4)(ii)	Share Adjustment (To Ensure 100 Shares):	28	32	9	9	9	13	100
102105.1(d)(7)	Distribution of Shares Among Members (Assuming All Members Present to Vote):*** Member 1 Member 2 Member 3 Member 4 Member 5	7 7 7 7 N/A	11 11 10 N/A N/A	9 N/A N/A N/A	N/A N/A N/A	9 N/A N/A N/A N/A	13 N/A N/A N/A N/A	

Total Votes:

28

32

9

9

13

100

^{*} In addition to the funding identified above, RT projects the following funds for operating purposes: \$51,636,000 - Measure A.

** Population as measured by the population statistics used by SACOG to allocate TDA funds for the same fiscal year for which the budget is adopted.

^{***} If, in any vote allocation, any member would have more than 15 votes, that jurisdiction will be given an additional seat and the votes will be reallocated to the larger number of members.



SacRT Major Goals and Objectives in FY 2022

Strategic Initiatives

The Strategic Plan provides the management team and stakeholders with strategic priorities, projects, and programs to be implemented in the short term to achieve longer-term outcomes. The march to organizational success rests in great part on the completion of tactics which align directly with at least one of the four strategic priorities:

<u>Operational Excellence</u> - SacRT is dedicated to providing innovative mobility solutions and developing and implementing programs that provide best in class service that puts customers first. As public transportation services continue to evolve, SacRT is committed to providing the highest standards in transportation by implementing industry best practices and ensuring clean, safe, reliable, and convenient service for our customers.

These team tactics illustrate how annual goals will be attained for aspects of operations that are most critical to the delivery of high-quality transportation service:

- **Budgeting Modernization** Add value to the organization through process modernization and efficiency. Analyze and apply best practices in existing and future capital projects, equipment purchases, and major studies in conjunction with construction and completion schedules, and in consort with financing plans.
- Accounting, Payroll, Retirement Services Create efficiencies between payroll, retirement services and human resources by reviewing internal processes, evaluating current procedure efficiency, identifying opportunities for improving, creating a roadmap for changes, and implementing changes to modernize and create more efficient procedures agencywide. Leverage our systems to deliver a better employee self-service experience for payroll related requests, access to information, updating personal information, and reducing or remove paper processes.
- **Procurement Procedure Efficiency** Continuing to educate our internal customers by explaining the procurement process, continuing to require use of procurement support form for project managers to capture project information, provide training to system users, provide proactive support for procurements, and engage in internal discussions with departments to improve procedural efficiencies in active and future procurements.
- Revenue and Analytics To provide timely and accurate reporting for District Fare Revenues and Ridership information to support other departments in making key decisions regarding fares and service levels. Provide support for innovative fare project and partnerships and provide oversight of the Connect Card Regional Service Center for SacRT and the participating partner agencies.
- Risk Management Information System (RMIS) RMIS will improve operational excellence, customer satisfaction, and employee engagement by providing a more accurate and comprehensive database platform for reporting, identifying, managing, and preventing adverse loss.
- **Internal Audit** Provide an independent evaluation and consultation activity to improve SacRT's operational efficiency, comply with laws and regulations, and accurately report financial operations.
- IT Security Modernization Ensure a secure information technology infrastructure and the use of information technology resources that supports the mission of SacRT and promotes the following goals: To ensure the integrity, reliability availability, and performance of IT resources; and to ensure that IT resources are used for their intended purposes.
- Bus Maintenance Modernization Pursue a variety of projects to improve our current bus maintenance systems
 including background information systems and physical equipment. These improvements will decrease labor
 demands, create procedural efficiencies, provide real-time data and analytics, and provide more oversight and
 controls of resources.



SacRT Major Goals and Objectives in FY 2022 (continued)

- Light Rail Efficiency Process will focus on workforce development and training to ensure safe trips and operator proficiency, reduction of light rail revenue trip cancelations and overtime labor costs by increasing regular daily operator availability in the following manner: Development of a more efficient process to ensure the following: reduction in customer complaints; reduction in preventable accidents; maintenance of maximum level light rail operator staffing; reduction in absenteeism; and optimal performance in management of extra-board assignments to include a reduction in the use of day off operators.
- Increase Availability of Light Rail Vehicle Fleet To continue supplying operations and customers with clean, reliable light rail vehicles that are ready for service. Ensure that preventative maintenance targets and spare ratios are met to support required vehicle availability for consistent daily pullout.
- Capital Improvements and State of Good Repair Ensuring efficient project delivery by working collaboratively
 with other departments in order to see projects successfully through environmental clearance, design and
 construction to completion. Coordinating schedule and budget compliance with partner departments on critical
 projects to upgrade, replace and implement new infrastructure across the district.
- Proactive Maintenance Planning and Implementation of CMMS Develop a plan for preventative
 maintenance using a new computerized maintenance management system (CMMS) system to minimize
 equipment failure, extend the life of critical assets, create system efficiencies, and reduce unplanned costs and
 unscheduled downtime.
- Integrated Risk Identification System Implementation and Training Implement integrated risk management (IRM) practices and processes supported by a risk-aware culture and Integrated Risk Identification System (IRIS), that improves decision making and performance through an integrated view of how well SacRT manages its unique set of risks.
- Grant Application and Request Committed to identifying and securing additional funding to support critical strategic projects throughout the agency. Coordinate closely with project management teams to ensure successful funding and support completion of projects in a timely and efficient manner.

<u>Community Value</u> - SacRT is committed to expanding regional partnerships and providing excellent public transit service to promote SacRT as our region's premier public transit agency. SacRT will continue to promote programs and incentive options that will encourage more people to try transit, build our ridership, demonstrate our value and economic impact as a community partner, and educate the public about the benefits of transit and how local funding is important to create a world class public transit system.

These team tactics illustrate how annual goals will be attained for delivering value to the entire community:

- Communications Plan and Marketing Campaign Increase engagement with our customers and community
 through a variety of virtual and in person public outreach and informational events. Promote increasing ridership in a
 post pandemic setting and ensure that our riders feel safe and confident when they return to our system.
- Governmental and Community Relations To raise the profile and awareness of the agency throughout the
 community. To identify new funding opportunities or policies that will be supportive of public transit in our region. To
 look for partnerships that bring in more community and ridership benefit.
- 3. Property Access, Management and Acquisitions Monitor and track use of SacRT property to evaluate economic, health, safety, quality of life, education, and environmental impacts of projects, in addition to transit ridership generation. Acquire additional property for system and agency expansion or find ways to better utilize existing property with the goal of increasing ridership. Show that we are leading toward better economic and community benefits through real estate projects that contribute toward improving community value and support in the region, but do not negatively impact transit ridership. Activate our property to increase transit ridership as well as be a valued part of the communities we serve. Identify ways to generate revenue from property that would contribute to transit improvements.



SacRT Major Goals and Objectives in FY 2022 (continued)

- 4. Community Bus Service Implementation Continue to provide an innovative public transit solution in the Sacramento region for essential travel, especially in our disadvantaged communities, to access food, healthcare and frontline jobs during the pandemic. Support continued growth in ridership by providing convenient, efficient, and easy to use service. SmaRT Ride is a lifeline for residents to safely travel around their community to access essential services.
- 5. **Innovative Planning Projects** To establish district wide planning initiatives with a clear vision of goals to guide future planning and investments in the system. Successfully lead the district's large planning initiatives for better access and mobility options and develop robust plans that will serve as blueprints for how SacRT will spend anticipated revenues in the coming decades.
- 6. Police Services Engagement with Homeless Population Collaborate, coordinate, and partner with service providers in the region to break down silos, build strong relationships, and improve outcomes for our unhoused population. Provide improvements in the lives and mobility of unhoused riders and community members by increasing awareness of and access to resources including shelter, mental health and substance abuse support. Address community concerns and system safety risks by reducing chronic issues and safety hazards across the system, especially focused along light rail tracks and right of ways.

<u>Employee Engagement</u> - SacRT is dedicated to providing a positive and collaborative workplace that enables us to build a strong workforce of highly satisfied and performing individuals. We recognize that the work our employees do every day, in every single position, has a potentially significant impact on the quality of life in the Sacramento region. Our employees are foundational to our success and we are committed to hiring the best people and supporting them throughout their careers at SacRT.

These team tactics illustrate how annual goals will be attained for organizational performance as it pertains to engaging members of the workforce:

- 1. Employee Retention Implement changes to Exit Interview Survey to increase employee participation to help identify ways to create and foster an environment that encourages current employees to remain with SacRT. Identify areas of recruitment process that cause delays in hiring new employees to fill vacancies and implement changes to process to eliminate the risk of losing good candidates to other employers. Metrics focus on improving process efficiency which ultimately impacts SacRT's overall success in line with the Strategic Plan.
- 2. Labor Engagement and Education Provide employees a supportive and inclusive opportunity for engagement on performance management, best practices in responding to performance concerns, attendance problems, misconduct issues or workplace conflicts. Ensure requests and questions are handled quickly and consistently to support employees and maintain high a level of engagement. Provide employees with the resources and tools they need to stay engaged at work and focused on the overall success of the agency.
- 3. **Strategic Planning and Performance Projects** Development of robust outcome-based strategic project management plan, reporting progress, and training resources. Projects will focus on improving process efficiency, supporting everyone in the agency to see how their work connects to SacRT's overall success, and maintain a focus on achieving results in line with the Strategic Plan.



SacRT Major Goals and Objectives in FY 2022 (continued)

<u>Customer Satisfaction</u> - Ensuring that SacRT customers have access to high quality mobility options that they actively and increasingly use is a priority for SacRT. We want to ensure that our system provides customers with mobility options that get them where they want to go, when they want to go there.

These team tactics illustrate how annual goals will be attained for assessing delivery of high-quality transportation services to customers:

- Customer Service Process Modernization To continue to provide excellent customer service to SacRT employees and customers. Provide training and empower customer satisfaction employees to understand new procedures and technologies that are being implemented across the system. Quickly and efficiently responding to customer inquiries in a effective and efficient manner.
- Security Support and Fare Inspection To provide robust customer service and promote safety and security across our system. Focused on developing team members and empowering them to better serve the community and support strategic initiatives across the system. Staff provide continuous and consistent customer service to all passengers and are the first to respond to resolve security issues, support RTPS sworn officers' investigations, and provide real time notification to customers via the public address system and Alert SacRT mobile app.
- Prioritizing Bus Safety and Customer Satisfaction Provide efficient and reliable service to ensure our
 customers feel safe and comfortable returning to our system. Create a workplace that provides the highest level
 of safety and strategically works to eliminate and reduce incidents across our system. Ensure the safety of
 passengers and operators is central to our long-term planning and goals.
- SacRT GO Paratransit Service Actively engage with riders and employees as SacRT's paratransit service
 operation expands more broadly in the region. SacRT's focus is on working with our partners in the disability,
 elderly and transit communities to develop and operate an ADA paratransit service model that complements our
 accessible transit system and meets the mobility needs of all members of our community.

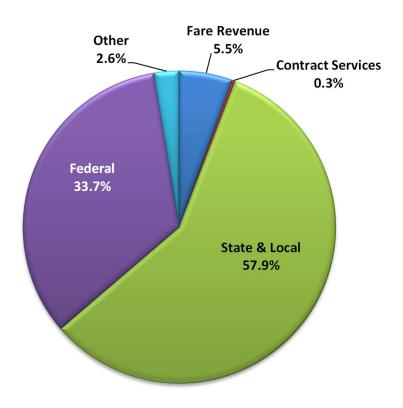




Operating Budget Summary

Revenues

FY 2022 Operating Revenue by Funding Source



(Dollars in Thousands)

	FY 2019 Actual	FY 2020 Actual	FY 2021 Budget	FY 2022 Budget	FY 202 ² \$ Change	I to FY 2022 % Change
Fare Revenue	\$ 25,428	\$ 20,999	\$ 12,177	\$ 11,847	\$ (330)	-2.7%
Contract Services	3,731	7,125	6,380	600	(5,780)	-90.6%
State & Local	104,031	114,880	109,728	124,095	14,367	13.1%
Federal	35,750	35,080	71,247	72,205	958	1.3%
Other	8,551	16,417	4,876	5,540	664	13.6%
Total	\$ 177,492	\$ 194,501	\$ 204,408	\$ 214,287	\$ 9,879	4.8%
Operating Surplus/(Deficit)	3,297	\$ 12,793	-	-		
Operating Revenue	\$ 174,195	\$ 181,708	\$ 204,408	\$ 214,287	\$ 9,879	4.8%



Revenues (continued)

COVID-19 Impacts

The values in the Revenues table on page 14, and the summaries below, reflect the estimated continued impacts of COVID-19. Staff is forecasting a small reduction in fare revenues for FY 2021-2022 which will be down approximately \$330K compared to FY 2020-2021. State & Local revenues have rebounded and are forecast to be \$14.4M above FY 2020-2021 (approximately \$5M of this increase is attributed to the annexation of Elk Grove with a corresponding decrease in Contract Services revenues). To address the impacts of COVID-19 on the public transit industry, on March 27, 2020 the President signed the 2020 Cares Act which provided \$25B in relief funding for public transit agencies across the nation. SacRT's portion of this funding was \$95M, of which \$31.1M is allocated to FY 2021-2022. Additionally, on December 27, 2020, the Coronavirus Response and Relief Supplemental Appropriations Act of 2021 (CRRSAA), which included \$14B in supplemental appropriations for the transit industry, was signed into law. SacRT's portion of this funding is \$37.9M, of which the full amount is allocated to FY 2021-2022. These allocations will fully offset any revenue losses for FY 2021-2022.

Fare Revenue

This category includes the revenues from carrying passengers. This is money paid by the transit riders to use transit services, but also includes special transit fares from Los Rios Community College District (Los Rios) and California State University, Sacramento (CSUS) Student pass programs.

The FY 2022 Proposed Budget proposes \$11.8 million in Fare Revenue, a decrease of \$0.4 million (2.8%) from the FY 2021 Amended Budget of \$12.2 million.

A small decrease in Fare Revenue is anticipated due to the continued impact of COVID-19 on ridership.

Contracted Services

This category includes the City of Rancho Cordova contract for transit services, as well as UC Davis Causeway Connection shuttle services.

The FY 2022 Proposed Budget proposes \$0.6 million in Contracted Services revenue, a reduction of \$5.8 million (90.6%) from the FY 2021 Amended Budget of \$6.4 million.

- This reflects a reduction of \$5.9 million in Elk Grove contracted services due to City of Elk Grove annexation.
- This reflects an increase of \$0.2 million in Rancho Cordova contract due to current service level.
- This also reflects a decrease of \$0.1 million in UC Davis revenue for Causeway Connection service due to reduced service level.
- This also reflects elimination of North Natomas contracted revenue due to discontinuing the service.



Revenues (continued)

State & Local

This category includes formula-based allocations to SacRT from state and local government sales taxes. SacRT receives funding from the California Transportation Development Act Local Transportation Fund (TDA-LTF), the Transportation Development Act State Transit Assistance Program (TDA-STA), Sacramento County Measure A and State Cap and Trade Program revenue.

The FY 2022 Proposed Budget proposes \$124.1 million in state and local funding revenue, an increase of \$14.4 million (13.1%) from the FY 2021 Amended Budget of \$109.7 million.

- This reflects a \$3.2 million or 6.5% increase in sales tax estimates for Measure A over the FY 2021 Amended Budget to reflect trends in sales tax collection.
- This budget includes \$4.4 million in Measure A for Paratransit SacRT Go service.
- This budget includes \$5.0 million in Neighborhood Shuttle Measure A for SmaRT Ride service.
- This budget reflects a \$14.8 million or 32.4% increase in TDA-LTF over the FY 2021 Amended Budget to reflect trends in sales tax collection and the City of Elk Grove annexation.
- This also includes a \$0.8 million reduction in the Low Carbon Transit Operations Program (LCTOP) revenue, which
 is a State Cap and Trade program established in 2014 that provides funds to public transportation agencies
 throughout California for operations that reduce greenhouse gas emissions.
- This includes a reduction of \$3.7 million in TDA-STA, which eliminates TDA-STA from operating budget and transfers it to capital budget with exceptions of \$0.1 million of Elk Grove STA.

Federal

This category includes formula-based allocations to SacRT from the federal government. Each year Congress authorizes the appropriation, and the FTA allocates the dollars to the region. SacRT can use the funds for operating, planning, and capital, subject to specific regulations.

The FY 2022 Proposed Budget proposes \$72.2 million in federal funding, an increase of \$1.0 million (1.3%) from the FY 2021 Amended Budget of \$71.2 million.

- This budget includes \$1.1 million in Job Access/Reverse Commute funding, which is the same level of funding as in FY 2021.
- SacRT Section 5307 Urbanized Area funds and Section 5337 State of Good Repair funds are budgeted on capital with exception of \$1.4 million of Section 5307 for Elk Grove that are budgeted in operating budget.
- This budget includes \$31.1 million in the Coronavirus Aid, Relief, and Economic Security Act (CARES Act) funds, which is a reduction of \$38.3 million from FY 2021.
- This budget includes \$37.9 million in the Coronavirus Response and Relief Supplemental Appropriations Act of 2021 (CRRSAA) funds, which is a new revenue source in FY 2022.
- This budget includes \$0.7 million in Congestion Mitigation and Air Quality Improvement funds (CMAQ) for Causeway Connection new service to UC Davis.



Revenues (continued)

Other

This category includes investment income, commercial real estate leases, advertising income, bus book sales, fare evasion fines, promotional item sales, photo identification activities, and parking revenue.

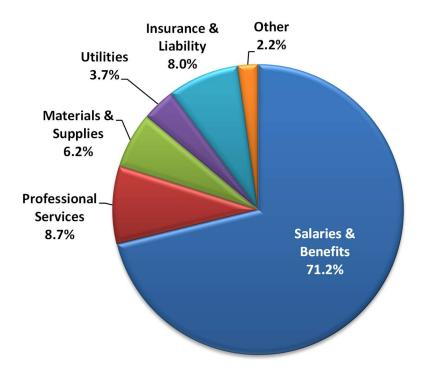
The FY 2022 Proposed Budget includes \$5.5 million in other revenue, which is an increase of \$0.6 million (13.6%) from the FY 2021 Amended Budget of \$4.9 million.

- This includes \$0.6 million in ECOS settlement revenue for Folsom late-night service.
- This includes \$1.5 million for the sale of Low Carbon Credits through the State Cap and Trade program, which is an increase of \$0.03 million over the FY 2021 Amended Budget.
- This includes a decrease of \$0.1 million in Investment income.
- This reflects a decrease of \$0.2 million in Advertising revenue.
- This reflects an increase of \$1.1 million in Miscellaneous Income due to extension of CNG tax rebate program.



Expenses

FY 2022 Operating Expenses by Expense Category



(Dollars in Thousands)

	FY 2019	FY 2020	FY 2021	FY 2022	FY 2021	to FY 2022
	Actual	Actual	Budget	Budget	\$ Change	% Change
Salaries & Benefits	\$ 116,540	\$ 128,291	\$ 143,575	\$ 152,505	\$ 8,930	6.2%
Professional Services	22,776	22,137	19,628	18,621	(1,007)	-5.1%
Materials & Supplies	10,844	11,490	13,818	13,304	(514)	-3.7%
Utilities	6,761	6,821	7,828	8,018	190	2.4%
Insurance & Liability	14,011	9,931	14,917	17,036	2,119	14.2%
Other	3,262	3,038	4,642	4,803	161	3.5%
Operating Expenses	\$ 174,195	\$ 181,708	\$ 204,408	\$ 214,287	\$ 9,879	4.8%



Expenses (continued)

Salaries & Benefits

This category includes payroll and benefits for all positions authorized by the Board of Directors. It accounts for wages, overtime, pension, dental, medical, FICA, vision, and all other SacRT-paid employee benefits.

The FY 2022 Proposed Budget proposes \$152.5 million for salaries and benefits, an increase of \$8.9 million (6.2%) from the FY 2021 Amended Budget of \$143.6 million.

- The Fiscal Year 2022 Proposed Budget includes 1,450 funded positions, which is an increase of 27 funded positions from the Fiscal Year 2021 Amended Budget of 1,423 funded positions. See Positions section on page 23 for details.
- Straight time pay, overtime and personal service contract costs increased by \$4.1 million (5.1%) from the FY 2021
 Amended Budget of \$81.0 million. This reflects various District position salary adjustments and the cost of additional
 positions for SacRT new Paratransit service.
- Fringe Benefit costs increased by \$4.4 million (6.8%) from the FY 2021 Amended Budget of \$64.6 million. This reflects an increase of \$0.4 million in FICA costs, \$2.4 million in pension costs, \$0.9 million in medical, dental, life and vision costs, and \$0.7 million in vacation and sick leave accrual, etc.
- Capital recovery and indirect savings decreased by \$0.4 million (-19.8%) from the FY 2021 Amended Budget of \$2.1 million. This represents labor charged to capital projects and other initiatives such as the Connect Card Consortium which results in a reduction in costs.

Professional Services

This category includes transit security, equipment maintenance, facilities maintenance, legal services, and services provided by outside consultants.

The FY 2022 Proposed Budget proposes \$18.6 million for Professional Services, a reduction of \$1.0 million (-5.1%) from the FY 2021 Amended Budget of \$19.6 million.

- This budget includes \$6.5 million in security services cost.
- This budget includes \$3.1 million in outside services cost.
- This also includes \$1.2 million in software/cloud services cost.
- This includes \$0.6 million in Paratransit maintenance cost.
- This budget includes a reduction of \$2.1 million in Contract maintenance due to numerous IT upgrades included in FY 2021 Amended budget that are not on-going operating cost.
- This reflects a \$0.1 million increase in tire lease cost due to additional tires needed for Paratransit vehicles.
- This reflects the FY 2022 portion of multi-year contracts for professional services.

Materials & Supplies

This category includes fuel, bus and light rail parts, small maintenance tools and equipment, cleaning supplies, printing materials, and general office supplies.

The FY 2022 Proposed Budget proposes \$13.3 million for materials and supplies, a reduction of \$0.5 million (-3.7%) from the FY 2021 Amended Budget of \$13.8 million.



Expenses (continued)

- This budget includes a reduction of \$1.2 million in gasoline cost to reflect paratransit vehicles fueling needs.
- This budget includes a reduction of \$0.3 million in COVID-19 supplies cost.
- This budget reflects a \$0.8 million increase in CNG cost due to additional Elk Grove buses that need to be fueled.
- This also includes an increase of \$0.2 million in bus parts due to an increased number of vehicles serviced.

Utilities

This category includes electricity, water, gas, refuse, and telephone for bus, light rail, and administrative facilities.

The FY 2022 Proposed Budget proposes \$8.0 million for Utilities, an increase of \$0.2 million (2.4%) from the FY 2021 Amended Budget of \$7.8 million.

- This budget includes a reduction of \$0.4 million in electricity cost for electric bus charging to reflect spending trend.
- This budget reflects an increase of \$0.3 million in telephone cost due to higher cell phone usage.
- This budget also reflects an increase in traction power and facilities electricity cost by \$0.1 million each to reflect increases in SMUD rates.

Insurance & Liability

This category includes premiums, claims, and attorney fees related to personal liability insurance, property damage insurance, workers' compensation claims, and commercial insurance for amounts in excess of self-insured amounts.

The FY 2022 Proposed Budget proposes \$17.0 million for Insurance & Liability, an increase of approximately \$2.1 million (14.2%) from the FY 2021 Amended Budget of \$14.9 million.

- This budget reflects an increase of \$0.3 million in the projected claim reserves for Property and Liability for FY 2022.
- This also reflects a reduction of \$0.6 million in the projected claim reserves for Workers' Compensation for FY 2022.
- The budget includes an increase of \$1.7 million in excess liability insurance cost due to challenging market conditions.
- The budget also includes an increase of \$0.6 million in property insurance premium due to increased number of revenue vehicles in service.
- This also reflects increases in FY 2022 estimated insurance premium costs due to a tighter and more competitive insurance market.

Other

This category includes but is not limited to travel and training, seminars, dues and subscriptions, awards and ceremonies, building leases, equipment leases, taxes, freight, advertising, legal notices, and banking fees.

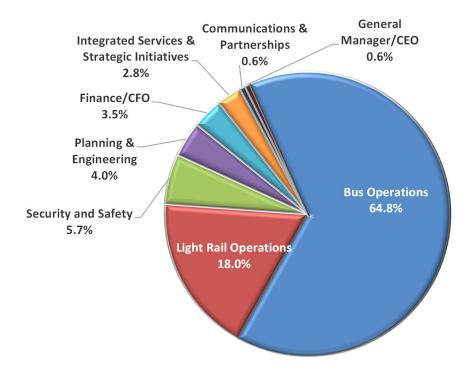
The FY 2022 Proposed Budget proposes \$4.8 million for other expenditures, an increase of \$0.2 million (3.5%) from the FY 2021 Amended Budget of \$4.6 million.

- This budget includes a reduction of \$0.2 million in Connect card fees due to lower usage with ridership declines.
- This budget reflects a reduction of \$0.2 million in interest expense due to reduced line of credit usage.
- This budget reflects a reduction of \$0.1 million in banking fees due to SacRT improved financial condition.
- This budget reflects an increase of \$0.5 million in property leases due to Elk Grove facility lease cost.
- This budget reflects an increase of \$0.1 million in Contingency account.



Positions

FY 2022 Positions by Division



	FY 2019	FY 2020	FY 2021	FY 2022	FY 2021 to
Division	Funded	Funded	Funded	Funded	FY 2022
General Manager/CEO	26	19	16	9	-7
Planning & Engineering	28	22	57	58	1
Bus Operations	937	1063	1196	939	-257
Light Rail Operations	0	0	0	261	261
Integrated Services & Strategic Initiatives	0	55	33	41	8
Engineering & Facilities	48	0	0	0	0
Finance/CFO	48	45	47	51	4
Communications & Partnerships	30	0	0	9	9
Security, Safety and Customer Satisfaction	73	53	74	82	8
Total	1,190	1,257	1,423	1,450	27



Positions (continued)

From FY 2021 to FY 2022, SacRT had a net increase of 27 funded positions. The changes reflected in the FY 2022 Proposed Budget are as follows:

General Manager/CEO Division had a net decrease of 7 funded positions. The position change is as follows:

- Transferred Senior Community & Government Affairs Officer and Senior Community Relations Officer to Communications and Partnerships Division.
- Funded 1 Attorney I.
- Transferred 1 Senior Attorney from Procurement.
- Transferred 7 positions from GM/CEO to Communications and Partnerships Division.

Planning and Engineering Division had a net increase of 1 funded position. The position change is as follows:

- Transferred 1 Internal Auditor to Integrated Services and Strategic Initiatives Division.
- Added and funded 6 positions: 1 Facilities Supervisor, 1 Facilities Maintenance Mechanic, 1 Storekeeper, 1
 Administrative Technician, 1 Assistant Resident Engineer and 1 Sr. Planner.
- Transferred 4 Scheduling to Bus Operations Division.

Operations Division split into Bus Operations and Light Rail Operations Divisions for a net increase of 4 positions.

Bus Operations Division had a net decrease of 257 funded positions. The position changes are as follows:

- Eliminated 2 AVP positions: 1 Bus Operations and 1 Light Rail Operations.
- Converted VP, Operations to VP, Bus Operations.
- Added 2 funded positions: 1 Administrative Technician and 1 Program Analyst.
- Transferred 119 Light Rail Transportations, 102 Light Rail Maintenance and 40 Light Rail Wayside to Light Rail Operations Division.
- Transferred 4 Scheduling from Planning and Engineering Division.

Light Rail Operations Division had a net increase of 261 funded positions. The position changes are as follows:

- Added VP, Light Rail Operations.
- Transferred 119 Light Rail Transportations, 102 Light Rail Maintenance and 40 Light Rail Wayside from Bus Operations Division.
- Unfunded 1 black box Light Rail Vehicle Technician.

Integrated Services and Strategic Initiatives Division had a net increase of 8 positions. The position changes are as follows:

- Added and funded 7 positions: 1 Administrative Assistant II HLC, 1 Administrative Technician, 1 Manager, Training and Workforce Development, 1 Training Analyst, 1 Network Operations Technician, 1 Senior Cybersecurity Engineer, and 1 Senior Network Operations Engineer.
- Transfer 1 Internal Auditor from Planning and Engineering Division.
- Reclass 1 IT Technician II to 1 IT Network Operations Technician; 1 Human Resources Analyst II to 1 Senior Human Resources Analyst; 1 Manager, Network and End User Operations to Senior Manager, Network and End User Operations.

Finance/Chief Financial Officer (CFO) Division had a net increase of 4 funded positions. The position changes are as follows:

- Added and funded 5 positions: 1 Payroll Analyst, 1 Manager, Capital and Project Control and 3 Procurement Analyst
 II.
- Swap funding from Risk Technician to Risk Analyst II.
- Transferred 1 Senior Attorney to General Manager Division.



Positions (continued)

Communications and Partnerships Division was reinstated. It had a net increase of 9 positions. The position changes are as follows:

- Transferred Senior Community and Government Affairs Officer and Senior Community Relations Officer from General Manager Division.
- Reclass Chief, Communications Officer to VP, Communications and Partnerships.
- Transferred 7 positions to Communications from General Manager Division.

Security, Safety and Customer Satisfaction Division had a net increase of 8 funded positions:

- Added and funded 6 positions: 1 Social Worker, 4 Transit Ambassador and 1 Safety Specialist II.
- Eliminated 2 Transit Fare Inspectors.
- Converted and added 3 SOC Security Leads.
- Reclass 1 Senior Safety Specialist to 2 Safety Specialist I.



Capital Improvement Plan

Project Overview

The following tables and chart represent the Capital Budget as it pertains to the FY 2022 Budget for the projects listed. The full five-year Capital Improvement Program (CIP) will be Amended by a separate Board action and will cover capital funding priorities between fiscal years 2022 through 2026, and beyond to 2052.

The amounts contained in the FY 2022 Proposed Budget only pertain to items where anticipated funding sources have been identified and are programmed for FY 2022, or where SacRT has applied for, or intends to apply for, competitive grant funds for the project, and grant funds will be available in FY 2022 if awarded.

The FY 2022 Capital Budget includes the addition of the following projects:

Maintenance Building

B165 Electric Bus Charging Infrastructure

Passenger Stations

B150	Watt/I-80 On-Site Transit Center Improvements
M018	Bus Stop Improvement Plan
R314	Light Rail Station Low Floor Vehicle Conversion
R327	Sac Valley Station Loop Design/Construct.

Other

M008	Transit Action (Long-Range) Plan Update
M004	Operating Revenue Bonds, Series 2012 Payment



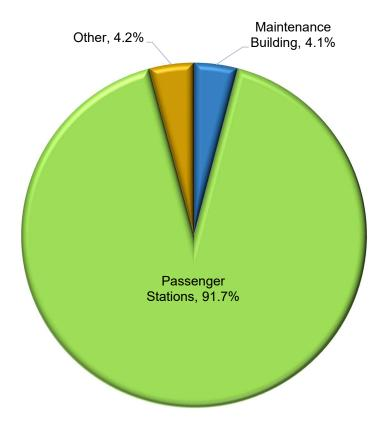
Impact of Capital Improvements on the Operating Budget

Capital projects that are approved in the current year budget will impact future operating and capital budgets as follows:

- 1. Capital projects completed in the current year will require on-going maintenance and, in case of new services, additional and on-going operating costs.
- 2. Capital projects that are not completed in the current year will require additional capital funding that may require balancing with operating funding if additional capital funds are not available.
- 3. Capital projects that are not completed in the current year will affect future years' budgets with increased operating costs in the year of completion. Future on-going operating and maintenance costs are projected using current year baseline dollars.



Capital Improvements by Category



FY 22 Capital Budget Additions by Categories

	# of Projects	l otal Budget	% of I otal
Maintenance Building	1	\$ 2,380,000	4.1%
Passenger Stations	4	\$53,461,691	91.7%
Other	2	\$ 2,450,475	4.2%
	7	\$58,292,166	100.0%



Capital Improvement Revenues

Previous Project Name			D		FY 22	Funding Additions				Decad				
Suideway	ID	Project Name	Approved	•	-	Federal	State	Local	TBD	Authorized				
404 Green Line to the Rivwr District (GL-1) 48,782,000 187,703 6,451,711 6,451,711 6,451,711 6,451,711 6,451,711 7,919 Instrument House and Signal Case Wraps 258,386 3 3 3 3 3 3 3 3 3			Capital Budget							Amount				
400 South Sacramento Corridor Phase 2 LR Extension 27,000,000 6,451,171 6,451,171 101			49 762 000	187 703	_	_	_	_	_	187 703				
F019		, ,	, ,	,	_	_	_	_	_	,				
Ca28a Binnial Bridge Inspections / Repairs 251.873 12.251					_	_	_	_	_					
Mo19				-	_	_	_	_	_	-				
Rot10 Light Rail Crossing Enhancements 1,919,676 1,261,896 1,261,896 1,301,837 310					_	_	_	_	_					
R322 Green Line Draft EIS / EIR 4,195,809 130,837 - 130,837 R328 Green Line Final EIS/EIR 1,400,000 1,400,000 - 2,622 R339 L FNS A1 / A055 RC Relocation 5,511,008 5 - 65,505,677 R359 L R Modem: 15 Min. Service to Folsom (Side Track) 67,300,000 66,508,677 - 65,505,677 R34 Bidwell Instrument House Replacement 500,000 467,115 - 467,115 R374 TPSS A1 Negative Return Cable Replacement 184,390 184,390 - 500,000 S030 Downtown/Riverfront Streetcar Project 200,000 188,668,127 - 188,668,127 To52 Track Warrant Controlled Access System 195,168 78,788 - 265,963,554 Revenue Vehicles Revenue Vehicles <td></td> <td></td> <td></td> <td></td> <td>_</td> <td>_</td> <td></td> <td>_</td> <td></td> <td>-,</td>					_	_		_		-,				
R238 Green Line Final EIS/EIR		•			_	_	_	_	_					
R244				/	_	_	_	_	_	,				
R359 TPSS A1 / A055 RC Relocation 5,511,008 5 - 5 5 6,508,677 R359 LR Modem. 15 Min. Service to Folsom (Side Track) 67,300,000 66,508,677 - 66,508,677 R364 Bidwell Instrument House Replacement 500,000 467,115 - 65,508,677 R374 TPSS A1 Negative Return Cable Replacement 184,390 184,390 - 16,000 16,143,390 R400 Light Rail State of Good Repair Maintenance 500,000 500,000 - - 188,668,127 T052 Track Warrant Controlled Access System 195,168 78,758 - - 78,758 Revenue Vehicles Siemens Light Rail Vehicle Mid-Life Overhaul 9,946,412 729,776 - 729,776 B100 Existing Bus Fleet Replacement (2020 - 2035) 21,629,000 21,629,000 - 2,629,635,544 B142 Neighborhood Ride Vehicle Replacements 2,689,028 17,792 - 729,776 B159 Microtransit: 20 zero Emission Vehicles & Chargers 5,519,200 </td <td></td> <td></td> <td></td> <td>, ,</td> <td>_</td> <td>_</td> <td>_</td> <td>_</td> <td>_</td> <td></td>				, ,	_	_	_	_	_					
R359 LR Modern. 15 Min. Service to Folsom (Side Track) 67,300,000 66,508,677 - - 66,508,677 R364 Bidwell Instrument House Replacement 500,000 184,390 - - 467,115 R374 TPSS A1 Negative Return Cable Replacement 184,390 - - - 184,390 R400 Light Rail State of Good Repair Maintenance 500,000 500,000 - - - 500,000 S030 Downtown/Riverfront Streetcar Project 200,000 18,681,27 - - - 265,963,554 Ryser Revenue Vehicles Revenue Vehicles <td <="" colspan="4" td=""><td></td><td></td><td></td><td></td><td>_</td><td>_</td><td>_</td><td>_</td><td>_</td><td></td></td>	<td></td> <td></td> <td></td> <td></td> <td>_</td> <td>_</td> <td>_</td> <td>_</td> <td>_</td> <td></td>								_	_	_	_	_	
R364 Bidwell Instrument House Replacement 500,000 467,115					_	_	_	_	_					
R374		· · · · · · · · · · · · · · · · · · ·			_	_	_	_	_					
R400 Light Rail State of Good Repair Maintenance 500,000 500,000 - - 500,000 S030 Downtown/Riverfront Streetcar Project 200,000,000 188,668,127 - - 188,668,127 T052 Track Warrant Controlled Access System 195,168 78,758 - - - 265,963,554 Revenue Vehicles Revenue Vehicles Siemens Light Rail Vehicle Mid-Life Overhaul 9,946,412 729,776 - - 729,776 B100 Existing Bus Fleet Replacement (2020 - 2035) 21,629,000 21,629,000 - - 21,629,000 B142 Neighborhood Ride Vehicle Replacements 2,689,028 11,792 - - 17,792 B155 Microtransit: 20 Zero Emission Vehicles & Chargers 1,457,493 617,295 - - - 9,875,570 B164 Airport Service Expansion ZEB Buses (10-40') 9,926,957 9,875,570 - - 9,875,570 B173 O'NG Tank Replacements (91) 63,500,000 - <td< td=""><td></td><td>•</td><td>,</td><td>,</td><td>_</td><td>_</td><td>_</td><td>_</td><td>_</td><td>. , .</td></td<>		•	,	,	_	_	_	_	_	. , .				
S030 Downtown/Riverfront Streetcar Project 200,000,000 188,668,127 188,668,127 195,168 78,758 78,758 7		•			_	_	_	_	_	,				
Track Warrant Controlled Access System 195.168 78,758 -					_	_	_	_	_					
Revenue Vehicles 603,056,714 265,963,554 - - 265,963,554 651 Siemens Light Rail Vehicle Mid-Life Overhaul 9,946,412 729,776 - - - 272,976 B100 Existing Bus Fleet Replacement (2020 - 2035) 21,629,000 21,629,000 - - - 21,629,000 B142 Neighborhood Ride Vehicle Replacements 2,689,028 17,792 - - - 617,292 B155 Microtransit: 20 Zero Emission Vehicles & Chargers 1,457,493 617,295 - - - 617,292 B159 Microtransit: 20 Zero Emission Vehicles & Chargers 1,457,493 617,295 - - - 617,292 B164 Airport Service Expansion ZEB Buses (10-40") 9,926,957 9,875,570 - - - 9,875,570 B170 CNG Tank Replacements - 2006 Orion Buses 370,000 370,000 - - - 63,500,000 B173 40' CNG Buse Replacements (91) 63,500,000 63,500,000 - - -			, ,		_	_	_	_	_					
651 Siemens Light Rail Vehicle Mid-Life Overhaul 9,946,412 729,776 - - - - 729,776 B100 Existing Bus Fleet Replacement (2020 - 2035) 21,629,000 21,629,000 - - - - 21,629,000 B142 Neighborhood Ride Vehicle Replacements 2,689,028 17,792 - - - - 17,792 B155 Microtransit: 60 Zero Emission Vehicles & Chargers 1,457,493 617,295 - - - - 617,295 B159 Microtransit: 20 Zero Emission Vehicles & Chargers 5,519,200 5,519,200 - - - - 5,519,200 B164 Airport Service Expansion ZEB Buses (10-40') 9,926,957 9,875,570 - - - 9,875,570 B170 CNG Tank Replacements (91) 63,500,000 370,000 370,000 - - - - 63,500,000 B173 40' CNG Buse Replacement (91) 63,500,000 335,256 - - - - 335,256					-	•	-	-						
651 Siemens Light Rail Vehicle Mid-Life Overhaul 9,946,412 729,776 - - - - 729,776 B100 Existing Bus Fleet Replacement (2020 - 2035) 21,629,000 21,629,000 - - - - 21,629,000 B142 Neighborhood Ride Vehicle Replacements 2,689,028 17,792 - - - - 17,792 B155 Microtransit: 60 Zero Emission Vehicles & Chargers 1,457,493 617,295 - - - - 617,295 B159 Microtransit: 20 Zero Emission Vehicles & Chargers 5,519,200 5,519,200 - - - - 5,519,200 B164 Airport Service Expansion ZEB Buses (10-40') 9,926,957 9,875,570 - - - 9,875,570 B170 CNG Tank Replacements (91) 63,500,000 370,000 370,000 - - - - 63,500,000 B173 40' CNG Buse Replacement (91) 63,500,000 335,256 - - - - 335,256	Revenue	Vehicles												
B100 Existing Bus Fleet Replacement (2020 - 2035) 21,629,000 21,629,000 - - - - - 21,629,000 B142 Neighborhood Ride Vehicle Replacements 2,689,028 17,792 - - - - - 17,792 B155 Microtransit: 6 Zero Emission Vehicles & Chargers 1,457,493 617,295 - - - - - 617,295 B159 Microtransit: 20 Zero Emission Vehicles & Chargers 5,519,200 5,519,200 - - - - - - 5,519,200 B164 Airport Service Expansion ZEB Buses (10-40') 9,926,957 9,875,570 - - - - - - 370,000 B173 40' CNG Tank Replacements - 2006 Orion Buses 370,000 370,000 - - - - - - - - 370,000 B173 40' CNG Buse Replacements (91) 63,500,000 63,500,000 - - - - - - - 63,500,000 B178 Folsom Cutaway Bus Replacement 1,378,145 1,354,762 - - - - - - - 63,500,000 B178 Folsom Cutaway Bus Replacement 925,000 925,000 925,000 - - - - - - - 925,000 P013 SacRT GO Vehicle Replacement 2,600,000 2,600,000 - - - - - - - 2,600,000 P014 SmaRT Ride Vehicle Replacement 1,525,000 1,525,000 - - - - - - - 2,600,000 P014 SmaRT Ride Vehicle Replacement 1,525,000 479,071 - - - - - - 2,500,000 R085 UTDC Light Rail Vehicles (18) 235,736,851 235,736,851 - - - - - - - 2,552,000 R086 UTDC Light Rail Vehicles (18) 235,736,851 235,736,851 - - - - - - - - -			9 946 412	729 776	_	_	_	_	_	729 776				
B142 Neighborhood Ride Vehicle Replacements 2,689,028 17,792 - - - - 17,792 B155 Microtransit: 6 Zero Emission Vehicles & Chargers 1,457,493 617,295 - - - 617,295 B159 Microtransit: 20 Zero Emission Vehicles & Chargers 5,519,200 5,519,200 - - - - 5,519,200 B164 Airport Service Expansion ZEB Buses (10-40') 9,926,957 9,875,570 - - - - 9,875,570 B170 CNG Tank Replacements - 2006 Orion Buses 370,000 370,000 - - - - - 63,500,000 B173 40' CNG Buse Replacements (91) 63,500,000 63,500,000 - - - - - 63,500,000 B178 Folsom Cutaway Bus Replacement 1,378,145 1,354,762 - - - - 63,500,000 B178 Folsom Cutaway Bus Replacement (approx. 40+) 7,263,520 35,256 - - - - - - 35,256 P012 Cutaway Vehicle Ride Improvement 925,000 925,000 - - - - - 2,600,000 P013 SacRT GO Vehicle Replacement 2,600,000 2,500,000 - - - - 2,600,000 P014 SmaRT Ride Vehicle Replacement 1,525,000 1,525,000 - - - - 2,600,000 R001 CAF/Siemens LR Vehicle Painting/Exterior Work 995,000 479,071 - - - - - 479,071 R085 UTDC Light Rail Vehicles (18) 235,736,851 235,736,851 - - - - - - 235,736,851 R115 Replacement Light Rail Vehicles (18) 235,736,851 235,736,851 - - - - - - - 106,230,277 R366 Light Rail Vehicles: Good Line 15 Min. Service (7 Exp.) 46,500,000 46,500,000 - - - - - - - 46,500,000 R370,000 - - - - - - - - -		•	, ,	,	_	_	_	_	_					
B155 Microtransit: 6 Zero Emission Vehicles & Chargers 1,457,493 617,295 - - - - 617,295 B159 Microtransit: 20 Zero Emission Vehicles & Chargers 5,519,200 5,519,200 - - - - 5,519,200 B164 Airport Service Expansion ZEB Buses (10-40') 9,926,957 9,875,570 - - - - 9,875,570 B170 CNG Tank Replacements - 2006 Orion Buses 370,000 370,000 - - - - - 370,000 B173 40' CNG Buse Replacements (91) 63,500,000 63,500,000 - - - - - - 63,500,000 B178 Folsom Cutaway Bus Replacement (approx. 40+) 7,263,520 35,256 - - - - - - 35,256 P012 Cutaway Vehicle Replacement (approx. 40+) 7,263,520 35,256 - - - - - - 925,000 P013 SacRT GO Vehicle Replacement 2,600,000 2,600,000 - - - - - - 2,600,000 P014 SmaRT Ride Vehicle Replacement 1,525,000 479,071 - - - - - 479,071 R085 UTDC Light Rail Vehicle Retrofit - 14 vehicles 235,736,851 235,736,851 - - - - - - 235,736,851 R15 Replacement Light Rail Vehicles (18) 235,736,851 235,736,851 - - - - - - 235,736,851 R15 Replacement New Low-Floor LRVs (13) 75,820,672 55,217,444 R125 CAF Fleet Mid-Life Component Overhaul 106,230,277 106,230,277 - - - - - 46,500,000 R030 LR Vehicles: Green Line 15 Min. Service (7 Exp.) 46,500,000 46,500,000 - - - - - - - 46,500,000 R030 LR Vehicles: Green Line 15 Min. Service (7 Exp.) 46,500,000 46,500,000 - - - - - - - - -		• • • • • • • • • • • • • • • • • • • •			_	_	_	_	_					
B159 Microtransit: 20 Zero Emission Vehicles & Chargers 5,519,200 5,519,200 - - - - 5,519,200 B164 Airport Service Expansion ZEB Buses (10-40') 9,926,957 9,875,570 - - - - 9,875,570 B170 CNG Tank Replacements - 2006 Orion Buses 370,000 370,000 - - - - - 370,000 B173 40' CNG Buse Replacements (91) 63,500,000 63,500,000 - - - - - 63,500,000 B178 Folsom Cutaway Bus Replacement 1,378,145 1,354,762 - - - - - - 63,500,000 B178 Folsom Cutaway Bus Replacement (approx. 40+) 7,263,520 35,256 - - - - - - - 35,256 P012 Cutaway Vehicle Replacement (approx. 40+) 7,263,520 35,256 - - - - - - 35,250 P013 SacRT GO Vehicle Replacement 2,600,000 2,600,000 - - - - - - 2,600,000 P014 SmaRT Ride Vehicle Replacement 1,525,000 1,525,000 - - - - - 2,600,000 R001 CAF/Siemens LR Vehicle Painting/Exterior Work 995,000 479,071 - - - - - 479,071 R085 UTDC Light Rail Vehicle Retrofit - 14 vehicles 23,564,495 (449) - - - - - 235,736,851 R115 Replacement Light Rail Vehicles (18) 235,736,851 235,736,851 - - - - - 235,737,4851 R115 Replacement New Low-Floor LRVs (13) 75,820,672 55,217,444 - - - - - - 50,217,444 R125 CAF Fleet Mid-Life Component Overhaul 106,230,277 106,230,277 - - - - - - - 106,230,277 R366 Light Rail Vehicles: Gold Line 15 Min. Service (7 Exp.) 42,081,599 30,919,253 - - - - - - - - -		•	, , -		_	_	_	_	_	, -				
B164 Airport Service Expansion ZEB Buses (10-40') 9,926,957 9,875,570 - - - - 9,875,570 B170 CNG Tank Replacements - 2006 Orion Buses 370,000 370,000 - - - - - 370,000 B173 40' CNG Buse Replacements (91) 63,500,000 63,500,000 - - - - - 63,500,000 B178 Folsom Cutaway Bus Replacement 1,378,145 1,354,762 - - - - - 63,500,000 B178 Folsom Cutaway Bus Replacement (approx. 40+) 7,263,520 35,256 - - - - - - 35,256 CUtaway Vehicle Replacement (approx. 40+) 7,263,520 35,256 - - - - - - 925,000 CUtaway Vehicle Ride Improvement 925,000 925,000 - - - - - - 925,000 CUtaway Vehicle Replacement 2,600,000 2,600,000 - - - - - - 2,600,000 CUtaway Vehicle Replacement 1,525,000 1,525,000 - - - - - - 2,600,000 CUtaway Vehicle Replacement 1,525,000 1,525,000 - - - - - - 2,600,000 CUtaway Vehicle Replacement 1,525,000 1,525,000 - - - - - - 1,525,000 CUtaway Vehicle Replacement 1,525,000 1,525,000 - - - - - - 1,525,000 CUtaway Vehicle Replacement 1,525,000 1,525,000 - - - - - - 1,525,000 CUtaway Vehicle Replacement 1,525,000 1,525,000 - - - - - - - 1,525,000 CUtaway Vehicle Replacement 1,525,000 1,525,000 - - - - - - - - -		•			_	_	_	_	_					
B170 CNG Tank Replacements - 2006 Orion Buses 370,000 370,000 -				, ,	_	_	_	_						
B173 40' CNG Buse Replacements (91) 63,500,000 63,500,000 - - - - - 63,500,000 B178 Folsom Cutaway Bus Replacement 1,378,145 1,354,762 - - - - - - 1,354,762 P009 Paratransit Vehicle Replacement (approx. 40+) 7,263,520 35,256 - - - - - - - 925,000 P012 Cutaway Vehicle Ride Improvement 925,000 925,000 - - - - - - 925,000 P013 SacRT GO Vehicle Replacement 2,600,000 2,600,000 - - - - - - 2,600,000 P014 SmaRT Ride Vehicle Replacement 1,525,000 1,525,000 - - - - - - - - 2,600,000 R001 CAF/Siemens LR Vehicle Painting/Exterior Work 995,000 479,071 - - - - - - - 479,071 R085 UTDC Light Rail Vehicles Retrofit - 14 vehicles 25,564,495 (449)			, ,		_	_	_	_	_					
B178 Folsom Cutaway Bus Replacement 1,378,145 1,354,762 - - - - - 1,354,762 P009 Paratransit Vehicle Replacement (approx. 40+) 7,263,520 35,256 - - - - - - - 35,256 P012 Cutaway Vehicle Ride Improvement 925,000 925,000 - - - - - 925,000 P013 SacRT GO Vehicle Replacement 2,600,000 2,600,000 - - - - - - 2,600,000 P014 SmaRT Ride Vehicle Replacement 1,525,000 1,525,000 - - - - - - 2,600,000 R001 CAF/Siemens LR Vehicle Replacement 995,000 479,071 - - - - - 479,071 R085 UTDC Light Rail Vehicle Retrofit - 14 vehicles 25,564,495 (449) - - - - - 449,001 R100 Replacement Light Rail Vehicles (18) 235,					_	_	_	_	_					
P009 Paratransit Vehicle Replacement (approx. 40+) 7,263,520 35,256 -		. , ,	, ,		_	_	_	_		,,				
P012 Cutaway Vehicle Ride Improvement 925,000 925,000 - - - - - 925,000 P013 SacRT GO Vehicle Replacement 2,600,000 2,600,000 - - - - - - 2,600,000 P014 SmaRT Ride Vehicle Replacement 1,525,000 1,525,000 - - - - - - - 1,525,000 R001 CAF/Siemens LR Vehicle Painting/Exterior Work 995,000 479,071 - - - - - - 479,071 R085 UTDC Light Rail Vehicle Retrofit - 14 vehicles 25,564,495 (449) - - - - - - 479,071 R100 Replacement Light Rail Vehicles (18) 235,736,851 235,736,851 - - - - - - - 235,736,851 R115 Replacement New Low-Floor LRVs (13) 75,820,672 55,217,444 - - - - - - - 55,217,444					_	_	_	_	_					
P013 SacRT GO Vehicle Replacement 2,600,000 2,600,000 - - - - - - 2,600,000 P014 SmaRT Ride Vehicle Replacement 1,525,000 1,525,000 -<				,	_	_	_	_	_					
P014 SmaRT Ride Vehicle Replacement 1,525,000 1,525,000 - - - - - 1,525,000 R001 CAF/Siemens LR Vehicle Painting/Exterior Work 995,000 479,071 - - - - - 479,071 R085 UTDC Light Rail Vehicle Retrofit - 14 vehicles 25,564,495 (449) - <t< td=""><td></td><td></td><td>· · · · · · · · · · · · · · · · · · ·</td><td></td><td>_</td><td>_</td><td>_</td><td>_</td><td>_</td><td></td></t<>			· · · · · · · · · · · · · · · · · · ·		_	_	_	_	_					
R001 CAF/Siemens LR Vehicle Painting/Exterior Work 995,000 479,071 - - - - - 479,071 R085 UTDC Light Rail Vehicle Retrofit - 14 vehicles 25,564,495 (449) - - - - - 449) R100 Replacement Light Rail Vehicles (18) 235,736,851 235,736,851 - - - - - - 235,736,851 R115 Replacement New Low-Floor LRVs (13) 75,820,672 55,217,444 - - - - - - 55,217,444 R125 CAF Fleet Mid-Life Component Overhaul 106,230,277 106,230,277 - - - - - - 106,230,277 R366 Light Rail Vehicles: Gold Line 15 Min. Service (7 Exp.) 42,081,599 30,919,253 - - - - - - 30,919,253 R368 LR Vehicles: Green Line 15 Min SVS to T9 (7 Exp.) 46,500,000 46,500,000 - - - - - - - -		•	, ,		_	_	_	_	_					
R085 UTDC Light Rail Vehicle Retrofit - 14 vehicles 25,564,495 (449) - - - - - - (449) R100 Replacement Light Rail Vehicles (18) 235,736,851 235,736,851 - - - - - - 235,736,851 R115 Replacement New Low-Floor LRVs (13) 75,820,672 55,217,444 - - - - - - 55,217,444 R125 CAF Fleet Mid-Life Component Overhaul 106,230,277 106,230,277 - - - - - - - 106,230,277 R366 Light Rail Vehicles: Gold Line 15 Min. Service (7 Exp.) 42,081,599 30,919,253 - - - - - 30,919,253 R368 LR Vehicles: Green Line 15 Min SVS to T9 (7 Exp.) 46,500,000 46,500,000 - - - - - - 46,500,000					_	_	_	_	_					
R100 Replacement Light Rail Vehicles (18) 235,736,851 235,736,851 - - - - - 235,736,851 R115 Replacement New Low-Floor LRVs (13) 75,820,672 55,217,444 - - - - - - 55,217,444 R125 CAF Fleet Mid-Life Component Overhaul 106,230,277 106,230,277 - - - - - - 106,230,277 R366 Light Rail Vehicles: Gold Line 15 Min. Service (7 Exp.) 42,081,599 30,919,253 - - - - - 30,919,253 R368 LR Vehicles: Green Line 15 Min SVS to T9 (7 Exp.) 46,500,000 46,500,000 - - - - - 46,500,000				,	_	_	_	_	_					
R115 Replacement New Low-Floor LRVs (13) 75,820,672 55,217,444 - - - - - 55,217,444 R125 CAF Fleet Mid-Life Component Overhaul 106,230,277 106,230,277 - - - - - - 106,230,277 R366 Light Rail Vehicles: Gold Line 15 Min. Service (7 Exp.) 42,081,599 30,919,253 - - - - - - 46,500,000 R368 LR Vehicles: Green Line 15 Min SVS to T9 (7 Exp.) 46,500,000 46,500,000 - - - - - - 46,500,000				, ,	_	_	_	_	_	` '				
R125 CAF Fleet Mid-Life Component Overhaul 106,230,277 106,230,277 106,230,277 R366 Light Rail Vehicles: Gold Line 15 Min. Service (7 Exp.) 42,081,599 30,919,253 R368 LR Vehicles: Green Line 15 Min SVS to T9 (7 Exp.) 46,500,000 46,500,000 40,500,000					_	-	-	-						
R366 Light Rail Vehicles: Gold Line 15 Min. Service (7 Exp.) 42,081,599 30,919,253 30,919,253 R368 LR Vehicles: Green Line 15 Min SVS to T9 (7 Exp.) 46,500,000 46,500,000 46,500,000					_	_	_	_						
R368 LR Vehicles: Green Line 15 Min SVS to T9 (7 Exp.) 46,500,000 46,500,000 46,500,000					_	_	-	-	-					
		• , , ,			_	_	_	-	_					
	.1000	Ert vollidios. Groom Eino To Will Gvo to 10 (7 Exp.)		, ,			-							



Capital Improvement Revenues (continued)

		Previous		FY 22		Funding A	Additions		Board
ID	Project Name	Approved Capital Budget	Carry Forward	Budget Increases	Federal	State	Local	TBD	Authorized Amount
Mainten	ance Building								
715	Bus Maintenance Facility 2 (Phase 1 & 2)	25,383,587	1,096,418	_	_	_	_	-	1,096,418
B144	BMF1 CNG Fueling Facility Upgrades	4,285,684	3,863,214	_	-	-	-	-	3,863,214
B151	Above Ground Gas Tank	2,000,000	2,000,000	_	-	-	-	-	2,000,000
B153	BMF1 Ground Well Monitoring	153,683	21,366	-	-	-	_	-	21,366
B165	Electric Bus Charging Infrastructure	7,000,000	6,865,601	2,380,000	-	-	_	2,380,000	9,245,601
B180	BMF 1 In-Ground Lift Replacement	872,154	872,154	-	-	-	_	-	872,154
B400	Bus Sysemt Capital Improv. State of Good Repair	500,000	500,000	-	-	-	-	-	500,000
F033	Cutaway and Non-Revenue Fuel Station	805,000	805,000	-	-	-	-	-	805,000
F035	South Area BMF	70,725,000	70,725,000	-	-	-	-	-	70,725,000
R324	Light Rail Portable Jacking System	175,000	52,596	-	-	-	-	-	52,596
R343	Whiting In-Floor Hoist Inspection and Repair	254,817	152,653	-	-	-	-	-	152,653
R362	Light Rail Wheel Truing Machine Procurement	3,400,000	3,400,000	-	-	-	-	-	3,400,000
R363	Tamper Refurbishment	89,880	89,822	-	-	-	-	-	89,822
R371	Y1 Substation Installation	2,760,000	2,760,000	-	-	-	-	-	2,760,000
R373	Material Storage System	655,000	655,000	-	-	-	-	-	655,000
		119,059,805	93,858,823	2,380,000		-	-	2,380,000	96,238,823
Passeng	er Stations								
B134	Fulton Avenue Bus Shelters / Bus Stops	169,435	14,158	-	-	-	-	-	14,158
B150	Watt I-80 Transit Center Improvements	10,410,780	10,199,037	504,291	-	-	-	504,291	10,703,328
B171	Citrus Heights Bus Stop Improvements	200,000	200,000	-	-	-	-	-	200,000
B172	Folsom Bus Stop Improvements	200,000	200,000	-	-	-	-	-	200,000
B179	Bus Stop Improvements	1,461,166	1,461,166	-	-	-	-	-	1,461,166
M018	Bus Stop Improvement Plan	225,000	225,000	25,000	-	-	25,000	-	250,000
R055	Dos Rios Light Rail Station Design	19,687,600	17,616,414	6,112,400	4,809,000	-	-	1,303,400	23,728,814
R135	Horn Light Rail Station	5,840,604	5,299,547	-	-	-	-	-	5,299,547
R314	Light Rail Station Low Floor Vehicle Conversion	86,250,000	85,240,528	-	-	-	-	-	85,240,528
R327	Sacramento Valley Station Loop Design/Construct.	87,300,000	87,272,368	46,820,000	-	-	-	46,820,000	134,092,368
R347	Watt I-80 Elevator Replacement	990,000	526,612	-		-	-		526,612
		212,734,585	208,254,831	53,461,691	4,809,000	-	25,000	48,627,691	261,716,522
Fare Col	lection								
R354	Fare Vending Machine (FVM) Enhancements	9,745,317	1,637,378	-	-	-	-	-	1,637,378
T041	Upgrade for Connect Card	35,000	35,000	-	-	-	-	-	35,000
T046	Connect Card Implementation-Consultant (Part 2)	118,000	20,836	-	-	-	-	-	20,836
T053	Connect Card Initial Project Launch	175,000	-	-	-	-	-	-	-
T059	Farebox-FVM-Zip Pass Integration	650,000	649,800	-	-	-	-	-	649,800
T067	Connect Card Version 2.0	7,500,000	7,500,000				-		7,500,000
		18,223,317	9,843,014	-	-	-	-	-	9,843,014



Capital Improvement Revenues (continued)

		Previous		FY 22		Funding	Additions		Board
		Approved	Carry Forward	Budget Increases	Federal	State	Local	TBD	Authorized
ID	Project Name	Capital Budget							Amount
Com/IT S									
964	Trapeze Implementation (TEAMS)	2,164,212	142	-	-	-	-	-	142
B147	Bus Maintenance Management Software Program	414,500	392,961	-	-	-	-	-	392,961
B169	Microtransit Scheduling Software	192,000	54,538	-	-	-	-	-	54,538
B174	Disruption Manager Software	214,866	214,866	-	-	-	-	-	214,866
B175	Intelligent Vehicle Network Upgrade (IVN3 to IVN5)	652,630	652,630	-	-	-	-	-	652,630
B176	Drive Cam	454,590	454,590	-	-	-	-	-	454,590
B177	Trapeze OPS Web	251,000	251,000	-	-	-	-	-	251,000
M009	Radio Communications System Upgrade	2,163,908	36,772	-	-	-	-	-	36,772
P011	Paratransit Service Start Up	2,000,000	154,618	-	-	-	-	-	154,618
R355	Automatic Passenger Counters for LRT	1,310,000	43,556	-	-	-	-	-	43,556
R357	Dynamic Message Signs (NEC/Blue Line)	344,412	-	-	-	-	-	-	-
T018	Building Access Upgrades	128,116	2,545	-	-	-	-	-	2,545
T022	Handheld Smart Card Reader	120,776	8,985	-	-	-	-	-	8,985
T025	Surveillance and Security Facilities Enhancements	277,986	327	-	-	-	_	-	327
T062	Data Center UPS Runtime Increase	350,000	308,588	-	-	_	_	-	308,588
T066	Historic Folsom Camera Enhancements	88,607	88,607	-	-	_	_	-	88,607
T068	Palo Alto Core Firewall Replacment	123,000	123,000	-	-	-	-	-	123,000
	·	11,250,603	2,787,725	-		-	•	-	2,787,725
Admin B	uildina								
F020	HVAC Replacements - Admin & Maint Buildings	95,325	72,533	_	-	_	_	_	72,533
F021	Facilities Maintenance & Improvements	818,996	505,455	_	_	_	_	-	505,455
F028	Administrative Equipment Optimization	700,000	700,000	_	_	_	_	-	700,000
F030	Admin Building Lobby Remodel	200,000	149,398	_	_	_	_	-	149,398
F031	R Street Operation & Security Build Out	750,000	663,485	_	_	_	_	-	663,485
F034	1225 R Street - Electric & Mechanical Upgrade	570,000	570,000	_		_	_	_	570,000
F400	Facility Capital State of Good Repair	500,000	500,000	_	_	_	_	_	500,000
1 100	radiny daphar date of dood repair	3,634,321	3,160,871	-		•	-	-	3,160,871
Service V	ohiclos								
B141	Non-Revenue Vehicles	4,726,342	353,298						353,298
G225				-	-	-	-	-	983,552
G225 G239	Non-Revenue Police Vehicle Replacement	3,067,042		-	-	-	-		•
GZJY	Non-Revenue Police Vehicle Replacement	1,480,000				-	-		1,480,000
		9,273,384	2,816,850	<u>-</u>		-	-	-	2,816,850



Capital Improvement Revenues (continued)

				FY 22		Funding	Additions		
ID	Project Name	Previous Approved Capital Budget	Carry Forward	Budget Increases	Federal	State	Local	TBD	Board Authorized Amount
Other									
A007	Easton Development Grade Crossing	50,000	27,941	-	-	-	-	-	27,941
A009	Folsom Streetscape	83,169	19,952	-	-	-	-	-	19,952
A015	Caltrans Brighton Overhead Design Build Support	262,209	179,084	-	-	-	-	-	179,084
A016	Caltrans Route 160 N. Sac. Seismic Retrofit	50,000	44,833	-	-	-	-	-	44,833
A019	Caltrans Camellia City Viaduct Overhead Structures	334,400	180,431	-	-	-	-	-	180,431
A020	Folsom Complete Street Project	45,000	42,040	-	-	-	-	-	42,040
B168	SacRT Forward (Implement Route Optimization)	885,000	112,678	-	-	-	-	-	112,678
G237	Caltrans Across the Top System Modifications	360,135	36,060	-	-	-	-	-	36,060
M002	University/65th Street Transit Center Relocation	532,647	145,009	-	-	-	-	-	145,009
M004	OPERATING Revenue Bond, Series 2012 Payment	20,700,418	644,469	2,424,475	-	-	2,424,475	-	3,068,944
M008	Transit Action (Long-Range) Plan Update	200,000	200,000	26,000	-		26,000	-	226,000
M011	Cemo Circle Environmental	861,000	54,257	-	-	-	-	-	54,257
M015	Capital Region High Capacity Bus Corridor Study	300,000	35,291	-	=	_	=	-	35,291
M017	Network Integration Planning Project	242,000	226,654	-	=	_	=	-	226,654
Q055	FY18 Section 5307 El Dorado Transit Urban Bus Replacemer	196,253	196,253	-	=	_	=	-	196,253
Q060	City of Folsom Preventive Maintenance	160,575	160,575	-	-	_	-	_	160,575
Q061	Yolobus Causeway Connection Ops	1,500,000	1,500,000	-	-	_	-	_	1,500,000
Q062	FY 20 5307/5339 El Dorado Transit Prev Maint	339,296	339,296	-	-	_	-	_	339,296
Q063	El Dorado Transit COVID 19-Related Activities	950,866	950,866	-	-	_	-	_	950,866
Q064	Paratransit, Inc. COVID-19 Related Activities	4,000,000	2,000,001	-	_	-	_	_	2,000,001
T043	Emergency Drills	65,430	27,681	-	_	-	_	_	27,681
T056	Emergency Preparedness Exercises Project	67,199	12,839	-	_	_	_	_	12,839
T057	Anti-Terrorism Directed Surge Patrols	70,823	13,584	-	_	-	_	_	13,584
	-	32,256,420	7,149,792	2,450,475	-	•	2,450,475	-	9,600,267
	Total for all Project Types	1,671,147,798	1,177,616,557	58,292,166	4,809,000	-	2,475,475	51,007,691	1,235,908,723



Capital Funding Allocations

					Funding All	location		
		FY 21 TBD	Funds Available	FY22 Federal	FY22 State	FY22 Local	FY 22 TBD	Board Authorized
ID	Project Name			reactar	Otate	Loodi		Amount
Guide	•							
404	Green Line to the River District (GL-1)	-	187,703	-	-	-	-	187,703
410	South Sacramento Corridor Phase 2 LR Extension	-	6,451,171	-	-	-	-	6,451,171
F019	Instrument House and Signal Case Wraps	-	3	-	-	-	-	3
G238	Biennial Bridge Inspections / Repairs	-	12,251	-	-	-	-	12,251
M019	Arcade Creek Bridge Environmental Clearance	110,000	-	-	-	-	110,000	110,000
R010	Light Rail Crossing Enhancements	926,960	334,936	-	500,000	-	426,960	1,261,896
R322	Green Line Draft EIS / EIR	-	130,837	-	-	-	-	130,837
R328	Green Line Final EIS/EIR	1,400,000	-	-	-	-	1,400,000	1,400,000
R344	Enhanced Employee Protection Warning System	-	2,622	-	-	-	-	2,622
R350	TPSS A1 / A055 RC Relocation	-	5	-	-	-	-	5
R359	LR Modern. 15 Min. Service to Folsom (Side Track)	56,458,705	10,049,972	-	-	-	56,458,705	66,508,677
R364	Bidwell Instrument House Replacement	-	467,115	-	-	-	-	467,115
R374	TPSS A1 Negative Return Cable Replacement	184,390	-	-	-	-	184,390	184,390
R400	Light Rail State of Good Repair Maintenance	500,000	-	-	-	-	500,000	500,000
S030	Downtown/Riverfront Streetcar Project	106,903,714	81,764,413	-	-	-	106,903,714	188,668,127
T052	Track Warrant Controlled Access System	-	78,758	-	-	-		78,758
		166,483,769	99,479,785	-	500,000	•	165,983,769	265,963,554
Rever	nue Vehicles							
651	Siemens Light Rail Vehicle Mid-Life Overhaul	260,011	469,765	_	-	_	260,011	729,776
B100	Existing Bus Fleet Replacement (2020 - 2035)	21,629,000	-	_	_	_	21,629,000	21,629,000
B142	Neighborhood Ride Vehicle Replacements		17,792	_	-	_		17,792
B155	Microtransit: 6 Zero Emission Vehicles & Chargers	615,000	2,295	_	_	_	615,000	617,295
B159	Microtransit: 20 Zero Emission Vehicles & Chargers	5,519,200	-,	_	_	_	5,519,200	5,519,200
B164	Airport Service Expansion ZEB Buses (10-40')	6,696,135	3,179,435	_	_	_	6,696,135	9,875,570
B170	CNG Tank Replacements - 2006 Orion Buses	-	370,000	_	-	_	-	370,000
B173	40' CNG Buse Replacements (91)	63,500,000	-	15,291,697	8,508,294	_	39,700,009	63,500,000
B178	Folsom Cutaway Bus Replacement	-	1,354,762	-	-	_	-	1,354,762
P009	Paratransit Vehicle Replacement (approx. 40+)	_	35,256	_	_	_	_	35,256
P012	Cutaway Vehicle Ride Improvement	925,000	-	_	_	_	925,000	925,000
P013	SacRT GO Vehicle Replacement	2,600,000	_	_	_	_	2,600,000	2,600,000
P014	SmaRT Ride Vehicle Replacement	1,525,000	_	_	_	_	1,525,000	1,525,000
R001	CAF/Siemens LR Vehicle Painting/Exterior Work	1,323,000	479,071			_	1,020,000	479,071
R085	UTDC Light Rail Vehicle Retrofit - 14 vehicles	_	(449)	_	-	_	_	(449)
R100	Replacement Light Rail Vehicles (18)	235,736,851	(443)	25,000,000	51,954,078	-	158,782,773	235,736,851
R115	Replacement New Low-Floor LRVs (13)	233,730,031	- 55,217,444	23,000,000	J 1,3J4,U10 -	-	130,102,113	55,217,444
R125	CAF Fleet Mid-Life Component Overhaul	106,230,277	JJ,Z 11, 444	-	-	-	106,230,277	106,230,277
R366	·	100,230,277	20 010 252	-	-	-	100,230,277	30,919,253
R368	Light Rail Vehicles: Gold Line 15 Min. Service (7 Exp.)	46 E00 000	30,919,253	-	-	-	46,500,000	46,500,000
K308	LR Vehicles: Green Line 15 Min SVS to T9 (7 Exp.)	46,500,000	02 044 624	40 204 607	- 60 462 272	-		
		491,736,474	92,044,624	40,291,697	60,462,372	•	390,982,405	583,781,098



Capital Funding Allocations (continued)

					Funding All	ocation		
ID	Ducinet Name	FY 21 TBD	Funds Available	FY22 Federal	FY22 State	FY22 Local	FY 22 TBD	Board Authorized
ID Maint	Project Name enance Building							Amount
715	Bus Maintenance Facility 2 (Phase 1 & 2)	_	1,096,418	_	_	_	_	1,096,418
B144	BMF1 CNG Fueling Facility Upgrades	902,977	2,960,237	-	_	-	902,977	3,863,214
B151	Above Ground Gas Tank	2,000,000	-	-	_	-	2,000,000	2,000,000
B153	BMF1 Ground Well Monitoring	-	21,366	-	-	-	-	21,366
B165	Electric Bus Charging Infrastructure	4,787,897	2,077,704	-	-	-	7,167,897	9,245,601
B180	BMF 1 In-Ground Lift Replacement	699,734	172,420	-	699,374	-	360	872,154
B400	Bus System Capital Improv. State of Good Repair	500,000	-	-	-	-	500,000	500,000
F033	Cutaway and Non-Revenue Fuel Station	805,000	-	-	-	-	805,000	805,000
F035	South Area BMF	70,725,000	-	-	-	-	70,725,000	70,725,000
R324	Light Rail Portable Jacking System	-	52,596	-	-	-	-	52,596
R343	Whiting In-Floor Hoist Inspection and Repair	-	152,653	-	-	-	-	152,653
R362	Light Rail Wheel Truing Machine Procurement	3,400,000	-	-	1,150,000	-	2,250,000	3,400,000
R363	Tamper Refurbishment	-	89,822	-	-	-	-	89,822
R371	Y1 Substation Installation	2,760,000	-	-	-	-	2,760,000	2,760,000
R373	Material Storage System	655,000	<u> </u>	-	-	-	655,000	655,000
		87,235,608	6,623,215	-	1,849,374	•	87,766,234	96,238,823
Passe	enger Stations							
	Fulton Avenue Bus Shelters / Bus Stops	-	14,158	-	_	-	-	14,158
B150	Watt I-80 Transit Center Improvements	9,841,168	357,869	-	7,936,459	_	2,409,000	10,703,328
B171	Citrus Heights Bus Stop Improvements	200,000	-	-	-	-	200,000	200,000
B172	Folsom Bus Stop Improvements	200,000	-	-	-	_	200,000	200,000
B179	Bus Stop Improvements	1,236,415	224,751	-	-	_	1,236,415	1,461,166
M018		225,000	-	-	225,000	25,000	-	250,000
R055	Dos Rios Light Rail Station Design	(100,396)	17,716,810		-	-	6,012,004	23,728,814
R135	Horn Light Rail Station	5,268,142	31,405	-	-	-	5,268,142	5,299,547
R314	Light Rail Station Low Floor Vehicle Conversion	73,203,167	12,037,361	5,000,000	4,393,494	-	63,809,673	85,240,528
R327	Sacramento Valley Station Loop Design/Construct.	87,054,000	218,368	-	591,187	-	133,282,813	134,092,368
R347	Watt I-80 Elevator Replacement	-	526,612	-	-	-	-	526,612
		177,127,496	31,127,335	5,000,000	13,146,140	25,000	212,418,047	261,716,522
Fare (Collection							
R354		-	1,637,378	_	-	-	_	1,637,378
T041	Upgrade for Connect Card	-	35,000	-	-	_	-	35,000
T046	Connect Card Implementation-Consultant (Part 2)	-	20,836	_	_	_	-	20,836
T053	Connect Card Initial Project Launch	-	-	-	-	-	-	-
T059	Farebox-FVM-Zip Pass Integration	3,434	646,366	-	-	-	3,434	649,800
T067	Connect Card Version 2.0	7,500,000	-	-	-	-	7,500,000	7,500,000
		7,503,434	2,339,580	-	-	-	7,503,434	9,843,014



Capital Funding Allocations (continued)

				Funding All	ocation		
ID Project Name	FY 21 TBD	Funds Available	FY22 Federal	FY22 State	FY22 Local	FY 22 TBD	Board Authorized Amount
Com/IT Systems							Aillouilt
964 Trapeze Implementation (TEAMS)	-	142	_	_	_	_	142
B147 Bus Maintenance Management Software Program	_	392,961	_	_	_	_	392,961
B169 Microtransit Scheduling Software	_	54,538	_	_	_	_	54,538
B174 Disruption Manager Software	214,866	-	-	_	_	214,866	214,866
B175 Intelligent Vehicle Network Upgrade (IVN3 to IVN5)	-	652,630	-	_	-	-	652,630
B176 Drive Cam	-	454,590	-	_	-	-	454,590
B177 Trapeze OPS Web	_	251,000	-	_	_	-	251,000
M009 Radio Communications System Upgrade	-	36,772	-	_	-	-	36,772
P011 Paratransit Service Start Up	-	154,618	-	_	-	-	154,618
R355 Automatic Passenger Counters for LRT	-	43,556	-	_	-	-	43,556
R357 Dynamic Message Signs (NEC/Blue Line)	-	-	-	_	-	-	· -
T018 Building Access Upgrades	-	2,545	-	_	-	-	2,545
T022 Handheld Smart Card Reader	-	8,985	-	_	-	-	8,985
T025 Surveillance and Security Facilities Enhancements	-	327	-	_	_	-	327
T062 Data Center UPS Runtime Increase	150,000	158,588	-	_	-	150,000	308,588
T066 Historic Folsom Camera Enhancements	46,969	41,638	-	46,969	_	, -	88,607
T068 Palo Alto Core Firewall Replacement	123,000	-	-	-	-	123,000	123,000
·	534,835	2,252,890	•	46,969		487,866	2,787,725
Admin Building							
F020 HVAC Replacements - Admin & Maint Buildings	-	72,533	-	-	-	-	72,533
F021 Facilities Maintenance & Improvements	361,617	143,838	-	-	-	361,617	505,455
F028 Administrative Equipment Optimization	700,000	-	-	-	-	700,000	700,000
F030 Admin Building Lobby Remodel	-	149,398	-	-	-	-	149,398
F031 R Street Operation & Security Build Out	121,200	542,285	-	-	-	121,200	663,485
F034 1225 R Street - Electric & Mechanical Upgrade	570,000	-		560,018	-	9,982	570,000
F400 Facility Capital State of Good Repair	500,000	-	-	-	-	500,000	500,000
	2,252,817	908,054	•	560,018	•	1,692,799	3,160,871
Service Vehicles							
B141 Non-Revenue Vehicles	-	353,298	-	-	-	-	353,298
G225 Non-Revenue Police Vehicle Replacement	940,000	43,552	-	652,000	288,000	-	983,552
G239 Non-Revenue Police Vehicle Replacement	1,480,000	-	-	-	-	1,480,000	1,480,000
	2,420,000	396,850	-	652,000	288,000	1,480,000	2,816,850



Capital Funding Allocations (continued)

					Funding All	ocation		
ID	Decised Name	FY 21 TBD	Funds Available	FY22 Federal	FY22 State	FY22 Local	FY 22 TBD	Board Authorized
ID	Project Name							Amount
Other			07.044					07.044
A007	Easton Development Grade Crossing	-	27,941	-	-	-	-	27,941
A009	Folsom Streetscape	-	19,952	-	-	-	-	19,952
A015	Caltrans Brighton Overhead Design Build Support	-	179,084	-	-	-	-	179,084
A016	Caltrans Route 160 N. Sac. Seismic Retrofit	-	44,833	-	-	-	-	44,833
A019	Caltrans Camellia City Viaduct Overhead Structures	-	180,431	-	-	-	-	180,431
A020	Folsom Complete Street Project	-	42,040	-	-	-	-	42,040
B168	SacRT Forward (Implement Route Optimization)	-	112,678	-	-	-	-	112,678
G237	Caltrans Across the Top System Modifications	-	36,060	-	-	-	-	36,060
M002	University/65th Street Transit Center Relocation	145,000	9	-	-	-	145,000	145,009
M004	OPERATING Revenue Bond, Series 2012 Payment	-	644,469	-	-	2,424,475	-	3,068,944
M008	Transit Action (Long-Range) Plan Update	200,000	-	-	-	26,000	200,000	226,000
M011	Cemo Circle Environmental	-	54,257	-	-	-	-	54,257
M015	Capital Region High Capacity Bus Corridor Study	-	35,291	-	-	-	-	35,291
M017	Network Integration Planning Project	-	226,654	-	-	-	-	226,654
Q055	FY18 Section 5307 El Dorado Transit Urban Bus Replace	-	196,253	-	-	-	-	196,253
Q060	City of Folsom Preventive Maintenance	-	160,575	-	-	-	-	160,575
Q061	Yolobus Causeway Connection Ops	-	1,500,000	-	-	-	-	1,500,000
Q062	FY 20 5307/5339 El Dorado Transit Prev Maint	-	339,296	-	-	-	-	339,296
Q063	El Dorado Transit COVID 19-Related Activities	-	950,866	-	-	-	-	950,866
Q064	Paratransit, Inc. COVID-19 Related Activities	-	2,000,001	-	-	-	-	2,000,001
T043	Emergency Drills	-	27,681	-	_	-	-	27,681
T056	Emergency Preparedness Exercises Project	-	12,839	-	-	-	-	12,839
T057	Anti-Terrorism Directed Surge Patrols	-	13,584	-	-	-	-	13,584
		345,000	6,804,792			2,450,475	345,000	9,600,267
	Total for all Project Types	935,639,433	241,977,124	45,291,697	77,216,873	2,763,475	868,659,554	1,235,908,723



Capital Project Funding Addition Descriptions

Maintenance Building

B165 Electric Bus Charging Infrastructure – Construct 4000 AMP, 480V electrical service and 120/208 Volt distribution system, powering fifteen to thirty-five 150kw/480V chargers.

Passenger Stations

B150 Watt/I-80 On-Site Transit Center Improvements – Construct and improve bicycle, pedestrian, and bus access from the Watt Ave Station Plaza to the Watt/I-80 Light Rail Station.

M018 Bus Stop Improvement Plan – SacRT, in partnership with Walk Sacramento, will identify and prioritize bus stop improvement projects, and generate a capital improvement plan to address bus stop improvements throughout SacRT bus system.

R055 Dos Rios Light Rail Station Design – Construct a new light rail station in the conjunction with the new Mirasole Village housing Development located in the Rivers District just North of downtown Sacramento and east of the Rail Yard Project.

R327 Sac Valley Station Loop Design/Contruct. – Sacramento Valley Station Loop Design/Construction –Design and construct 1.55 miles of new light rail track from the Sacramento Valley Station (SVS) to North B Street and construct two light rail stations. The project will include double-tracking on 7th Street which will enable 15 minute service on the GreenLine between downtown/SVS and Township 9 station, which can currently only accommodate 30 minute service. This budget amount is the escalated cost estimate that was included in SacRT's 2020 Transit and Intercity Rail Capital Program (TIRCP) application for the SVS Loop project.

Other

M008 Transit Action (Long-Range) Plan Update – Hire consultants to update SacRT's 2009 Transit Action (Long Range) Plan.

M004 OPERATING Revenue Bond Series 2012 Payment – Annual payment for Revenue Bond issuance from FY 2013 to FY 2042.

			Budget	Budget													
PER	ATING COSTS & REVENUES	3															
lotes		Units	FY 2021	FY 2022	FY 2023	FY 2024	FY 2025	FY 2026	FY 2027	FY 2028	FY 2029	FY 2030	FY 2031	FY 2032	FY 2033	FY 2034	FY 203
1.	Service Cost Factors																
1.	-																
	Standard Bus	•	454.40	450.70	400.70	407.04	470.07	470.40	400.00	400.00	404.44	000.00	000.00	040.00	040.40	000.07	000 (
	Cost/Vehicle Hour CBS Fixed	\$	151.12	159.70	163.72	167.84	172.07	176.40	182.22	188.23	194.44	200.86	206.89	213.09	219.49	226.07	232.8
	-	Φ.	172.56	240.00	255.00	004.40	200.00	074.04	202.00	202.25	202.02	242.00	200.04	224.00	244.04	252.40	200
	Cost/Vehicle Hour SmaRT Ride	\$	172.56	248.80	255.06	261.48	268.06	274.81	283.88	293.25	302.92	312.92	322.31	331.98	341.94	352.19	362.7
	Cost/Vehicle Hour	\$	160.41	165.93	170.11	174.39	178.78	183.28	189.33	195.58	202.03	208.70	214.96	221.41	228.05	234.89	241.9
	SacRT Go (Paratransit)	Ą	160.41	105.93	170.11	174.39	1/0./0	103.20	109.33	195.56	202.03	200.70	214.90	221.41	220.03	234.09	241.8
	Cost/Vehicle Hour	\$	199.47	243.34	249.47	255.75	262.18	268.78	277.65	286.82	296.28	306.06	315.24	324.70	334.44	344.47	354.8
	Light Rail	Ą	199.47	243.34	249.47	255.75	202.10	200.70	211.00	200.02	290.20	300.00	313.24	324.70	334.44	344.47	334.0
	Cost/Vehicle Hour	\$	319.61	357.06	366.04	375.26	384.70	394.39	407.40	420.85	434.74	449.08	462.55	476.43	490.72	505.45	520.6
	Cost verilore Flour	Ψ	010.01	001.00	000.04	010.20	004.70	004.00	407.40	420.00	404.74	440.00	402.00	470.40	400.72	000.40	020.0
2	Total Operating Costs																
	Standard Bus	\$000's	\$81,535	\$100,252	\$103,804	\$107,481	\$111,288	\$115,231	\$120,224	\$125,433	\$130,868	\$136,539	\$142,041	\$147,765	\$153,720	\$159,915	\$166,36
	CBS Fixed	\$000's	\$4,761	\$4,400	\$4,556	\$4,717	\$4,885	\$5,058	\$5,277	\$5,505	\$5,744	\$5,993	\$6,234	\$6,486	\$6,747	\$7,019	\$7,30
	SmaRT Ride	\$000's	\$10,547	\$9,325	\$9,655	\$9,997	\$10,352	\$10,718	\$11,183	\$11,667	\$12,173	\$12,700	\$13,212	\$13,745	\$14,298	\$14,875	\$15,47
	SacRT Go (Paratransit)	\$000's	\$21,766	\$21,708	\$22,477	\$23,273	\$24,097	\$24,951	\$26,032	\$27,160	\$28,337	\$29,565	\$30,756	\$31,996	\$33,285	\$34,627	\$36,02
	Light Rail (vehicle hours)	\$000's	\$73,386	\$78,602	81,386	84,269	87,255	90,345	94,260	98,344	102,606	107,052	111,366	115,854	120,523	125,380	130,43
	Elk Grove Contract	\$000's	\$8,333	\$0	0	0	0	0	0	0	0	0	0	0	0	0	
			\$200,327	\$214,287	\$221,878	\$229,738	\$237,877	\$246,303	\$256,976	\$268,110	\$279,728	\$291,848	\$303,610	\$315,845	\$328,574	\$341,815	\$355,59
	Average Fare (per passenger)																
	Fixed Route	\$	\$0.959	\$1.140	\$1.140	\$1.140	\$1.140	\$1.140	\$1.140	\$1,140	\$1,140	\$1.140	\$1.140	\$1.140	\$1.140	\$1.140	\$1.14
	Paratransit	\$	\$4.070	\$3.745	\$3.745	\$3.745	\$3.745	\$3.745	\$3.745	\$3.745	\$3.745	\$3.745	\$3.745	\$3.745	\$3.745	\$3.745	\$3.74
	Fare Revenues																
	Fixed Route	\$000's	\$11,327	\$10,997	\$11,300	\$11,612	\$11,932	\$12,261	\$12,599	\$12,946	\$13,303	\$13,669	\$13,944	\$14,224	\$14,510	\$14,802	\$15,09
	Paratransit	\$000's	\$850	\$850	\$873	\$898	\$922	\$948	\$974	\$1,001	\$1,028	\$1,057	\$1,078	\$1,099	\$1,122	\$1,144	\$1,16
			\$12,177	\$11,847	\$12,174	\$12,509	\$12,854	\$13,208	\$13,572	\$13,946	\$14,331	\$14,726	\$15,022	\$15,324	\$15,632	\$15,946	\$16,26

SACRAMENTO REGIONAL TRANSIT FINANCIAL FORECASTING MODEL

FFM update for the 7/1/2021

(all units in \$000's) Adopted Adopted
OPERATING STATEMENT Budget Budget

Notes		Units	FY 2021	FY 2022	FY 2023	FY 2024	FY 2025	FY 2026	FY 2027	FY 2028	FY 2029	FY 2030	FY 2031	FY 2032	FY 2033	FY 2034	FY 2035
	Beginning	\$000's	\$ -	\$ -	\$ -	\$ -	\$ -	\$ -	\$ -	\$ -	\$ -	\$ -	\$ -	\$ -	\$ -	\$ -	\$ -
	Revenue A	vailable fo	r Operation	<u>18</u>													
	State and L																
1.	Measure	\$000's	\$26,973	\$51,636	\$54,115	\$56,712	\$59,434	\$62,287	\$65,464	\$68,802	\$72,311	\$75,999	\$79,875	\$83,949	\$88,230	\$92,730	\$97,459
	Supplem	\$000's					\$7,500	\$7,000	\$6,000	\$5,000	\$5,000	\$5,000	\$5,000	\$5,000	\$5,000	\$5,000	\$5,000
2.	Measure		2,975	5,040	5,985												
		A SacRT G	· · ·	\$4,447	\$4,660	\$4,884	\$5,119	\$5,364	\$5,638	\$5,925	\$6,228	\$6,545	\$6,879	\$7,230	\$7,599	\$7,986	\$8,393
	TDA - LT		32,532	60,528	63,434	66,479	69,670	73,014	76,737	80,651	84,764	89,087	93,631	98,406	103,425	108,699	114,243
	STA oper	•	9,812	102	105	11,500	14,845	17,290	17,809	18,343	18,894	19,838	20,830	21,872	22,965	24,114	25,319
	Fares	\$000's	12,177	11,847	12,174	12,509	12,854	13,208	13,572	13,946	14,331	14,726	15,022	15,324	15,632	15,946	16,266
3.	Contract	\$000's	6,380	600	629	659	691	724	761	799	840	883	928	975	1,025	1,078	1,132
4.	Service I	\$000's	1.833	0.040	2 000	2 000	2 500	2.500	2 000	2 000	2 000	2.075	2.452	2 224	2 244	2 204	2.470
	Cap & Ti	\$000's \$000's	1,833	2,342	3,000	3,000	3,500	3,500	3,000	3,000	3,000	3,075	3,152	3,231	3,311	3,394	3,479
	COPs pa	\$000 s \$000's	(3,434)	0	0	(4 542)	(1,543)	(4 542)	(1,543)	(1,543)	(2.422)	(2.425)	(2.425)	(2.424)	(2.420)	(2.422)	(2.427)
	Federal	\$000 S	(3,434)	U	U	(1,543)	(1,543)	(1,543)	(1,543)	(1,543)	(3,433)	(3,435)	(3,435)	(3,431)	(3,429)	(3,433)	(3,427)
	CARES	\$000's	68,000	31,139	6,508	0	0	0	0	0	0	0	0	0	0	0	0
		ARP/Other		37,855	64,000	31,000	20,000	20,304	21,319	22,385	23,504	24,680	25,914	27,209	28,570	29,998	31,498
	Sect. 53	\$000's	21,753	1,395	04,000	24,000	24,365	24,735	25,972	27,270	28,634	30,066	31,569	33,147	34,805	36,545	38,372
	Sect. 533	\$000's	12,221	0		14,000	14,210	14,423	15,144	15,902	16,697	17,531	18,408	19,328	20,295	21,310	22,375
	Sect. 530	\$000's	1,107	1,107	1,123	1,140	1,158	1,175	1,234	1,296	1,361	1,429	1,500	1,575	1,654	1,737	1,823
	CMAQ	\$000's	710	710	721	0	0	0	0	0	0	0	0	0	0	0	0
	Other	,															
8	Advertisi	\$000's	1,040	800	820	883	905	927	998	1,023	1,048	1,128	1,214	1,307	1,407	1,514	1,629
	Investme	\$000's	320	200	206	212	219	225	232	239	246	253	261	269	277	285	294
9	Real Est	\$000's	495	340	349	357	366	375	385	394	404	414	425	435	446	457	469
	Miscellar	\$000's	811	1,900	1,948	1,996	2,046	2,097	2,150	2,203	2,259	2,315	2,373	2,432	2,493	2,555	2,619
	ECOS		600	650	666	683	700										
	Low Carl	\$000's	1,610	1,650	1,733	1,819	1,910	2,006	2,106	2,211	2,322						
	Park-and	\$000's	0	0	0	0	0	0	0	0	0	0	0	0	0	0	0
	Total Rev	enue Avail	\$200,328	\$214,287	\$222,173	\$230,291	\$237,947	\$247,112	\$256,977	\$267,848	\$278,409	\$289,535	\$303,545	\$318,258	\$333,704	\$349,914	\$366,945
	Operating	Expenses															
	Standard	\$000's	\$81,535	\$100,252	\$103,804	\$107,481	\$111,288	\$115,231	\$120,224	\$125,433	\$130,868	\$136,539	\$142,041	\$147,765	\$153,720	\$159,915	\$166,360
	CBS Fixe	\$000's	\$4,761	\$4,400	\$4,556	\$4,717	\$4,885	\$5,058	\$5,277	\$5,505	\$5,744	\$5,993	\$6,234	\$6,486	\$6,747	\$7,019	\$7,302
	SmaRT	\$000's	\$10,547	\$9,325	\$9,655	\$9,997	\$10,352	\$10,718	\$11,183	\$11,667	\$12,173	\$12,700	\$13,212	\$13,745	\$14,298	\$14,875	\$15,474
	SacRT (\$000's	\$21,766	\$21,708	\$22,477	\$23,273	\$24,097	\$24,951	\$26,032	\$27,160	\$28,337	\$29,565	\$30,756	\$31,996	\$33,285	\$34,627	\$36,022
	Elk Grov	\$000's	\$8,333	\$0	\$0	\$0	\$0	\$0	\$0	\$0	\$0	\$0	\$0	\$0	\$0	\$0	\$0
6.	Light Rai	\$000's	\$73,386	\$78,602	\$81,386	\$84,269	\$87,255	\$90,345	\$94,260	\$98,344	\$102,606	\$107,052	\$111,366	\$115,854	\$120,523	\$125,380	\$130,433

	Total Oper	\$000's	\$200,327	\$214,287	\$221,878	\$229,738	\$237,877	\$246,303	\$256,976	\$268,110	\$279,728	\$291,848	\$303,610	\$315,845	\$328,574	\$341,815	\$355,590
	Annual Op	\$000's	\$0	\$0	\$295	\$552	\$70	\$809	\$2	(\$262)	(\$1,318)	(\$2,313)	(\$64)	\$2,413	\$5,130	\$8,099	\$11,354
	Cash Bala	\$000's	0	0	295	552	70	809	2	(262)	(1,318)	(2,313)	(64)	2,413	5,130	8,099	11,354
	Transfei	\$000's	0	0	0	0	0	0	2	0	0	0	0	2,413	5,130	8,099	11,354
	Transf to	Capital -	0	0	0	0	0	0	2	2	2	2	2	2,414	7,545	15,643	26,998
	Reserve	\$000's	0	0	295	552	70	809	0	0	0	0	0	0	0	0	0
	Reserve	\$000's	0	0	295	848	918	1,727	1,727	1,727	1,727	1,727	1,727	1,727	1,727	1,727	1,727
7.	Ending Ca	\$000's	\$ -	\$ -	\$ -	\$ -	\$ -	\$ -	\$ -	\$ -	\$ -	\$ -	\$ -	\$ -	\$ -	\$ -	\$ -

1.5-month reserve re: \$ 25,041 \$ 26,786 \$ 27,735 \$ 28,717 \$ 29,735 \$ 30,788 \$ 32,122 \$ 33,514 \$ 34,966 \$ 36,481 \$ 37,951 \$ 39,481 \$ 41,072 \$ 42,727 \$ 44,449

SACRAMENTO REGIONAL TRANSIT FINANCIAL FORECASTING MODEL

Adopted	Adopted
Rudget	Rudget

OLIVIOL.	AND RIDERS	SHIP	Budget	Budget													
Notes		Units	FY 2021	FY 2022	FY 2023	FY 2024	FY 2025	FY 2026	FY 2027	FY 2028	FY 2029	FY 2030	FY 2031	FY 2032	FY 2033	FY 2034	FY 2035
	Transit Serv	rice Revenu	Je Vehicle H	lours													
1.	Standard	000's	539.55	627.75	634.03	640.37	646.77	653.24	659.77	666.37	673.03	679.76	686.56	693.43	700.36	707.37	714.44
	CBS Fixe	000's	27.59	17.69	17.86	18.04	18.22	18.40	18.59	18.77	18.96	19.15	19.34	19.54	19.73	19.93	20.13
2.	SmaRT R	000's	65.75	56.20	56.76	57.33	57.90	58.48	59.06	59.66	60.25	60.85	61.46	62.08	62.70	63.33	63.96
	SacRT Go	000's	109.12	89.21	90.10	91.00	91.91	92.83	93.76	94.70	95.64	96.60	97.56	98.54	99.53	100.52	101.53
	Light Rai	000's	229.61	220.14	222.34	224.56	226.81	229.08	231.37	233.68	236.02	238.38	240.76	243.17	245.60	248.06	250.54
	Transit Serv	rice Revenu	 ue Vehicle N	⁄lilies													
	Standard	000's	6,075.79	7,339	7,412	7,486	7,561	7,637	7,713	7,790	7,868	7,947	8,026	8,107	8,188	8,270	8,352
	CBS Fixe	000's	324.44	250	253	255	258	260	263	266	268	271	274	276	279	282	285
	SmaRT R	000's	690.38	539	545	550	556	561	567	573	578	584	590	596	602	608	614
	SacRT Go	000's	1,418.53	1,395	1,409	1,423	1,438	1,452	1,467	1,481	1,496	1,511	1,526	1,541	1,557	1,572	1,588
	Light Rai	000's	4,072.06	3,914	3,953	3,993	4,033	4,073	4,114	4,155	4,197	4,238	4,281	4,324	4,367	4,411	4,455
3.	Passengers	per Reven	ue Vehicle	<u>Hour</u>													
	Standard	Bus	9.61	7.68	7.76	7.84	7.92	8.00	8.08	8.16	8.24	8.32	8.40	8.49	8.57	8.66	8.75
	CBS Fixed		4.19	4.77	4.81	4.86	4.91	4.96	5.01	5.06	5.11	5.16	5.21	5.26	5.32	5.37	5.42
	SmaRT Ric		2.75	2.81	2.84	2.87	2.90	2.93	2.96	2.98	3.01	3.04	3.08	_	3.14	3.17	3.20
		(Paratrans	1.91	2.53	2.55	2.58	2.60	2.63	2.65	2.68	2.71	2.73	2.76	_	2.82	2.85	2.87
	Light Rail	(vehicle m	27.56	20.51	20.71	20.92	21.13	21.34	21.55	21.77	21.98	22.20	22.43	22.65	22.88	23.11	23.34
	Unlinked Pa	ıssenger Tr	ips (annual	ridership)													
	Standard	000's	5,188	4,824	4,921	5,020	5,121	5,224	5,329	5,436	5,545	5,657	5,770	5,886	6,005	6,125	6,248
	CBS Fixe	000's	116	84	86	88	89	91	93	95	97	99	101	103	105	107	109
	SmaRT R	000's	181	158	161	164	168	171	175	178	182	185	189	193	197	201	205
	SacRT Go	000's	209	225	230	234	239	244	249	254	259	264	269	275	280	286	292
	Light Rai	000's	6,328	4,514	4,605	4,697	4,792	4,888	4,986	5,086	5,189	5,293	5,399				5,847
NOTES:	Total Fixed	Route	12,021	9,806	10,003	10,204	10,409	10,618	10,831	11,049	11,271	11,498	11,729	11,965	12,205	12,451	12,701

NOTES:

- 1. Buses 30' to 40' in length.
- 2. Small buses similar to "paratransit buses" under 30' in length.
- 3. Accounts for changes in real fares using fare price elasticity (shrinkage ratio formula).

Appendix H

Short-Range Transit Plan - Five-Year Service Plan

Fiscal Yr	Route	Description - BUS	Rev Hrs	Rev Miles	Oper Cost	Veh Req	Ridership	Cost/Pgr	Paratr ansit	Freq/Coverage
2022	30	Improve to 15m Frequency M-F	7,620	47,943	\$918,820	2	44,560	\$20.62	No	Frequency
2022	19	Reroute and extend to Auburn & Greenback and improve to 45m weekday headways	3,704	21,708	\$446,648	1	36,190	\$12.34	No	Coverage
2022	Multi	Weekday span – 11, 15, 26, 38, 61, 62, 75, 87, 88	5,652	63,297	\$681,458	0	46,179	\$14.76	Minor	Coverage
2022	Multi	Saturday span - 1, 11, 15, 23, 25, 26, 30, 51, 56, 61, 67, 68, 81, 84, 93	4,094	45,854	\$493,671	0	26,646	\$18.53	Minor	Coverage
2022	Multi	Sun/Hol span - 1, 13, 15, 23, 25, 26, 38, 51, 56, 61, 67, 68, 81, 82, 84, 86, Blue, Gold	3,373	37,781	\$406,756	0	16.659	\$24.42	Minor	Coverage
2022	134	Minor routing changes	0	0	\$0	0	0	\$0	No	n/a
2022	33	Minor routing changes	0	0	\$0	0	0	\$0	No	n/a
2022	2, 11	Restore #2 Riverside, Shorten #11 to Downtown	675	-2,066	\$81,337	-1	19,675	\$4.13	Minor	n/a
2022	n/a	Spare bus(es)	0	0	\$0	0	0	n/a	n/a	n/a
2023	81	15m headways to 65 th Street station	6,096	54,610	\$749,757	2	41,995	\$17.85	No	Frequency
2024	53	Delta Shores – roads constructed 2024	4,686	81,162	\$587,639	1	23,834	\$24.66	Yes	Coverage
2025	33	Eliminate route	-2,917	-24,003	(\$372,806)	-1	0	\$0	No	n/a
2025	30/38	Extend to Railyards/Bercut	3,048	40,542	\$389,580	1	13,853	\$28,12	No	Coverage
2026	87	15m headways M-F	12,192	114,280	\$1,587,720	3	47,631	\$33.33	No	Frequency
2027	1	Extend to Main Ave in Orangevale	10,558	137,254	\$1,273,084	2	37,941	\$33.55	Yes	Coverage
2027	11	Extend to airport	4,907	127,008	\$650,894	2	19,377	\$33.59	Yes	Coverage
2027	30/38	Improve Sat/Sun/Hol headways to 30m on both routes	2,771	33,734	\$367,507	0	8,997	\$40.85	No	Frequency
2027	62	Improve weekday headways from 30 to 15m	9,196	112,618	\$1,219,767	4	30,128	\$40.49	No	Frequency
2027	62	Improve weekend headways from 60 to 30 minutes	2,642	32,265	\$350,403	0	6,094	\$57.50	No	Frequency
2027	Elk Grove	Add Sun/Hol service on E110, E113, E114, E116 (to match Saturdays)	2,207	39,077	\$292,679	0	9,686	\$30.22	Yes	Coverage

Appendix H

Short-Range Transit Plan - Five-Year Service Plan

2027	Elk	Saturday service for all routes at 60m headways,	3,049	54,903	\$404,381	0	16,159	\$25.03	Yes	Coverage
	Grove	6am to 8pm								
2027	Elk	Sun/Hol service for all routes at 60m headways,	3,459	62,294	\$458,817	0	12,496	\$36.72	Yes	Coverage
	Grove	6am to 8pm								
2027	Elk	BRT service on E110 (instead of weekend	7,330	133,057	\$972,245	2	19,307	\$50.36	Yes	Frequency
	Grove	improvements to all routes)								
2027	F10	Weekend service on Folsom Stage Line #10	3,894	45,600	\$516,476	0	3,056	\$168.99	Yes	Coverage
2022	n/a	Spare bus	0	0	\$0	1	0	\$0	No	n/a
Fiscal	Route	Description – LIGHT RAIL	Train	Train	Veh RVH	Veh RVM	Cost	Begin		
					VCII IXVII	V CII IX V IVI		Degiii		
Yr	1100.00		RVH	RVM	Ven Kvii	Ven Kulu	Cost	Degiii		
	Gold	15m peak headways from Sunrise to Historic			0	0	Total	9/2/2023		
Yr		·	RVH	RVM						
Yr		15m peak headways from Sunrise to Historic	RVH	RVM						
Yr 2023	Gold	15m peak headways from Sunrise to Historic Folsom station	RVH 0	RVM 0	0	0	Total	9/2/2023		
Yr 2023 2024	Gold Gold	15m peak headways from Sunrise to Historic Folsom station 3 morning and 3 afternoon peak-hour trippers	RVH 0 Total	RVM 0 Total	0 Total	0 Total	Total \$0	9/2/2023		



	Cost Plan								Funding	Sche	dule
Project	Prior Costs	FY 2022	FY 2023	FY 2024	FY 2025	FY 2026	Post FY26	Total	Tier	Start	Finish
		Lig	<mark>ht Rail Ca</mark>	<mark>pital Proje</mark>	ects						
404 Green Line to the River District (GL-1)	\$49,574,291	\$187,685	\$0	\$0	\$0	\$0	\$0	\$49,761,976	1	04/01/2009	06/30/2022
410 South Sacramento Corridor Phase 2 LR Extension	\$264,266,672	\$5,068,835	\$664,489	\$0	\$0	\$0	\$0	\$269,999,995	1	10/01/2001	12/31/2022
R001 CAF/Siemens LR Vehicle Painting/Exterior Work	\$515,929	\$158,093	\$320,978	\$0	\$0	\$0	\$0	\$995,000	1	03/01/2013	06/30/2023
R055 Dos Rios Light Rail Station Design	\$2,351,778	\$31,579	\$0	\$0	\$0	\$0	\$0	\$2,383,357	1	07/01/2014	06/30/2022
R322 Green Line Draft EIS / EIR	\$4,065,995	\$129,814	\$250,000	\$300,000	\$250,000	\$100,000	\$0	\$5,095,809	1	07/01/2012	10/31/2025
R343 Whiting In-Floor Hoist Inspection and Repair	\$102,164	\$152,652	\$0	\$0	\$0	\$0	\$0	\$254,816	1	10/26/2016	06/30/2022
R347 Watt I-80 Elevator Replacement	\$742,835	\$247,165	\$0	\$0	\$0	\$0	\$0	\$990,000	1	03/27/2018	06/30/2022
R354 Fare Vending Machine (FVM) Enhancements	\$8,948,404	\$163,030	\$0	\$0	\$0	\$0	\$0	\$9,111,435	1	07/15/2017	03/31/2022
R363 Tamper Refurbishment	\$58	\$89,822	\$0	\$0	\$0	\$0	\$0	\$89,880	1	08/01/2019	06/30/2022
R364 Bidwell Instrument House Replacement	\$33,735	\$337,499	\$0	\$0	\$0	\$0	\$0	\$371,234	1	09/01/2019	01/31/2022
R376 Replacement New Low-Floor LRVs NTP 2 (8)	\$0	\$5,200,000	\$25,200,000	\$15,800,000	\$0	\$0	\$0	\$46,200,000	1	09/27/2021	06/30/2024
T052 Track Warrant Controlled Access System	\$116,410	\$78,758	\$0	\$0	\$0	\$0	\$0	\$195,168	1	07/01/2017	03/31/2022
T066 Historic Folsom Camera Enhancements	\$0	\$88,607	\$0	\$0	\$0	\$0	\$0	\$88,607	1	11/01/2020	06/30/2022
F037 Wayside Roof Replacement		\$68,000	\$435,000	\$0	\$0	\$0	\$0	\$503,000	2	01/01/2022	08/30/2022
F038 K Street DWT Replacement	\$0	\$130,000	\$150,000	\$0	\$0	\$0	\$0	\$280,000	2	02/01/2022	07/31/2022
M019 Arcade Creek Bridge Environmental Clearance	\$0	\$55,000	\$55,000	\$0	\$0	\$0	\$0	\$110,000	2	04/01/2022	12/31/2022
R010 Light Rail Crossing Enhancements	\$657,450	\$700,550	\$1,071,000	\$1,071,000	\$0	\$0	\$0	\$3,500,000	2	12/01/2008	06/30/2024
R100 Replacement Light Rail Vehicles (35)	\$0	\$59,000,000	\$64,200,000	\$64,359,594	\$62,000,000	\$0	\$0	\$249,559,594	2	01/01/2024	06/30/2026
R115 Replacement New Low-Floor LRVs (13)	\$20,692,027	\$20,510,000	\$20,509,539	\$14,109,106	\$0	\$0	\$0	\$75,820,672	2	07/01/2019	09/30/2024
R125 CAF Fleet Mid-Life Component Overhaul	\$0	\$0	\$25,480,000	\$25,480,000	\$25,480,000	\$25,480,000	\$25,480,000	\$127,400,000	2	07/01/2022	06/30/2027
R135 Horn Light Rail Station	\$545,583	\$31,417	\$1,078,000	\$4,062,500	\$11,045,500	\$3,875,000	\$0	\$20,638,000	2	07/01/2014	06/30/2026
R327 Sacramento Valley Station Loop Design/Construct.	\$27,632	\$2,350,000	\$3,892,668	\$16,557,200	\$17,726,500	\$6,797,000	\$83,039,000	\$130,390,000	2	09/01/2017	12/31/2030
R328 Green Line Final EIS/EIR	\$0	\$0	\$0	\$0	\$0	\$550,000	\$850,000	\$1,400,000	2	11/01/2025	10/01/2027
R359 LR Modern. 15 Min. Service to Folsom (Side Track)	\$1,647,622	\$8,975,972	\$21,561,571	\$12,391,834	\$12,680,000	\$16,855,000	\$450,000	\$74,562,000	2	08/01/2018	12/31/2026
R362 Light Rail Wheel Truing Machine Procurement	\$0	\$425,000	\$730,881	\$1,700,000	\$1,700,000	\$0	\$0	\$4,555,881	2	07/01/2021	06/30/2025
R366 Light Rail Vehicles: Gold Line 15 Min. Service (7 Exp.)	\$11,204,515	\$11,300,000	\$11,300,000	\$8,277,084	\$0	\$0	\$0	\$42,081,599	2	07/01/2019	12/29/2023
R371 Y1 Substation Installation	\$0	\$0	\$1,490,000	\$1,240,000	\$30,000	\$0	\$0	\$2,760,000	2	07/01/2022	12/31/2024
R372 Roadway Worker Protection System	\$0	\$315,000	\$490,000	\$0	\$0	\$0	\$0	\$805,000	2	01/01/2022	06/30/2023
R373 Material Storage System	\$0	\$430,000	\$225,000	\$0	\$0	\$0	\$0	\$655,000	2	01/01/2022	12/31/2023
R374 TPSS A1 Negative Return Cable Replacement	\$0	\$184,390	\$0	\$0	\$0	\$0	\$0	\$184,390	2	04/01/2021	
R375 Dos Rios Light Rail Station Construction	\$0	\$0	\$8,698,243	\$8,560,000	\$320,000	\$0	\$0	\$17,578,243	2	06/01/2022	12/31/2024
R377 Replacement New Low-Floor LRVs NTP 3 (8)	\$0	\$0	\$0	\$23,750,000	\$23,750,000	\$500,000	\$0	\$48,000,000	2	07/01/2023	12/31/2025
R380 Gold Line Light Rail Station Low Floor Conversion	\$1,123,950	\$7,255,390	\$11,365,660	\$38,100,000	\$1,835,000	\$0	\$0	\$59,680,000	2	02/01/2018	09/30/2024
R381 Blue Line Light Rail Station Low Floor Conversion	\$0	\$0	\$2,200,000	\$12,674,104	\$24,082,500	\$100,000	\$0	\$39,056,604	2	04/01/2022	12/31/2025
R383 Phase 1 Gold Line LR Maintenance Facility Env./PE/ROW		\$550,000	\$3,600,000	\$3,650,000	\$14,700,000	\$0	\$0	\$22,500,000	2	01/01/2022	03/31/2025
R384 LRV Maintenance Shop Upgrades (Engineering)	\$0	\$34,800	\$265,200	\$0	\$0	\$0	\$0	\$300,000	2	01/01/2022	11/30/2022
T071 Mobile Camera Trailers (2)	\$0	\$30,000	\$157,702	\$0	\$0	\$0	\$0	\$187,702	2	04/01/2022	12/31/2022
C2208 Supervisory Control and Data Acquisition (SCADA) System	\$0	\$0	\$500,000	\$9,500,000	\$10,000,000	\$0	\$0	\$20,000,000	3	07/01/2022	06/30/2026



				1	Funding		edule				
Project	Prior Costs	FY 2022	FY 2023	FY 2024	FY 2025	FY 2026	Post FY26	Total	Tier	Start	Finish
		Ligh	nt Rail Ca	<mark>pital Proje</mark>	cts						
C2209 Activate Switch F111 at 18th Street	\$0	\$0	\$0	\$220,000	\$778,000	\$1,025,000	\$27,000	\$2,050,000	3	07/01/2023	12/31/2026
C2210 Light Rail Control Center Upgrade (LRCC)	\$0	\$0	\$0	\$1,100,000	\$2,950,000	\$0	\$2,950,000	\$7,000,000	3	07/01/2024	06/30/2027
C2211 Phase 2 Gold Line LRMF: Construct Track/Install Trailer	\$0	\$0	\$0	\$0	\$1,529,000	\$7,298,000	\$7,298,000	\$16,125,000	3	07/01/2025	06/30/2028
C2212 Phase 3: Gold Line LRMF Full Build-Out	\$0	\$0	\$0	\$0	\$0	\$0	\$139,030,000	\$139,030,000	3	01/01/2028	06/30/2033
C2216 Wayfinding Signage	\$0	\$0	\$60,000	\$60,000	\$0	\$0	\$0	\$120,000	3	07/01/2023	06/30/2025
C2220 Artwork Repair at Light Rail Stations	\$0	\$0	\$0	\$0	\$100,000	\$100,000	\$0	\$200,000	3	07/01/2024	06/30/2026
C2221 Light Rail Station Pedestrian Improvements	\$0	\$0	\$0	\$2,987,500	\$2,987,500	\$2,987,500	\$2,987,500	\$11,950,000	3	07/01/2023	06/30/2027
C2223 Train Technology Refresh	\$0	\$0	\$3,441,372	\$3,441,372	\$3,441,372	\$3,441,370	\$0	\$13,765,486	3	06/01/2022	06/30/2026
C2224 Station Sign Refresh: Replace DMS w/ADA Compliant Signs	\$0	\$0	\$2,000,000	\$3,025,313	\$0	\$0	\$0	\$5,025,313	3	07/01/2022	06/30/2024
C2225 Replace Wheel and Pantograph Detector for Preemption	\$0	\$0	\$0	\$95,300	\$95,300	\$95,400	\$0	\$286,000	3	07/01/2024	06/30/2026
C2226 Replace Station Braille Signs	\$0	\$0	\$500,000	\$0	\$0	\$0	\$0	\$500,000	3	07/01/2023	06/20/2024
C2227 Replace in Floor Hoist w/Hoist Compatible w/S700 Fleet	\$0	\$0	\$0	\$0	\$0	\$4,000,000	\$0	\$4,000,000	3	01/01/2025	06/30/2026
C2228 Wayside Facility Modernization	\$0	\$0	\$0	\$5,000,000	\$5,000,000	\$0	\$0	\$10,000,000	3	07/01/2023	06/30/2026
C2234 Remove Underground Storage Tank at Metro	\$0	\$0	\$27,000	\$148,000	\$0	\$0	\$0	\$175,000	3	07/01/2022	12/31/2023
C2239 65th Street Station Renovation	\$0	\$0	\$0	\$2,500,000	\$0	\$0	\$0	\$2,500,000	3	07/01/2023	06/30/2024
C2240 Roseville Road Station Renovation	\$0	\$0	\$0	\$2,500,000	\$0	\$0	\$0	\$2,500,000	3	07/01/2024	06/30/2025
C2245 LR Operations Control Center Facility Upgrades (OCC)	\$0	\$0	\$0	\$0	\$2,500,000	\$0	\$0	\$2,500,000	3	07/01/2024	06/30/2025
R368 LR Vehicles: Green Line 15 Min SVS to T9 (7 Exp.)	\$0	\$0	\$0	\$0	\$0	\$0	\$50,000,000	\$50,000,000	4	07/01/2026	06/30/2030
C2201 Green Line MOS 2: Township 9 to Arena Boulevard	\$0	\$0	\$0	\$0	\$8,500,000	\$28,500,000	\$623,841,000	\$660,841,000	4	01/01/2025	06/30/2032
C2202 Green Line MOS 3: Arena Blvd. to the Airport	\$0	\$0	\$0	\$0	\$0	\$0	\$930,078,000	\$930,078,000	4	01/01/2032	12/31/2038
C2203 Blue Line Light Rail Extension to Elk Grove	\$0	\$0	\$0	\$0	\$0	\$0	\$690,000,000	\$690,000,000	4	07/01/2025	06/30/2035
C2206 Wayside Signal Reconfiguration Phase 2	\$0	\$0	\$0	\$0	\$0	\$0	\$800,000	\$800,000	4	07/01/2026	06/30/2028
C2207 Metro Facility Rehabilitation	\$0	\$0	\$0	\$0	\$10,400,000	\$14,600,000	\$0	\$25,000,000	4	07/01/2024	06/30/2026
C2217 Replacement New Low-Floor LRVs (CAF: 21)	\$0	\$0	\$0	\$0	\$0	\$0	\$189,122,000	\$189,122,000	4	01/01/2032	12/31/2037
C2242 ACE Train Midtown Station Improvements	\$0	\$0	\$0	\$0	\$0	\$1,500,000	\$2,000,000	\$3,500,000	4	07/01/2025	06/30/2027
C2252 Siemens S700 Mid-Life Overhaul: Assumes 71 LRVs	\$0	\$0	\$0	\$0	\$0	\$0	\$264,200,000	\$264,200,000	4	01/01/2036	06/30/2042
C2253 Light Rail Fleet Technology Refresh	\$0	\$0	\$0	\$0	\$0	\$0	\$35,000,000	\$35,000,000	4	01/01/2029	12/31/2038
C2254 Mid-Life Overhaul for CAF Replacement Vehicles (21)	\$0	\$0	\$0	\$0	\$0	\$0	\$141,100,000	\$141,100,000	4	07/01/2055	12/31/2058
Light Rail Capital Project CIP Total:	\$366,617,051	\$124,279,057	\$211,919,304	\$282,659,907	\$243,880,672	\$117,804,270	\$3,188,252,500	\$4,535,412,761		Quanti	ity: 66
		Stre	etcar Ca _l	oital Proje	cts						
S030 Downtown/Riverfront Streetcar Project	\$11,349,399	\$2,642,369	\$54,350,000	\$54,166,370	\$0	\$0	\$0	\$122,508,137	2	06/01/2017	12/31/2025
Streetcar Capital Project CIP Total:	\$11,349,399	\$2,642,369	\$54,350,000	\$54,166,370	\$0	\$0	\$0	\$122,508,137		Quanti	ity: 1
		Bus Rar	id Transi	t Capital F	rojects						
C2204 BRT Infrastructure	\$0		\$0		\$56,425,000	\$53,025,000	\$448,511,000	\$558,511,000	4	07/01/2023	06/30/2039
C2205 BRT Vehicles	\$0	\$0	\$0		\$0	\$0	\$254,773,000	\$265,773,000	4		06/30/2039
Bus Rapid Transit Capital Project CIP Total:	\$0			\$11,550,000	\$56,425,000			\$824,284,000		Quanti	_



Appendix I

									Funding	Sche	dule
Project	Prior Costs	FY 2022	FY 2023	FY 2024	FY 2025	FY 2026	Post FY26	Total	Tier	Start	Finish
			Bus Capita	al Projects	3						
B170 CNG Tank Replacements - 2006 Orion Buses	\$92,631	\$138,947	\$0	\$0	\$0	\$0	\$0	\$231,578	1	09/08/2019	07/15/2021
B175 Intelligent Vehicle Network Upgrade (IVN3 to IVN5)	\$0	\$326,315	\$326,315	\$0	\$0	\$0	\$0	\$652,630	1	11/30/2020	09/30/2022
B176 Drive Cam	\$0	\$225,000	\$229,590	\$0	\$0	\$0	\$0	\$454,590	1	11/30/2020	12/31/2022
B177 Trapeze OPS Web	\$0	\$100,000	\$151,000	\$0	\$0	\$0	\$0	\$251,000	_ 1	11/30/2020	12/31/2022
B180 BMF 1 In-Ground Lift Replacement	\$0	\$300,000	\$572,154	\$0	\$0	\$0	\$0	\$872,154	1	09/10/2021	12/31/2023
M016 Zero Emission Fleet Conversion Plan	\$15,644	\$226,356	\$0	\$0	\$0	\$0	\$0	\$242,000	1	03/01/2020	02/28/2022
M018 Bus Stop Improvement Plan	\$0	\$50,000	\$200,000	\$0	\$0	\$0	\$0	\$250,000	1	05/26/2021	06/30/2023
715 Bus Maintenance Facility 2 (Phase 1 & 2)	\$24,287,237	\$559,447	\$3,300,000	\$21,875,000	\$22,475,000	\$8,514,174	\$0	\$81,010,858	2	03/01/2002	06/30/2026
B100 Replace 16 CNG Buses (FY22 - FY26)	\$0	\$0	\$0	\$4,630,500	\$5,672,500	\$2,553,000	\$0	\$12,856,000	2	07/01/2022	06/30/2026
B144 BMF1 CNG Fueling Facility Upgrades	\$422,470	\$552,025	\$2,572,506	\$0	\$0	\$0	\$0	\$3,547,001	2	10/01/2016	03/31/2023
B147 Bus Maintenance Management Software Program	\$21,539	\$0	\$392,961	\$0	\$0	\$0	\$0	\$414,500	2	11/30/2016	06/30/2027
B150 Watt I-80 Transit Center Improvements	\$254,571	\$1,118,429	\$1,113,000	\$9,750,000	\$6,600,000	\$0	\$0	\$18,836,000	2	10/01/2019	
B153 BMF1 Ground Well Monitoring	\$138,691	\$14,991	\$0	\$0	\$0	\$0	\$0	\$153,682	2	04/19/2018	
B164 Airport Service Expansion ZEB Buses (10 40')	\$51,387	\$2,868,541	\$3,932,029	\$3,075,000	\$0	\$0	\$0	\$9,926,957	2	10/01/2019	06/30/2024
B165 Electric Bus Charging Infrastructure	\$134,429	\$600,498	\$9,360,000	\$2,200,000	\$20,315,073	\$17,390,000	\$0	\$50,000,000	2	02/06/2019	12/31/2026
B171 Citrus Heights Bus Stop Improvements	\$0	\$0	\$310,000	\$0	\$0	\$0	\$0	\$310,000	2	07/01/2022	12/31/2023
B172 Folsom Bus Stop Improvements	\$0	\$0	\$50,000	\$50,000	\$50,000	\$50,000	\$0	\$200,000	2	07/01/2022	06/30/2022
B173 40' CNG Bus Replacement (69) / Retank (30)	\$0	\$20,030,000	\$31,035,000	\$12,435,000	\$0	\$0	\$0	\$63,500,000	2	10/07/2021	06/30/2024
B174 Disruption Manager Software	\$0	\$0	\$175,000	\$39,866	\$0	\$0	\$0	\$214,866	2	07/01/2022	12/31/2023
B179 Bus Stop Improvements	\$5,991	\$100,985	\$223,000	\$158,000	\$158,000	\$158,000	\$658,813	\$1,462,790	2	01/08/2021	06/30/2024
B181 Operator Barrier Replacement	\$0	\$307,000	\$1,020,000	\$0	\$0	\$0	\$0	\$1,327,000	2	11/01/2021	07/01/2023
F035 South Area Bus Maintenance Facility	\$0	\$500,000	\$11,193,000	\$14,190,000	\$17,242,000	\$27,500,000	\$100,000	\$70,725,000	2	01/01/2022	05/30/2026
T070 ITS Install on Elk Grove Fleet	\$0	\$0	\$750,000	\$750,000	\$0	\$0	\$0	\$1,500,000	2	07/01/2022	06/30/2024
C2214 Bus Maintenance Facility #1 Rehabilitation	\$0	\$0	\$480,000	\$1,010,000	\$1,010,000	\$0	\$0	\$2,500,000	3	07/01/2022	06/30/2025
C2230 Folsom Cut Away Automatic Passenger Counters	\$0	\$0	\$50,000	\$0	\$0	\$0	\$0	\$50,000	3	07/01/2022	06/30/2023
C2235 Remove 10 Wells at BMF1	\$0	\$0	\$0	\$0	\$312,500	\$0	\$0	\$312,500	3	07/01/2024	06/30/2025
C2238 BMF in North Area	\$0	\$25,000	\$37,475,000	\$0	\$0	\$0	\$0	\$37,500,000	3	01/01/2022	06/30/2023
C2241 40' Bus Expansion Vehicles (11)	\$0	\$0	\$0	\$0	\$0	\$0	\$10,197,000	\$10,197,000	3	07/01/2026	12/31/2027
C2243 SVS Bus Facility Improvements	\$0	\$0	\$0	\$0	\$225,000	\$275,000	\$0	\$500,000	3	07/01/2024	06/30/2026
C2244 Railyards Bus Facility Improvements	\$0	\$0	\$0	\$250,000	\$500,000	\$250,000	\$0	\$1,000,000	3	07/01/2023	06/30/2026
C2256 6 Replacement Zero Emission Buses (ZEB: FY22 - FY26)	\$0	\$0	\$0	\$1,870,113	\$3,833,731	\$0	\$0	\$5,703,844	3	01/01/2023	
C2255 69 Replacement CNG Buses (FY26 - FY31)	\$0	\$0	\$0	\$0	\$0	\$0	\$63,119,000	\$63,119,000	4	07/01/2025	06/30/2031
C2257 70 Replacement Zero Emission Buses (ZEB: FY26 - FY31)	\$0	\$0	\$0	\$0	\$0	\$0	\$76,740,000	\$76,740,000	4	07/01/2025	06/30/2031
Bus Capital Project CIP Total:	\$25,424,590	\$28,043,535	\$104,910,555	\$72,283,479	\$78,393,804	\$56,690,174	\$150,814,813	\$516,560,950		Quanti	ty: 33



	Cost Plan							Funding	Sche	edule	
Project	Prior Costs	FY 2022	FY 2023	FY 2024	FY 2025	FY 2026	Post FY26	Total	Tier	Start	Finish
		Demand	Response	e Capital I	Projects						
B169 Microtransit Scheduling Software	\$154,927	\$37,073	\$0	\$0	\$0	\$0	\$0	\$192,000	1	05/06/2019	10/12/2021
B178 Folsom Cutaway Bus Replacement (8)	\$1,151,624	\$226,521	\$0	\$0	\$0	\$0	\$0	\$1,378,145	1	06/01/2020	03/31/2022
B159 Microtransit: 20 Zero Emission Vehicles & Chargers	\$0	\$0	\$2,500,000	\$3,019,200	\$0	\$0	\$0	\$5,519,200	2	07/01/2022	06/30/2024
P012 Cutaway Vehicle Ride Improvements	\$0	\$120,000	\$440,000	\$365,000	\$0	\$0	\$0	\$925,000	2	01/01/2022	12/31/2023
P014 SmaRT Ride Vehicle Replacement	\$0	\$0	\$730,000	\$795,000	\$0	\$0	\$0	\$1,525,000	2	12/01/2022	12/31/2023
C2213 69 Replacement CNG Buses (FY22-FY26)	\$0	\$10,140,000	\$0	\$7,453,000	\$3,913,000	\$8,849,000	\$0	\$30,355,000	3	07/01/2022	06/30/2026
C2258 209 Replace. Demand Response Vehicles (FY26 - FY31)	\$0	\$0	\$0	\$0	\$0	\$0	\$37,475,000	\$37,475,000	4	07/01/2025	06/30/2031
Demand Response Capital Project CIP Total:	\$1,306,551	\$10,523,594	\$3,670,000	\$11,632,200	\$3,913,000	\$8,849,000	\$37,475,000	\$77,369,345		Quanti	ty: 7
		Para	transit Ca	pital Proj	ects						
P013 SacRT Go Paratransit Vehicle Replacement	\$0	\$2,600,000	\$0	\$0	\$0	\$0	\$0	\$2,600,000	1	07/01/2021	06/30/2022
P015 SmaRT Ride Expansion Vehicle (1)	\$0	\$0	\$1,500	\$169,500	\$0	\$0	\$0	\$171,000	2	07/01/2022	12/31/2024
C2222 ADA Paratransit Eligibility Software	\$0	\$0	\$215,000	\$0	\$0	\$0	\$0	\$215,000	3	07/01/2022	06/30/2023
C2232 Small Diamond Fare Boxes for SacRT Go Fleet	\$0	\$0	\$100,000	\$100,000	\$0	\$0	\$0	\$200,000	3	01/01/2023	12/31/2023
C2249 Paratransit Long Trip Program (Fixed Route Equivalent)	\$0	\$0	\$35,000	\$0	\$0	\$0	\$0	\$35,000	3	07/01/2022	06/30/2023
C2259 SacRT Go Paratransit Vehicle Expansion (TBD from Planning	\$0	\$0	\$1,200,000	\$1,400,000	\$1,400,000	\$1,400,000	\$20,600,000	\$26,000,000	3	07/01/2023	06/30/2035
Paratransit Capital Project CIP Total:	\$0	\$2,600,000	\$1,551,500	\$1,669,500	\$1,400,000	\$1,400,000	\$20,600,000	\$29,221,000		Quanti	ity: 6



	Cost Plan							Funding		Sche	edule
Project	Prior Costs	FY 2022	FY 2023	FY 2024	FY 2025	FY 2026	Post FY26	Total	Tier	Start	Finish
		Ot	ther Capit	tal Project	S						
B141 Non-Revenue Vehicle Replacement	\$4,417,311	\$309,031	\$0	\$0	\$0	\$0	\$0	\$4,726,342	1	06/01/2013	06/30/2022
F020 HVAC Replacements - Admin & Maint Buildings	\$22,792	\$62,240	\$0	\$0	\$0		\$0	\$85,032	1	07/01/2019	09/30/2021
M009 Radio Communications System Upgrade	\$2,127,136	\$36,771	\$0	\$0	\$0		\$0	\$2,163,908	1		03/31/2022
M017 Network Integration Planning Project	\$238,329	\$11,671	\$0	\$0	\$0	\$0	\$0	\$250,000	1	07/01/2020	06/30/2022
N001 Police Vehicle Replacement	\$0	\$200,000	\$740,000	\$0	\$0		\$0	\$940,000	1		
T062 Data Center UPS Runtime Increase	\$45,072	\$6,483	\$0	\$0	\$0	·	\$0	\$51,555	1		06/30/2022
F021 Facilities Maintenance & Improvements	\$313,541	\$80,343	\$0	\$0	\$0		\$0	\$393,884	2		06/30/2022
F028 Administrative Equipment Optimization	\$0	\$350,000	\$350,000	\$0	\$0		\$1,000,000	\$2,000,000	2		12/31/2032
F031 R Street Operations & Security Control Center	\$86,515	\$304,187	\$359,298	\$0	\$0		\$0	\$750,000	2		06/30/2022
F033 Cutaway and Non-Revenue Fuel Stations	\$0	\$200,000	\$313,038	\$0	\$0	·	\$0	\$513,038	2	01/01/2022	12/31/2022
F034 1225 R Street Electrical & Mechanical Upgrade	\$0	\$570,000	\$0	\$0	\$0	·	\$0	\$570,000	2		
M008 Transit Action (Long-Range) Plan Update	\$0	\$0	\$100,000	\$150,000	\$100,000	\$0	\$0	\$350,000	2	11/01/2022	03/01/2025
M021 Blue Line to Elk Grove/High-Frequency Bus Service Plan	\$0	\$0	\$200,000	\$0	\$0		\$0	\$200,000	2		06/30/2023
T059 Farebox-FVM-Zip Pass Integration	\$200	\$0	\$0	\$649,800	\$0	\$0	\$0	\$650,000	2	09/24/2019	06/30/2024
T067 Connect Card Version 2.0	\$0	\$0	\$110,000	\$3,750,000	\$3,640,000	\$0	\$0	\$7,500,000	2		06/30/2024
T069 Safety and Light Rail Portable Radio Replacement	\$0	\$401,238	\$0	\$0	\$0	·	\$0	\$401,238	2	09/01/2021	06/30/2022
C2215 Transit Oriented Development Professional Services	\$0	\$0	\$150,000	\$0	\$0	\$0	\$0	\$150,000	3	07/01/2022	06/30/2023
C2218 LED Lighting Retrofit	\$0	\$500,000	\$500,000	\$500,000	\$500,000	\$0	\$0	\$2,000,000	3	07/01/2022	06/30/2026
C2219 Paving Restoration Program	\$0	\$0	\$500,000	\$500,000	\$500,000	\$500,000	\$1,000,000	\$3,000,000	3		06/30/2028
C2229 GenFare Back System Upgrade to Cloud	\$0	\$0	\$200,000	\$800,000	\$0	·	\$0	\$1,000,000	3		06/30/2024
C2231 Revenue Vault Replacement	\$0	\$150,000	\$0	\$0	\$0	·	\$0	\$150,000	3	07/01/2022	06/30/2023
C2233 Non Revenue Vehicle Replacement (FY 2023 - FY 2026)	\$0	\$0	\$60,000	\$0	\$0		\$0	\$60,000	3	07/01/2023	12/31/2023
C2236 Admin Campus Phase 1	\$0	\$250,000	\$750,000	\$0	\$0	\$0	\$0	\$1,000,000	3	02/01/2022	11/30/2022
C2237 Renovate Finance Building for Operations	\$0	\$0	\$0	\$0	\$0	\$0	\$0	\$0	3	07/01/2022	06/20/2023
C2246 Network Infrastructure Technology Refresh	\$0	\$600,000	\$600,000	\$600,000	\$600,000	\$600,000	\$0	\$3,000,000	3	07/01/2022	06/30/2027
C2247 Communication Cabinet Ruggedization	\$0	\$0	\$0	\$0	\$0	\$0	\$0	\$0	3		
C2248 CCTV Technology Refresh	\$0	\$0	\$0	\$0	\$0	·	\$0	\$0	3		
C2250 Storage Technology Refresh	\$0	\$0	\$300,000	\$300,000	\$300,000	\$300,000	\$300,000	\$1,500,000	3	07/01/2022	
C2251 Server Technology Refresh	\$0	\$0	\$300,000	\$300,000	\$300,000	\$300,000	\$300,000	\$1,500,000	3	07/01/2022	06/30/2027
Other Capital Project CIP Total:	\$7,250,897	\$4,031,964	\$5,532,336	\$7,549,800	\$5,940,000	\$2,000,000	\$2,600,000	\$34,904,997		Quanti	ty: 29
SacRT FY 2022 - FY 26 CIP Total:	\$411,948,488	\$172,120,518	\$381,933,695	\$441,511,257	\$389,952,476	\$239,768,444	\$4,103,026,313	\$6,140,261,190		Quanti	ty: 144



STAFF REPORT

DATE: February 14, 2022

TO: Sacramento Regional Transit Board of Directors

FROM: Henry Li, General Manager/CEO

SUBJ: GENERAL MANAGERS REPORT

RECOMMENDATION

No Recommendation - For Information Only.

Major Project Updates

Oral Presentation

San Joaquin JPA Meeting Summary – January 28, 2022 (Hume)

Written Report

SacRT Meeting Calendar

Regional Transit Board Meeting

February 28, 2022 SacRT Auditorium / Webconference 5:30 P.M

Quarterly Retirement Board Meeting

March 9, 2022 SacRT Auditorium / Webconference 9:00 A.M

Mobility Advisory Council Meeting

March 3, 2022 SacRT Auditorium / Webconference 2:30 P.M



STAFF REPORT

DATE: February 14, 2022

TO: Sacramento Regional Transit Board of Directors

FROM: James Drake, Principal Planner

SUBJ: SAN JOAQUIN JOINT POWERS AUTHORITY MEETING

SUMMARY OF JANUARY 28, 2022

RECOMMENDATION

No Recommendation - For Information Only.

Chair Pat Hume was present for the regular meeting of the San Joaquin Joint Powers Authority on January 28, 2022.

Meeting Notes

Item 1 - Roll Call, Pledge of Allegiance

Item 2 – Public Comments

No comments.

Item 3 - Consent Calendar

Item passed, with Item 3.6 pulled for discussion.

Item 3.6 – Washington Update

Discussion on funding opportunities through Dept. of Energy.

Item 4 – Greyhound Contract

The board approved an MOU with Greyhound to perform a study to integrate bus service in the North Coast corridor. Public comment and discussion focused on whether or not all trip pairs on the North Coast will continue to be served. The study will take about one year.

Item 5 – TIRCP Grant Application

The board authorized the SJJPA staff to join with the SJRRC to submit an application for TIRCP funds on 3/3/22. Project scope includes extension of a 9th round trip from Stockton to Fresno, including capital improvements, plus reconfiguration of the Sacramento service to run to Natomas.

Item 6 – Trespasser Deterrence

The board approved an agreement with BNSF, who is the owner of 277 miles of track used by San Joaquins and is responsible for deterring trespassers, to construct new fencing and other measures to deter trespassers.

Item 7 – Annual Business Plan

A draft business plan will be released in February, per CalSTA requirements. The business plan will discuss next steps for the full return of San Joaquins service, including reintroduction of the 7th round trip for the Sacramento region.

Item 8 – Caltrans Venture Cars

Caltrans has begun acceptance testing for the first 6-car set of Venture cards. Window curtains have been replaced by retractable sun shades for the enlarged windows. Bike racks are on every car and convert to luggage racks. Luggage racks are also included along the length of the cars.

Item 9 – Turlock Transit

Before 2018, Turlock's Amtrak station had a small heleter and fewer than 15 parking spaces. In 2019, the lot was expanded to 50 spaces. In 2021, a bus loop was added. On January 3, 2022, a new bus shuttle was launched to the station, which is located east of town. The shuttle picks up at the station with each train arrival and drops off at the station by one-hour advance reservation.

Item 10 – Winter Wonderland Promotion

Update on annual promotional event in Downtown Hanford.

Item 11 – Station LOVE Program Update

Informational update on Bakersfield station, which by virtue of being the transfer point from Los Angeles, has highest share of San Joaquin riders, with 20% of passengers using station. SB 742 has increased the number of destinations reachable from Bakersfield by bus connections.

Item 12 – Executive Director's Update

No updates.

Item 13 – Board Member Comments

Board members discussed expected growth areas. The seventh round trip is expected to be reinstated in late summer or early fall, depending on acceptance of the new Venture cars.